

MANUAL OF STANDARDS - METEOROLOGICAL SERVICE FOR INTERNATIONAL AIR NAVIGATION VOLUME II (ANNEX-3-BASED REGULATIONS)

Version 4.3: 01 August 2018

Published by Civil Aviation Authority of Singapore

TABLE OF CONTENT

	FOREWORD	VIII
	CHAPTER 1 :DEFINITIONS	1
1.1	Definitions	1
1.2	TERMS USED WITH A LIMITED MEANING	8
	CHAPTER 2 :GENERAL PROVISIONS	9
2.1	OBJECTIVE, DETERMINATION AND PROVISION OF METEOROLOGICAL SERVICE	9
2.2	Supply, use, quality management and interpretation of meteorological information	
2.3	NOTIFICATIONS REQUIRED FROM OPERATORS	
	CHAPTER 3 :GLOBAL SYSTEMS, SUPPORTING CENTRES AND METEOROLOGICAL OFFICES	
3.1	OBJECTIVE OF THE WORLD AREA FORECAST SYSTEM	12
3.2	WORLD AREA FORECAST CENTRES	12
3.3	AERODROME METEOROLOGICAL OFFICES	12
3.4	METEOROLOGICAL WATCH OFFICE	
3.5	VOLCANIC ASH ADVISORY CENTRES (VAAC)	
3.6	STATE VOLCANO OBSERVATORIES	
3.7	Tropical cyclone advisory centre (TCAC)	
	CHAPTER 4 :METEOROLOGICAL OBSERVATIONS AND REPORTS	15
4.1	AERONAUTICAL METEOROLOGICAL STATIONS AND OBSERVATIONS	
4.2	AGREEMENT BETWEEN AIR TRAFFIC SERVICES AUTHORITIES AND METEOROLOGICAL AUTHORITIES	
4.3	ROUTINE OBSERVATIONS AND REPORTS	
4.4	SPECIAL OBSERVATIONS AND REPORTS	
4.5	CONTENTS OF REPORTS	
4.6	OBSERVING AND REPORTING METEOROLOGICAL ELEMENTS	
4.7	REPORTING METEOROLOGICAL INFORMATION FROM AUTOMATIC OBSERVING SYSTEMS OBSERVATIONS AND REPORTS OF VOLCANIC ACTIVITY	
4.8		
	CHAPTER 5 :AIRCRAFT OBSERVATIONS AND REPORTS	
5.1	OBLIGATION OF SERVICE PROVIDER	
5.2	(RESERVED)	
5.3	(RESERVED)	
5.4 5.5	(RESERVED)	
5.6	(RESERVED)	
5.7	REPORTING OF AIRCRAFT OBSERVATIONS DURING FLIGHT	
5.8	RELAY OF AIR-REPORTS BY ATS UNITS	
5.9	RECORDING AND POST-FLIGHT REPORTING OF AIRCRAFT OBSERVATIONS OF VOLCANIC ACTIVITY	
	CHAPTER 6 :FORECASTS	
6.1	USE OF FORECASTS	23
6.2	AERODROME FORECASTS	23
6.3	LANDING FORECASTS	24
6.4	FORECASTS FOR TAKE-OFF	24
6.5	AREA FORECASTS FOR LOW-LEVEL FLIGHTS	24
	CHAPTER 7 :SIGMET AND AIRMET INFORMATION, AERODROME WARNINGS AND WIND SH WARNINGS AND ALERTS	
7.1		
7.1 7.2	SIGMET INFORMATION	
7.2 7.3	AFRIGIT INFORMATION AERODROME WARNINGS	
7.3 7.4	WIND SHEAR WARNINGS AND ALERTS	

	CHAPTER 8 :AERONAUTICAL CLIMATOLOGICAL INFORMATION	27
8.1	GENERAL PROVISIONS	27
8.2	AERODROME CLIMATOLOGICAL TABLES	27
8.3	AERODROME CLIMATOLOGICAL SUMMARIES	28
8.4	COPIES OF METEOROLOGICAL OBSERVATIONAL DATA	28
	CHAPTER 9 :SERVICE FOR OPERATORS AND FLIGHT CREW MEMBERS	29
9.1	GENERAL PROVISIONS	29
9.2	Briefing, Consultation and display	31
9.3	FLIGHT DOCUMENTATION	32
9.4	AUTOMATED PRE-FLIGHT INFORMATION SYSTEMS FOR BRIEFING, CONSULTATION, FLIGHT PLANNING AND F	LIGHT
	DOCUMENTATION	32
9.5	INFORMATION FOR AIRCRAFT IN FLIGHT	33
	CHAPTER 10 :INFORMATION FOR AIR TRAFFIC SERVICES, SEARCH AND RESCUE SERVIC AERONAUTICAL INFORMATION SERVICES	
10.1	INFORMATION FOR AIR TRAFFIC SERVICES UNITS	
10.2	INFORMATION FOR SEARCH AND RESCUE SERVICES UNITS	
10.3	INFORMATION FOR AERONAUTICAL INFORMATION SERVICES UNITS	34
	CHAPTER 11 :REQUIREMENTS FOR AND USE OF COMMUNICATIONS	35
11.1	REQUIREMENTS FOR COMMUNICATIONS	35
11.2	USE OF AERONAUTICAL FIXED SERVICE COMMUNICATIONS AND THE PUBLIC INTERNET —METEOROLOGICAL	BULLETINS. 36
11.3	USE OF AERONAUTICAL FIXED SERVICE COMMUNICATIONS —WORLD AREA FORECAST SYSTEM PRODUCTS	36
11.4	USE OF AERONAUTICAL MOBILE SERVICE COMMUNICATIONS	36
11.5	USE OF AERONAUTICAL DATA LINK SERVICE —CONTENTS OF D-VOLMET	36
11.6	Use of Aeronautical Broadcasting Service —Contents of VOLMET Broadcasts	37
	APPENDIX:1FLIGHT DOCUMENTATION – MODEL CHARTS AND FORMS	APP1-1
	UPPER WIND AND TEMPERATURE CHART FOR STANDARD ISOBARIC SURFACE(APP1-3
	UPPER WIND AND TEMPERATURE CHART FOR STANDARD ISOBARIC SURFACE	APP1-3
	SIGNIFICANT WEATHER CHART (HIGH LEVEL)	
	SIGNIFICANT WEATHER CHART (LOW LEVEL)	
	SIGNIFICANT WEATHER CHART (LOW LEVEL)	APP1-9
	APPENDIX:2 TECHNICAL SPECIFICATIONS RELATED TO WORLD AREA FORECAST SYSTEM	
	METEOROLOGICAL OFFICES	APP2-1
	WORLD AREA FORECAST SYSTEM	
	AERODROME METEOROLOGICAL OFFICES	
	VOLCANIC ASH ADVISORY CENTRES (VAAC)	
	STATE VOLCANO OBSERVATORIES	
	TROPICAL CYCLONE ADVISORY CENTRES (TCAC)	
	TABLE A2-1. TEMPLATE FOR ADVISORY MESSAGE FOR VOLCANIC ASH EXAMPLE A2-1ADVISORY MESSAGE FOR VOLCANIC ASH	_
	APPENDIX:3 TECHNICAL SPECIFICATIONS RELATED TO METEOROLOGICAL OBSERVATION REPORTS	
	GENERAL PROVISIONS RELATED TO METEOROLOGICAL OBSERVATIONS	ΔPP3-1
	GENERAL CRITERIA RELATED TO METEOROLOGICAL REPORTS	
	DISSEMINATION OF METEOROLOGICAL REPORTS	
	OBSERVING AND REPORTING OF METEOROLOGICAL ELEMENTS	
	TABLE A3-1: TEMPLATE FOR THE LOCAL ROUTINE (MET REPORT) AND LOCAL SPECIAL (SPECIAL) REPO	
	TABLE A3-2: TEMPLATE FOR METAR AND SPECI	
	TABLE A3-4: RANGES AND RESOLUTIONS FOR THE NUMERICAL ELEMENTS INCLUDED IN LOCAL REPORTS	APP3-29
	TABLE A3-5: RANGES AND RESOLUTIONS FOR THE NUMERICAL ELEMENTS INCLUDED IN METAR AND SPE	CIAPP3-30
	EXAMPLE A3-1: ROUTINE REPORT	APP3-31

EXAMPLE A3-2: SPECIAL REPORT	
EXAMPLE A3-3: VOLCANIC ACTIVITY REPORT	APP3-32
APPENDIX:4 TECHNICAL SPECIFICATIONS RELATED TO AIRCRAFT OBSERVATIONS AND REPO	_
CONTENTS OF AIR-REPORTS	
CRITERIA FOR REPORTING	
EXCHANGE OF AIR-REPORTS	
SPECIFIC PROVISIONS RELATED TO REPORTING WIND SHEAR AND VOLCANIC ASH	
TABLE A4-1: TEMPLATE FOR THE SPECIAL AIR-REPORT (DOWNLINK)	
TABLE A4-2: TIME OF OCCURRENCE OF THE PEAK VALUE TO BE REPORTED	
APPENDIX:5 TECHNICAL SPECIFICATIONS RELATED TO FORECASTS	
CRITERIA RELATED TO TAF	
CRITERIA RELATED TO TREND FORECASTS	
CRITERIA RELATED TO FORECASTS FOR TAKE-OFF	
CRITERIA RELATED TO AREA FORECASTS FOR LOW-LEVEL FLIGHTS	APP5-9
TABLE A5-1: TEMPLATE FOR TAF	.APP5-11
TABLE A5-2. USE OF CHANGE AND TIME INDICATORS IN TAF	
Table A5-4. Ranges and resolutions for the numerical elements included in TAF $$.APP5-14
EXAMPLE A5-1: TAF	.APP5-15
EXAMPLE A5-2: CANCELLATION OF TAF	
EXAMPLE A5-3: GAMET AREA FORECAST	.APP5-15
APPENDIX:6 TECHNICAL SPECIFICATIONS RELATED TO SIGMET AND AIRMET INFORMATION	
AERODROME WARNINGS AND WIND SHEAR WARNINGS AND ALERTS	•
SPECIFICATIONS RELATED TO SIGMET INFORMATION	ADDC 1
SPECIFICATIONS RELATED TO SIGNET INFORMATION	
SPECIFICATIONS RELATED TO ARRIVET IN ORIGINATION SPECIFICATIONS RELATED TO SPECIAL AIR-REPORTS	
DETAILED CRITERIA RELATED TO SIGMET AND SPECIAL AIR-REPORTS (UPLINK)	
SPECIFICATIONS RELATED TO AERODROME WARNINGS	
SPECIFICATIONS RELATED TO ALRODROME WARNINGS	
TABLE A6-1. TEMPLATE FOR SIGMET AND SPECIAL AIR-REPORTS (UPLINK)	
TABLE A6-2. TEMPLATE FOR AERODROME WARNINGS	
TABLE A6-3. TEMPLATE FOR MIND SHEAR WARNINGS.	
TABLE A6-4. RANGES AND RESOLUTIONS FOR THE NUMERICAL ELEMENTS INCLUDED IN VOLCANIC ASH AND TR	
CYCLONE ADVISORY MESSAGES, SIGMET MESSAGES AND AERODROME AND WIND SHEAR WARNINGS)	
EXAMPLE A6-1: SIGMET MESSAGE AND THE CORRESPONDING CANCELLATIONS	
EXAMPLE AG-1: SIGMET MESSAGE AND THE CORRESPONDING CANCELLATIONS EXAMPLE AG-2: SIGMET MESSAGE FOR TROPICAL CYCLONE	
EXAMPLE A6-3: SIGMET MESSAGE FOR VOLCANIC ASH	
EXAMPLE A6-4: SIGMET MESSAGE FOR RADIOACTIVE CLOUD.	
EXAMPLE A6-6: AIRMET MESSAGE FOR MODERATE MOUNTAIN WAVE	
	Ai i 0-3
APPENDIX:7 TECHNICAL SPECIFICATIONS RELATED TO AERONAUTICAL CLIMATOLOGICAL INFORMATION	APP7-1
PROCESSING OF AERONAUTICAL CLIMATOLOGICAL INFORMATION	ADD7 1
EXCHANGE OF AERONAUTICAL CLIMATOLOGICAL INFORMATION	
CONTENT OF AERONAUTICAL CLIMATOLOGICAL INFORMATION	
APPENDIX:8 TECHNICAL SPECIFICATIONS RELATED TO SERVICE FOR OPERATORS AND FLIGH	T CREW
MEMBERS	APP8-1
MEANS OF SUPPLY AND FORMAT OF METEOROLOGICAL INFORMATION	∆DDQ_1
SPECIFICATIONS RELATED TO INFORMATION FOR PRE-FLIGHT PLANNING AND IN-FLIGHT RE-	
PLANNING	
SPECIFICATIONS RELATED TO BRIEFING AND CONSULTATION	_
	APP8-2

SPECIFICATIONS RELATED TO AUTOMATED PRE-FLIGHT INFORMATION SYSTEMS FOR BRIEFING CONSULTATION, FLIGHT PLANNING AND FLIGHT DOCUMENTATION	APP8-5
APPENDIX:9 TECHNICAL SPECIFICATIONS RELATED TO INFORMATION FOR AIR TRAFFIC SERVIC SEARCH AND RESCUE SERVICES AND AERONAUTICAL INFORMATION SERVICES	,
INFORMATION TO BE PROVIDED FOR AIR TRAFFIC SERVICES UNITS	APP9-3
APPENDIX:10 TECHNICAL SPECIFICATIONS RELATED TO REQUIREMENTS FOR AND USE OF COMMUNICATIONS	PP10-1
SPECIFIC REQUIREMENTS FOR COMMUNICATIONS	PP10-1 PP10-2 PP10-3
ATTACHMENT A: OPERATIONALLY DESIRABLE ACCURACY OF MEASUREMENT OR OBSERVATION	ATTA-1
ATTACHMENT B: OPERATIONALLY DESIRABLE ACCURACY OF FORECASTS	ATTB-1
ATTACHMENT C: SELECTED CRITERIA APPLICABLE TO AERODROME REPORTS	ATTC-3
ATTACHMENT D: CONVERSION OF INSTRUMENTED READINGS INTO RUNWAY VISUAL RANG	
ATTACHMENT E: REFERENCE DOCUMENTS	ATTE-1

Amendment Records

Version No.	Source	Sections Affected	Amended By	Effective Date
3.0	Annex 3 incorporating Amendment 74 and partial Amendment 75	Annex 3-based portion of the MOS is new, forming the Volume II. The content the previous version has been updated to form Volume I. Volume II is based mainly on Annex 3 (amendment 74) and has incorporated from amendment 75: Elimination of routine voice air-reports related to weather; and The replacement of km/h by m/s for the SI unit to report wind speed	Audrey Eun / Ng Kian Peng	12 Aug 2010
3.1	Amendment 75 to Annex 3	Updated to incorporate changes as in Amendment 75 of Annex 3	Audrey Eun / Ng Kian Peng	18 Nov 2010
4.0	Changes in aeronautical meteorological service oversight from AMSRC to AAR Division and alignment of document with AAR Division's requirements.	Cover page Foreword Chapter 1, page 1- 'Note' Appendix 1 - APP 1-7, 1-8 & 1-14	Ong Chuan Bin	10 August 2012
4.1	Amendment 76 to Annex 3	Updated to incorporate changes as in Amendment 76 of Annex 3. Recommendations in the main chapters have been either changed to requirements or deleted where not applicable.	Lim Lay Eng	21 Mar 2014

4.2	Amendment 77 to Annex 3	Updated to incorporate changes as in Amendment 77 of Annex 3.	Lim Lay Eng	10 Nov 2016
		Recommendations in the appendices have been either changed to requirements or deleted where not applicable		
4.3	Amendment 78 to Annex 3	Updated to incorporate changes as in Amendment 78 of Annex 3.	Lim Lay Eng	1 Aug 2018

Foreword

Pursuant to paragraph 88E of the Air Navigation Order (ANO), this Manual of Standards – Meteorological Service for International Air Navigation (MOS-MET(IAN)) is issued by the Authority specifying the national standards and requirements to be met by the meteorological service provider.

The MOS-MET(IAN) contains the standards, requirements and procedures pertaining to the provision of meteorological services. The standards and requirements in this Manual are based mainly on standards and recommended practices stipulated in Annex 3 (entitled "Meteorological Service for International Air Navigation") to the Chicago Convention on International Civil Aviation (as in force and amended from time to time by the Council of the International Civil Aviation Organisation), and with such modifications as may be determined by the Authority to be applicable in Singapore.

The MOS-MET(IAN) is organised into two volumes. The first volume, MOS-MET(IAN) Volume I contains general regulations and requirements and the second volume (MOS-MET(IAN) Volume II) establishes the standards and recommended practices for the aeronautical meteorological service provider. Volume II also contains regional specifications endorsed through Regional Air Navigation (RAN) agreements and practices that the meteorological and air traffic services authorities have agreed upon.

Readers should forward advice of errors, inconsistencies or suggestions for improvement to this Manual to the addressee stipulated below.

Division Head (Aerodrome and Air Navigation Services Regulation) Civil Aviation Authority of Singapore PO Box 1, Singapore Changi Airport Singapore 918141

Chapter 1: Definitions

Note.— The designation (RR) in these definitions indicates a definition which has been extracted from the Radio Regulations of the International Telecommunication Union (ITU) (see Handbook on Radio Frequency Spectrum Requirements for Civil Aviation including Statement of Approved ICAO Policies (Doc 9718)).

1.1 Definitions

When the following terms are used in this document, they have the following meanings:

Aerodrome: A defined area on land or water (including any buildings, installations and equipment) intended to be used either wholly or in part for the arrival, departure and surface movement of aircraft.

Aerodrome climatological summary: Concise summary of specified meteorological elements at an aerodrome, based on statistical data.

Aerodrome climatological table: Table providing statistical data on the observed occurrence of one or more meteorological elements at an aerodrome.

Aerodrome control tower: A unit established to provide air traffic control service to aerodrome traffic.

Aerodrome elevation: The elevation of the highest point of the landing area.

Aerodrome meteorological office: An office, designated to provide meteorological service for aerodromes serving international air navigation.

Aerodrome reference point: The designated geographical location of an aerodrome.

Aeronautical fixed service (AFS): A telecommunication service between specified fixed points provided primarily for the safety of air navigation and for the regular, efficient and economical operation of air services.

Aeronautical fixed telecommunication network (AFTN): A worldwide system of aeronautical fixed circuits provided, as part of the aeronautical fixed service, for the exchange of messages and/or digital data between aeronautical fixed stations having the same or compatible communications characteristics.

Aeronautical meteorological station: A station designated to make observations and meteorological reports for use in international air navigation.

Aeronautical mobile service (RR \$1.32): A mobile service between aeronautical stations and aircraft stations, or between aircraft stations, in which survival craft stations may participate; emergency position-indicating radio beacon stations may also participate in this service on designated distress and emergency frequencies.

Aeronautical telecommunication station: A station in the aeronautical telecommunication service.

Aircraft: Any machine that can derive support in the atmosphere from the reactions of the air other than the reactions of the air against the earth's surface.

Aircraft observation: The evaluation of one or more meteorological elements made from an aircraft in flight.

AIRMET information: Information issued by a meteorological watch office concerning the occurrence or expected occurrence of specified en-route weather phenomena which may affect the safety of low-level aircraft operations and which was not already included in the forecast issued for low-level flights in the flight information region concerned or sub-area thereof.

Air-report: A report from an aircraft in flight prepared in conformity with requirements for position, and operational and/or meteorological reporting.

Note.— Details of the AIREP form are given in the PANS-ATM (Doc 4444).

Air traffic services unit: A generic term meaning variously, air traffic control unit, flight information centre or air traffic services reporting office.

Alternate aerodrome: An aerodrome to which an aircraft may proceed when it becomes either impossible or inadvisable to proceed to or to land at the aerodrome of intended landing where the necessary services and facilities are available, where aircraft performance requirements can be met and which is operational at the expected time of use. Alternate aerodromes include the following:

Take-off alternate: An alternate aerodrome at which an aircraft would be able to land should this become necessary shortly after takeoff and it is not possible to use the aerodrome of departure.

En-route alternate: An alternate aerodrome at which an aircraft would be able to land in the event that a diversion becomes necessary while en route.

Destination alternate: An alternate aerodrome at which an aircraft would be able to land should it become either impossible or inadvisable to land at the aerodrome of intended landing.

Note.— The aerodrome from which a flight departs may also be an en-route or a destination alternate aerodrome for that flight.

Altitude: The vertical distance of a level, a point or an object considered as a point, measured from mean sea level (MSL).

Approach control unit: A unit established to provide air traffic control service to controlled flights arriving at, or departing from, one or more aerodromes.

Appropriate ATS authority: The relevant authority designated by the State responsible for providing air traffic services in the airspace concerned.

Area control centre: A unit established to provide air traffic control service to controlled flights in control areas under its jurisdiction.

Area navigation (RNAV): A method of navigation which permits aircraft operations on any desired flight path within the coverage of ground- or space-based navigation aids or within the limits of the capability of self-contained aids, or a combination of these.

Note.— Area navigation includes performance-based navigation as well as other operations that do not meet the definition of performance-based navigation.

Automatic dependent surveillance – contract (ADS-C). A means by which the terms of an ADS-C agreement will be exchanged between the ground system and the aircraft, via a data link, specifying under what conditions ADS-C reports would be initiated, and what data would be contained in the reports.

Note – The abbreviated term "ADS contract" is commonly used to refer to ADS event contract, ADS demand contract, ADS periodic contract or an emergency mode.

Briefing: Oral commentary on existing and/or expected meteorological conditions.

Cloud of operational significance: A cloud with the height of cloud base below 1 500 m (5 000ft) or below the highest minimum sector altitude, whichever is greater, or a cumulonimbus cloud or a towering cumulus cloud at any height.

Consultation: Discussion with a meteorologist or another qualified person of existing and/or expected meteorological conditions relating to flight operations; a discussion includes answers to questions.

Control area: A controlled airspace extending upwards from a specified limit above the earth.

Cruising level: A level maintained during a significant portion of a flight.

Elevation: The vertical distance of a point or a level, on or affixed to the surface of the earth, measured from mean sea level.

Extended range operation: Any flight by an aeroplane with two turbine power-units where the flight time at the one power unit inoperative cruise speed (in ISA and still air conditions), from a point on the route to an adequate alternate aerodrome, is greater than the threshold time approved by the State of the Operator.

Flight crew member: A licensed crew member charged with duties essential to the operation of an aircraft during a flight duty period.

Flight documentation: Written or printed documents, including charts or forms, containing meteorological information for a flight.

Flight information centre: A unit established to provide flight information service and alerting service.

Flight information region: An airspace of defined dimensions within which flight information service and alerting service are provided.

Flight level: A surface of constant atmospheric pressure which is related to a specific pressure datum, 1 013.2 hectopascals (hPa), and is separated from other such surfaces by specific pressure intervals.

Note 1.— A pressure type altimeter calibrated in accordance with the Standard Atmosphere:

a) when set to a QNH altimeter setting, will indicate altitude;

- b) when set to a QFE altimeter setting, will indicate height above the QFE reference datum;
- c) when set to a pressure of 1 013.2 hPa, may be used to indicate flight levels.

Note 2.— The terms "height" and "altitude", used in Note 1, indicate altimetric rather than geometric heights and altitudes:

Forecast: A statement of expected meteorological conditions for a specified time or period, and for a specified area or portion of airspace.

GAMET area forecast: An area forecast in abbreviated plain language for low-level flights for a flight information region or sub-area thereof, prepared by the meteorological office designated by the meteorological authority concerned and exchanged with meteorological offices in adjacent flight information regions, as agreed between the meteorological authorities concerned.

Grid point data in digital form: Computer processed meteorological data for a set of regularly spaced points on a chart, for transmission from a meteorological computer to another computer in a code form suitable for automated use.

Note.— In most cases, such data are transmitted on medium- or high-speed telecommunications channels.

Height: The vertical distance of a level, a point or an object considered as a point, measured from a specified datum.

Human Factors principles: Principles which apply to aeronautical design, certification, training, operations and maintenance and which seek safe interface between the human and other system components by proper consideration to human performance.

ICAO meteorological information exchange model (IWXXM). A data model for representing aeronautical meteorological information.

International airways volcano watch (IAVW): International arrangements for monitoring and providing warnings to aircraft of volcanic ash in the atmosphere.

Note.— The IAVW is based on the cooperation of aviation and non-aviation operational units using information derived from observing sources and networks that are provided by States. The watch is coordinated by ICAO with the cooperation of other concerned international organizations.

Level: A generic term relating to the vertical position of an aircraft in flight and meaning variously height, altitude or flight level.

Meteorological authority: The authority providing or arranging for the provision of meteorological service for international air navigation on behalf of a Contracting State.

Meteorological bulletin: A text comprising meteorological information preceded by an appropriate heading.

Meteorological information: Meteorological report, analysis, forecast, and any other statement relating to existing or expected meteorological conditions.

Meteorological report: A statement of observed meteorological conditions related to a specified time and location.

Meteorological satellite: An artificial Earth satellite making meteorological observations and transmitting these observations to Earth.

Meteorological watch office: An office designated to provide information concerning the occurrence or expected occurrence of specified en-route weather and other phenomena in the atmosphere that may affect the safety of aircraft operations within its specified area of responsibility.

Minimum sector altitude: The lowest altitude which may be used which will provide a minimum clearance of 300 m (1 000 ft) above all objects located in an area contained within a sector of a circle of 46 km (25 NM) radius centred on a radio aid to navigation.

Navigation specification: A set of aircraft and flight crew requirements needed to support performance-based navigation operations within a defined airspace. There are two kinds of navigation specifications:

Required navigation performance (RNP) specification. A navigation specification based on area navigation that includes the requirement for performance monitoring and alerting, designated by the prefix RNP, e.g. RNP 4, RNP APCH.

Area navigation (RNAV) specification. A navigation specification based on area navigation that does not include the requirement for performance monitoring and alerting, designated by the prefix RNAV, e.g. RNAV 5, RNAV 1.

Note.— The Performance-based Navigation (PBN) Manual (Doc 9613), Volume II, contains detailed guidance on navigation specifications.

Observation (meteorological): The evaluation of one or more meteorological elements.

Operational control: The exercise of authority over the initiation, continuation, diversion or termination of a flight in the interest of the safety of the aircraft and the regularity and efficiency of the flight.

Operational flight plan: The operator's plan for the safe conduct of the flight based on considerations of aeroplane performance, other operating limitations and relevant expected conditions on the route to be followed and at the aerodromes concerned.

Operational planning: The planning of flight operations by an operator.

Operator: A person, organization or enterprise engaged in or offering to engage in an aircraft operation.

Performance-based navigation (PBN): Area navigation based on performance requirements for aircraft operating along an ATS route, on an instrument approach procedure or in a designated airspace.

Note.—Performance requirements are expressed in navigation specification (RNAV specification, RNP specification) in terms of accuracy, integrity, continuity,

availability and functionality needed for the proposed operation in the context of a particular airspace concept.

Pilot-in-command: The pilot designated by the operator, or in the case of general aviation, the owner, as being in command and charged with the safe conduct of a flight.

Prevailing visibility: The greatest visibility value, observed in accordance with the definition of "visibility", which is reached within at least half the horizon circle or within at least half of the surface of the aerodrome. These areas could comprise contiguous or non-contiguous sectors.

Note.— This value may be assessed by human observation and/or instrumented systems. When instruments are installed, they are used to obtain the best estimate of the prevailing visibility.

Prognostic chart: A forecast of a specified meteorological element(s) for a specified time or period and a specified surface or portion of airspace, depicted graphically on a chart.

Quality assurance: Part of quality management focused on providing confidence that quality requirements will be fulfilled (ISO 9000*)

Quality control: Part of quality management focused on fulfilling quality requirements (ISO 9000*).

Quality management: Coordinated activities to direct and control an organization with regard to quality (ISO 9000*).

Regional air navigation agreement: Agreement approved by the Council of ICAO normally on the advice of a regional air navigation meeting.

Reporting point: A specified geographical location in relation to which the position of an aircraft can be reported.

Rescue coordination centre: A unit responsible for promoting efficient organization of search and rescue services and for coordinating the conduct of search and rescue operations within a search and rescue region.

Runway: A defined rectangular area on a land aerodrome prepared for the landing and take-off of aircraft.

Runway visual range (RVR): The range over which the pilot of an aircraft on the centre line of a runway can see the runway surface markings or the lights delineating the runway or identifying its centre line.

Search and rescue services unit: A generic term meaning, as the case may be, rescue coordination centre, rescue sub-centre or alerting post.

_

^{*} ISO Standard 9000 — Quality Management Systems — Fundamentals and Vocabulary

SIGMET information: Information issued by a meteorological watch office concerning the occurrence or expected occurrence of specified en-route weather and other phenomena in the atmosphere that may affect the safety of aircraft operations.

Space weather centre (SWXC). A centre designated to monitor and provide advisory information on space weather phenomena expected to affect high-frequency radio communications, communications via satellite, GNSS-based navigation and surveillance systems and/or pose a radiation risk to aircraft occupants.

Note. – A space weather centre is designated as global and/or regional.

Standard isobaric surface: An isobaric surface used on a worldwide basis for representing and analysing the conditions in the atmosphere.

State volcano observatory: A volcano observatory, designated by regional air navigation agreement, to monitor active or potentially active volcanoes within a State and to provide information on volcanic activity to its associated area control centre/flight information centre, meteorological watch office and volcanic ash advisory centre.

Threshold: The beginning of that portion of the runway usable for landing.

Touchdown zone: The portion of a runway, beyond the threshold, where it is intended landing aeroplanes first contact the runway.

Tropical cyclone: Generic term for a non-frontal synoptic-scale cyclone originating over tropical or sub-tropical waters with organized convection and definite cyclonic surface wind circulation.

Tropical cyclone advisory centre (TCAC): A meteorological centre designated by regional air navigation agreement to provide advisory information to meteorological watch offices, world area forecast centres and international OPMET databanks regarding the position, forecast direction and speed of movement, central pressure and maximum surface wind of tropical cyclones.

Upper-air chart: A meteorological chart relating to a specified upper-air surface or layer of the atmosphere.

Visibility: Visibility for aeronautical purposes is the greater of:

- a) the greatest distance at which a black object of suitable dimensions, situated near the ground, can be seen and recognized when observed against a bright background;
- b) the greatest distance at which lights in the vicinity of 1 000 candelas can be seen and identified against an unlit background.
 - Note.— The two distances have different values in air of a given extinction coefficient, and the latter b) varies with the background illumination. The former a) is represented by the meteorological optical range (MOR).

Volcanic ash advisory centre (VAAC): A meteorological centre designated by regional air navigation agreement to provide advisory information to meteorological watch offices, area control centres, flight information centres, world area forecast centres and international OPMET databanks regarding the lateral and vertical extent

and forecast movement of volcanic ash in the atmosphere following volcanic eruptions.

VOLMET: Meteorological information for aircraft in flight.

Data link-VOLMET (D-VOLMET): Provision of current aerodrome routine meteorological reports (METAR) and aerodrome special meteorological reports (SPECI), aerodrome forecasts (TAF), SIGMET, special air-reports not covered by a SIGMET and, where available, AIRMET via data link.

VOLMET broadcast: Provision, as appropriate, of current METAR, SPECI, TAF and SIGMET by means of continuous and repetitive voice broadcasts.

World area forecast centre (WAFC): A meteorological centre designated to prepare and issue significant weather forecasts and upper-air forecasts in digital form on a global basis direct to States using the aeronautical fixed service Internet-based services.

World area forecast system (WAFS): A worldwide system by which world area forecast centres provide aeronautical meteorological en-route forecasts in uniform standardized formats.

1.2 Terms used with a limited meaning

- 1.2.1 For the purpose of this Manual, the following terms are used with a limited meaning as indicated below:
 - a) "provide" is used solely in connection with the provision of service;
 - b) "issue" is used solely in connection with cases where the obligation specifically extends to sending out the information to a user;
 - c) "make available" is used solely in connection with cases where the obligation ends with making the information accessible to a user; and
 - d) "supply" is used solely in connection with cases where either b) or c) applies.

Chapter 2: General Provisions

2.1 Objective, determination and provision of meteorological service

- 2.1.1 The objective of meteorological service for international air navigation shall be to contribute towards the safety, regularity and efficiency of international air navigation.
- 2.1.2 This objective shall be achieved by supplying the following users: operators, flight crew members, air traffic services units, search and rescue services units, airport managements and others concerned with the conduct or development of international air navigation, with the meteorological information necessary for the performance of their respective functions.
- 2.1.3 This document prescribes the meteorological services to be provided by the designated MET Service Provider to meet the needs of international air navigation. The meteorological services are made in accordance with the provisions of Annex 3 and in accordance with Asia/Pacific regional air navigation agreements. It includes the meteorological services to be provided for international air navigation over international waters and other areas which lie outside the territory of the Singapore.
- 2.1.4 The national meteorological authority shall arrange for the provision of meteorological services for international air navigation.
- 2.1.5 The MET Service Provider shall comply with the requirements of the World Meteorological Organization (WMO) in respect of qualifications, competencies, education and training of meteorological personnel providing services for international air navigation, as stipulated in the Technical Regulations (WMO Publication No. 49), Volume I General Meteorological Standards and Recommended Practices, Part V Qualifications and competencies of personnel involved in the provision of Meteorological (weather and climate) and hydrological services, Part VI Education and Training of Meteorological Personnel and Appendix A Basic Instruction Packages.

2.2 Supply, use, quality management and interpretation of meteorological information

- 2.2.1 Close liaison shall be maintained between those concerned with the supply and those concerned with the use of meteorological information on matters which affect the provision of meteorological service for international air navigation.
- 2.2.2 The MET Service Provider shall establish and implement a properly organized quality system comprising procedures, processes and resources necessary to provide for the quality management of the meteorological information to be supplied to the users listed in 2.1.2.
- 2.2.3 The quality system established in accordance with 2.2.2 shall be in conformity with the International Organization for Standardization (ISO) 9000 series of quality assurance standards and shall be certified by an approved organization.

- Note. The International Organization for Standardization (ISO) 9000 series of quality assurance standards provide a basic framework for the development of a quality assurance programme. The details of a successful programme are to be formulated by each State and in most cases are unique to the State organization. Guidance on the establishment and implementation of a quality system is given in the Manual on the Quality Management System for the Provision of Meteorological Service to International Air Navigation (Doc 9873).
- 2.2.4 The quality system shall provide the users with assurance that the meteorological information supplied complies with the stated requirements in terms of the geographical and spatial coverage, format and content, time and frequency of issuance and period of validity, as well as the accuracy of measurements, observations and forecasts. When the quality system indicates that meteorological information to be supplied to the users does not comply with the stated requirements, and automatic error correction procedures are not appropriate, such information shall not be supplied to the users unless it is validated with the originator.
 - Note. Requirements concerning the geographical and spatial coverage, format and content, time and frequency of issuance and period of validity of meteorological information to be supplied to aeronautical users are given in Chapters 3, 4, 6, 7, 8, 9 and 10 and Appendices 2, 3, 5, 6, 7, 8 and 9 of this document and the relevant regional air navigation plans. Guidance concerning the accuracy of measurement and observation, and accuracy of forecasts is given in Attachments A and B, respectively, to this document.
- 2.2.5 In regard to the exchange of meteorological information for operational purposes, the quality system shall include verification and validation procedures and resources for monitoring adherence to the prescribed transmission schedules for individual messages and/or bulletins required to be exchanged, and the times of their filing for transmission. The quality system shall be capable of detecting excessive transit times of messages and bulletins received.
 - Note. Requirements concerning the exchange of operational meteorological information are given in Chapter 11 and Appendix 10 of this document.
- 2.2.6 Demonstration of compliance of the quality system applied shall be by audit. If nonconformity of the system is identified, action shall be initiated to determine and correct the cause. All audit observations shall be evidence-based and properly documented.
- 2.2.7 Owing to the variability of meteorological elements in space and time, to limitations of observing techniques and to limitations caused by the definitions of some of the elements, the specific value of any of the elements given in a report shall be understood by the recipient to be the best approximation to the actual conditions at the time of observation.
 - Note.— Guidance on the operationally desirable accuracy of measurement or observation is given in Attachment A.

2.2.8 Owing to the variability of meteorological elements in space and time, to limitations of forecasting techniques and to limitations caused by the definitions of some of the elements, the specific value of any of the elements given in a forecast shall be understood by the recipient to be the most probable value which the element is likely to assume during the period of the forecast. Similarly, when the time of occurrence or change of an element is given in a forecast, this time shall be understood to be the most probable time.

Note.— Guidance on the operationally desirable accuracy of forecasts is given in Attachment B.

2.2.9 The meteorological information supplied to the users listed in 2.1.2 shall be consistent with Human Factors principles and shall be in forms which require a minimum of interpretation by these users, as specified in the following chapters.

Note.— Guidance material on the application of Human Factors principles can be found in the Human Factors Training Manual (Doc 9683).

2.3 Notifications required from operators

- 2.3.1 An operator requiring meteorological service or changes in existing meteorological service shall notify, sufficiently in advance, the MET Service Provider or the aerodrome meteorological office concerned. The minimum amount of advance notice required shall be as agreed between MET Service Provider or aerodrome meteorological office and the operator concerned.
- 2.3.2 The MET Service Provider shall be notified by the operator requiring service when:
 - a) new routes or new types of operations are planned;
 - b) changes of a lasting character are to be made in scheduled operations; and
 - c) other changes, affecting the provision of meteorological service, are planned.

Such information shall contain all details necessary for the planning of appropriate arrangements by the Service Provider.

- 2.3.3 The aerodrome meteorological office, or the meteorological office concerned, shall be notified by the operator or a flight crew member:
 - a) of flight schedules;
 - b) when non-scheduled flights are to be operated; and
 - c) when flights are delayed, advanced or cancelled.
- 2.3.4 (Reserved)

Chapter 3: Global systems, supporting centres and meteorological offices

Note. - Technical specifications and detailed criteria related to this chapter are given in Appendix 2.

3.1 Objective of the World area forecast system

3.1.1 The objective of the world area forecast system shall be to supply meteorological authorities and other users with global aeronautical meteorological en-route forecasts in digital form. This objective shall be achieved through a comprehensive, integrated, worldwide and as far as practicable, uniform system, and in a cost-effective manner, taking full advantage of evolving technologies.

3.2 World area forecast centres

- 3.2.1 ICAO stipulates in Chapter 3 of the Annex 3 the products and services required of the contracting states which have accepted responsibilities for providing a WAFC within the framework of the world area forecast system.
- 3.2.2 Singapore is not a WAFC. However, the MET Service Provider shall have to be familiar with the roles/functions of WAFCs so as to be able to interact with them and use their products/services effectively.

3.3 Aerodrome meteorological offices

- 3.3.1 The MET Service Provider shall establish one or more aerodromes and/or other meteorological offices which shall be adequate for the provision of the meteorological service required to satisfy the needs of international air navigation.
- 3.3.2 An aerodrome meteorological office shall carry out all or some of the following functions as necessary to meet the needs of flight operations at the aerodrome:
 - a) prepare and/or obtain forecasts and other relevant information for flights with which it is concerned; the extent of its responsibilities to prepare forecasts shall be related to the local availability and use of en-route and aerodrome forecast material received from other offices;
 - b) prepare and/or obtain forecasts of local meteorological conditions;
 - c) maintain a continuous survey of meteorological conditions over the aerodromes for which it is designated to prepare forecasts;
 - d) provide briefing, consultation and flight documentation to flight crew members and/or other flight operations personnel;
 - e) supply other meteorological information to aeronautical users;
 - f) display the available meteorological information;
 - g) exchange meteorological information with other aerodrome meteorological offices; and

- h) supply information received on pre-eruption volcanic activity, a volcanic eruption or volcanic ash cloud, to its associated air traffic services unit, aeronautical information service unit and meteorological watch office as agreed between the meteorological, aeronautical information service and ATS authorities concerned.
- 3.3.3 The aerodromes for which landing forecasts are required shall be determined by regional air navigation agreement. As indicated in the ASIA/PAC Facilities and Services Implementation Document (FASID) of Air Navigation Plan, the Central Forecast office (CFO) shall issue trend (-type landing) forecasts based on local routine or local special reports, or METARs or SPECIs originating from Changi Meteorological Station.
- 3.3.4 The CFO shall be the aerodrome meteorological office for both Changi and Seletar Airports. The MET Service Provider shall establish means by which meteorological information can be supplied to Seletar Airport.

3.4 Meteorological watch office

- 3.4.1 The CFO shall be the meteorological watch office for Singapore.
- 3.4.2 The CFO shall:
 - a) maintain continuous watch over meteorological conditions affecting flight operations within its area of responsibility;
 - b) prepare SIGMET and other information relating to its area of responsibility;
 - c) supply SIGMET information and, as required, other meteorological information to associated air traffic services units;
 - d) disseminate SIGMET information;
 - e) (Reserved)
 - f) supply information received on pre-eruption volcanic activity, a volcanic eruption and volcanic ash cloud for which a SIGMET has not already been issued, to its associated ACC/FIC, as agreed between the meteorological and ATS authorities concerned, and to its associated VAAC as determined by regional air navigation agreement; and
 - g) supply information received concerning the release of radioactive materials into the atmosphere in Singapore FIR or adjacent areas, to the ACC and AIS units. The information shall comprise location, date and time of the release, and forecast trajectories of the radioactive materials.
- 3.4.3 The boundaries of the area over which meteorological watch is to be maintained by CFO shall be Singapore FIR.

3.5 Volcanic ash advisory centres (VAAC)

3.5.1 ICAO stipulates in Chapter 3 of Annex 3 the products and services required of the contracting states which have accepted responsibilities for providing a VAAC within the framework of the world area forecast system.

3.5.2 Singapore is not a VAAC. However, the MET Service Provider shall have to be familiar with the roles/functions of VAACs so as to be able to interact with them and use their products/services effectively.

3.6 State volcano observatories

- 3.6.1 ICAO stipulates in Chapter 3 of the Annex 3 the requirements for contracting states which maintain volcano observatories monitoring active volcanoes.
- 3.6.2 Singapore does not maintain any volcano observatories. However, the MET Service Provider shall have to be familiar with the roles/functions of volcano observatories in the region so as to be able to interact with them and use their products/services effectively.

3.7 Tropical cyclone advisory centre (TCAC)

- 3.7.1 ICAO stipulates in Chapter 3 of the Annex 3 the products and services required of the contracting states which have accepted responsibilities for providing a TCAC within the framework of the world area forecast system.
- 3.7.2 Singapore is not a TCAC. However, the MET Service Provider shall have to be familiar with the roles/functions of TCACs so as to be able to interact with them and use their products/services effectively.

Chapter 4: Meteorological Observations and Reports

Note.— Technical specifications and detailed criteria related to this chapter are given in Appendix 3.

4.1 Aeronautical meteorological stations and observations

4.1.1 The MET Service Provider shall establish, at aerodromes in Singapore, such aeronautical meteorological stations as it determines to be necessary. An aeronautical meteorological station may be a separate station or may be combined with a synoptic station.

Note.— Aeronautical meteorological stations may include sensors installed outside the aerodrome, where considered justified, by the MET Service Provider to ensure the compliance of meteorological service for international air navigation with the provisions of this document.

4.1.2 (Reserved)

- 4.1.3 Aeronautical meteorological stations shall make routine observations at fixed intervals. At aerodromes, the routine observations shall be supplemented by special observations whenever specified changes occur in respect of surface wind, visibility, runway visual range, present weather, clouds and/or air temperature.
- 4.1.4 The MET Service Provider shall arrange for its aeronautical meteorological stations to be inspected at sufficiently frequent intervals to ensure that a high standard of observation is maintained, that instruments and all their indicators are functioning correctly, and that the exposure of the instruments has not changed significantly.
 - Note.— Guidance on the inspection of aeronautical meteorological stations including the frequency of inspections is given in the Manual on Automatic Meteorological Observing Systems at Aerodromes (Doc 9837).
- 4.1.5 At aerodromes which can be used for Category II instrument approach and landing operations, automated equipment for measuring or assessing, as appropriate, and for monitoring and remote indicating of surface wind, visibility, runway visual range, height of cloud base, air and dew-point temperatures and atmospheric pressure shall be installed to support approach and landing and take-off operations. These devices shall be integrated automatic systems for acquisition, processing, dissemination and display in real time of the meteorological parameters affecting landing and take-off operations. The design of integrated automatic systems shall observe Human Factors principles and include back-up procedure.

Note 1.— Categories of precision approach and landing operations are defined in Annex 6, Part I.

Note 2.— Guidance material on the application of Human Factors principles can be found in the Human Factors Training Manual (Doc 9683).

- 4.1.6 At aerodromes with runways intended for Category I instrument approach and landing operations, automated equipment for measuring or assessing, as appropriate, and for monitoring and remote indicating of surface wind, visibility, runway visual range, height of cloud base, air and dew-point temperatures and atmospheric pressure shall be installed to support approach and landing and take-off operations. These devices shall be integrated automatic systems for acquisition, processing, dissemination and display in real time of the meteorological parameters affecting landing and take-off operations. The design of integrated automatic systems shall observe Human Factors principles and include back-up procedures.
- 4.1.7 Where an integrated semi-automatic system is used for the dissemination/display of meteorological information, it shall be capable of accepting the manual insertion of data covering those meteorological elements which cannot be observed by automatic means.
- 4.1.8 The observations shall form the basis for the preparation of reports to be disseminated at the aerodrome of origin and of reports to be disseminated beyond the aerodrome of origin.

4.2 Agreement between air traffic services authorities and meteorological authorities

- 4.2.1 The MET Service Provider shall be fully cognizant of the content of agreement between meteorological authority and the appropriate ATS authority, covering amongst other things:
 - a) the provision in air traffic services units of displays related to integrated automatic systems;
 - b) the calibration and maintenance of these displays/instruments;
 - c) the use to be made of these displays/instruments by air traffic services personnel;
 - d) as and where necessary, supplementary visual observations (for example, of meteorological phenomena of operational significance in the climb-out and approach areas) if and when made by air traffic services personnel to update or supplement the information supplied by the meteorological station;
 - e) meteorological information obtained from aircraft taking off or landing (for example, on wind shear); and
 - f) meteorological information obtained from ground weather radar.

 Note.— Guidance on the subject of coordination between ATS and aeronautical meteorological services is contained in the Manual on Coordination between Air Traffic Services, Aeronautical Information Services and Aeronautical Meteorological Services (Doc 9377).
- 4.2.2 The MET Service Provider shall establish relevant procedures in using or providing the data (if any) as listed 4.2.1 d)-f).

4.3 Routine observations and reports

- 4.3.1 At Changi Meteorological Station, routine observations shall be made throughout the 24 hours of each day at intervals of one half-hour. At Seletar Meteorological station routine observations shall be made at intervals of one hour throughout the 24 hours each day, except between midnight and 4 am local-time (1600 to 2000 UTC) during which observations are to be made on request by Seletar Air Traffic Services.
- 4.3.2 Reports of routine observations shall be issued as:
 - a) local routine reports, only for dissemination at the aerodrome of origin (intended for arriving and departing aircraft); and
 - b) METAR for dissemination beyond the aerodrome of origin (mainly intended for flight planning, VOLMET broadcasts and D-VOLMET)

Note.— Meteorological information used in ATIS (voice-ATIS and D-ATIS) is to be extracted from the local routine report, in accordance with ICAO Annex 11, 4.3.6.1 g).

4.3.3 At aerodromes that are not operational throughout 24 hours, METAR shall be issued prior to the aerodrome resuming operations in accordance with regional air navigation agreement.

4.4 Special observations and reports

- 4.4.1 The criteria for special observations established by the meteorological authority in consultation with the ATS authority, operators and other concerned are those specified in Appendix 3. An additional criterion based on lowest visibility for use with SPECI/Local Special shall be complied with to ensure timely alerts for rapidly deteriorating visibility due to local thunderstorms.
- 4.4.2 Reports of special observations shall be issued as:
 - a) local special reports, only for dissemination at the aerodrome of origin (intended for arriving and departing aircraft); and
 - b) SPECI for dissemination beyond the aerodrome of origin (mainly intended for flight planning, VOLMET broadcasts and D-VOLMET).

Note.— Meteorological information used in ATIS (voice-ATIS and D-ATIS) is to be extracted from the local special report, in accordance with Annex 11, 4.3.6.1 g).

4.4.3 At aerodromes that are not operational throughout 24 hours, SPECI shall be issued following the resumption of the issuance of METAR, as necessary.

4.5 Contents of reports

- 4.5.1 Local routine reports, local special reports, METAR and SPECI shall contain the following elements in the order indicated:
 - a) identification of the type of report;
 - b) location indicator;
 - c) time of the observation;

- d) identification of an automated or missing report, when applicable;
- e) surface wind direction and speed;
- f) visibility;
- g) runway visual range, when applicable;
- h) present weather;
- i) cloud amount, cloud type (only for cumulonimbus and towering cumulus clouds) and height of cloud base or, where measured, vertical visibility;
- j) air temperature and dew-point temperature; and
- k) QNH and, when applicable, QFE (QFE included only in local routine and special reports).
 - Note The location indicators referred to under b) and their significations are published in Location Indicators (Doc 7910).
- 4.5.2 In addition to elements listed under 4.5.1 a) to k), local routine reports, local special reports, METAR and SPECI shall contain supplementary information to be placed after element k.
- 4.5.3 Optional elements included under supplementary information shall be included in METAR and SPECI in accordance with regional air navigation agreement.

4.6 Observing and reporting meteorological elements

- 4.6.1 Surface wind
- 4.6.1.1 The mean direction and the mean speed of the surface wind shall be measured, as well as significant variations of the wind direction and speed, and reported in degrees true and metres per second (or knots), respectively.
- 4.6.1.2 When local routine and special reports are used for departing aircraft, the surface wind observations for these reports shall be representative of conditions along the runway; when local routine and special reports are used for arriving aircraft, the surface wind observations for these reports shall be representative of the touchdown zone.
- 4.6.1.3 For METAR and SPECI, the surface wind observations shall be representative of conditions above the whole runway where there is only one runway and the whole runway complex where there is more than one runway.
- 4.6.2 <u>Visibility</u>
- 4.6.2.1 The visibility as defined in Chapter 1 shall be measured or observed, and reported in metres or kilometres.
 - Note.— Guidance on the conversion of instrument readings into visibility is given in Attachment D.
- 4.6.2.2 When local routine and special reports are used for departing aircraft, the visibility observations for these reports shall be representative of conditions along the runway; when local routine and special reports are used for arriving aircraft, the visibility observations for these reports shall be representative of the touchdown zone of the runway.

4.6.2.3 For METAR and SPECI, the visibility observations shall be representative of the aerodrome.

4.6.3 Runway visual range

- Note.— Guidance on the subject of runway visual range is contained in the Manual of Runway Visual Range Observing and Reporting Practices (Doc 9328).
- 4.6.3.1 Runway visual range as defined in Chapter 1 shall be assessed on all runways intended for Category II and III instrument approach and landing operations.
- 4.6.3.2 Runway visual range as defined in Chapter 1 shall be assessed on all runways intended for use during periods of reduced visibility, including precision approach runways intended for Category I instrument approach and landing operations; and
 - Note.—Precision approach runways are defined in Annex 14, Volume I, Chapter 1, under "Instrument runway".
- 4.6.3.3 The runway visual range, assessed in accordance with 4.6.3.1 and 4.6.3.2, shall be reported in metres throughout periods when either the visibility or the runway visual range is less than 1 500 m.
- 4.6.3.4 Runway visual range assessments shall be representative of:
 - a) the touchdown zone of the runway intended for non-precision or Category I instrument approach and landing operations;
 - b) the touchdown zone and the mid-point of the runway intended for Category II instrument approach and landing operations; and
 - c) (Reserved)
- 4.6.3.5 The units providing air traffic service and aeronautical information service for an aerodrome shall be kept informed without delay of changes in the serviceability status of the automated equipment used for assessing runway visual range.

4.6.4 Present weather

- 4.6.4.1 The present weather occurring at the aerodrome shall be observed and reported as necessary. The following present weather phenomena shall be identified, as a minimum: rain, drizzle, snow and freezing precipitation (including intensity thereof), haze, mist, fog, freezing fog and thunderstorms (including thunderstorms in the vicinity).
- 4.6.4.2 For local routine and special reports, the present weather information shall be representative of conditions at the aerodrome.
- 4.6.4.3 For METAR and SPECI, the present weather information shall be representative of conditions at the aerodrome and, for certain specified present weather phenomena, in its vicinity.

4.6.5 Clouds

- 4.6.5.1 Cloud amount, cloud type and height of cloud base shall be observed and reported as necessary to describe the clouds of operational significance. When the sky is obscured, vertical visibility shall be observed and reported, where measured, in lieu of cloud amount, cloud type and height of cloud base. The height of cloud base and vertical visibility shall be reported in metres (or feet).
- 4.6.5.2 Cloud observations for local routine and special reports shall be representative of the runway threshold(s) in use.
- 4.6.5.3 Cloud observations for METAR and SPECI shall be representative of the aerodrome and its vicinity.
- 4.6.6 Air temperature and dew-point temperature
- 4.6.6.1 The air temperature and the dew-point temperature shall be measured and reported in degrees Celsius.
- 4.6.6.2 Observations of air temperature and dew-point temperature for local routine reports, local special reports, METAR and SPECI shall be representative of the whole runway complex.
- 4.6.7 <u>Atmospheric pressure</u>
- 4.6.7.1 The atmospheric pressure shall be measured, and QNH and QFE values shall be computed and reported in hectopascals.
- 4.6.8 Supplementary information
- 4.6.8.1 Observations made at aerodromes shall include the available supplementary information concerning significant meteorological conditions, particularly those in the approach and climb-out areas. Where practicable, the information should identify the location of the meteorological condition.
- 4.7 Reporting meteorological information from automatic observing systems
- 4.7.1 (Reserved)
- 4.8 Observations and reports of volcanic activity
- 4.8.1 (Reserved)

Chapter 5: Aircraft Observations and Reports

Note: -- Technical specifications ad detailed criteria related to this chapter are given in Appendix 4.

5.1 Obligation of Service Provider

- 5.1.1 The MET Service Provider shall be familiar with the arrangement for aircraft routine and special observations so as to be able to use and disseminate these observations effectively.
- 5.2 (Reserved)
- 5.3 (Reserved)
- 5.4 (Reserved)
- 5.5 (Reserved)
- 5.6 (Reserved)
- 5.7 Reporting of aircraft observations during flight
- 5.7.1 (Reserved)
- 5.7.2 (Reserved)
- 5.7.3 (Reserved)
- 5.7.4 On receipt from ATS units the routine reports, Meteorological Watch Office shall disseminate the reports to WAFCs without delay.
- 5.7.5 On receipt from ATS units the special reports, Meteorological Watch Office shall disseminate the reports to the WAFCs, VAACs and other bi-laterally arranged meteorological services without delay.

5.8 Relay of air-reports by ATS units

The relay of air-reports shall be arranged between the meteorological authority and appropriate ATS authority. The MET Service Provider shall be familiar with the arrangement and the associated codes so as to be able to disseminate and use the data effectively.

- 5.9 Recording and post-flight reporting of aircraft observations of volcanic activity
- 5.9.1 Special aircraft observations of pre-eruption volcanic activity, a volcanic eruption or volcanic ash cloud shall be recorded on the special air-report of volcanic activity form. The MET Service Provider shall include with the flight documentation provided to flights operating on routes which, in its opinion could be affected by volcanic ash clouds.

Chapter 6: Forecasts

Note.— Technical specifications and detailed criteria related to this chapter are given in Appendix 5.

6.1 Use of forecasts

6.1.1 The issue of a new forecast by the aerodrome meteorological office, such as a routine aerodrome forecast, shall be understood to cancel automatically any forecast of the same type previously issued for the same place and for the same period of validity or part thereof.

6.2 Aerodrome forecasts

An aerodrome forecast shall be prepared, in accordance with regional air navigation agreement, by the aerodrome meteorological office.

Note.— The aerodromes for which aerodrome forecasts are to be prepared and the period of validity of these forecasts are listed in the relevant facilities and services implementation document (FASID).

- 6.2.2 An aerodrome forecast shall be issued at a specified time not earlier than one hour prior to the beginning of its validity period and consist of a concise statement of the expected meteorological conditions at an aerodrome for a specified period.
- 6.2.3 Aerodrome forecasts and amendments thereto shall be issued as TAF and include the following information in the order indicated:
 - a) identification of the type of forecast;
 - b) location indicator;
 - c) time of issue of forecast:
 - d) identification of a missing forecast, when applicable;
 - e) date and period of validity of forecast;
 - f) identification of a cancelled forecast, when applicable;
 - g) surface wind;
 - h) visibility;
 - i) weather;
 - i) cloud; and
 - k) expected significant changes to one or more of these elements during the period of validity.

Optional elements shall be included in TAF in accordance with regional air navigation agreement.

Note.— The visibility included in TAF refers to the forecast prevailing visibility.

- 6.2.4 Aerodrome meteorological offices preparing TAF shall keep the forecasts under continuous review and, when necessary, shall issue amendments promptly. The length of the forecast messages and the number of changes indicated in the forecast shall be kept to a minimum.
 - Note.— Guidance on methods to keep TAF under continuous review is given in Chapter 3 of the Manual of Aeronautical Meteorological Practice (Doc 8896).
- 6.2.5 TAF that cannot be kept under continuous review shall be cancelled.
- 6.2.6 Routine TAF valid for 12 to 30 hours shall be issued every 6 hours.
- 6.2.7 When issuing TAF, aerodrome meteorological offices shall ensure that not more than one TAF is valid at an aerodrome at any given time.

6.3 Landing forecasts

- 6.3.1 A landing forecast shall be prepared by the aerodrome meteorological office concerned as determined by regional air navigation agreement; such forecasts are intended to meet the requirements of local users and of aircraft within about one hour's flying time from the aerodrome.
- 6.3.2 Landing forecasts shall be prepared in the form of a trend forecast.
- 6.3.3 A trend forecast shall consist of a concise statement of the expected significant changes in the meteorological conditions at that aerodrome to be appended to a local routine report, a local special report, METAR or SPECI. The period of validity of a trend forecast shall be 2 hours from the time of the report which forms part of the landing forecast.

6.4 Forecasts for take-off

- 6.4.1 A forecast for take-off shall be prepared by CFO.
- 6.4.2 A forecast for take-off shall refer to a specified period of time and shall contain information on expected conditions over the runway complex in regard to surface wind direction and speed and any variations thereof, temperature, pressure (QNH), and any other elements as agreed locally.
- A forecast for take-off shall be supplied to operators and flight crew members on request within the 3 hours before the expected time of departure.
- 6.4.4 CFO shall keep the forecasts under continuous review and, when necessary, should issue amendments promptly.

6.5 Area forecasts for low-level flights

6.5.1 (Reserved).

Chapter 7: SIGMET and AIRMET Information, Aerodrome Warnings and Wind Shear Warnings and Alerts

Note.— Technical specifications and detailed criteria related to this chapter are given in Appendix 6.

7.1 **SIGMET** information

- 7.1.1 SIGMET information shall be issued by the meteorological watch office and shall give a concise description in abbreviated plain language concerning the occurrence and/or expected occurrence of specified en-route weather and other phenomena in the atmosphere that may affect the safety of aircraft operations, and of the development of those phenomena in time and space.
- 7.1.2 SIGMET information shall be cancelled when the phenomena are no longer occurring or are no longer expected to occur in the area.
- 7.1.3 The period of validity of a SIGMET message shall be not more than 4 hours. In the special case of SIGMET messages for volcanic ash cloud and tropical cyclones, the period of validity shall be extended up to 6 hours.
- 7.1.4 SIGMET messages concerning volcanic ash cloud and tropical cyclones shall be based on advisory information provided by VAACs and TCACs, respectively, designated by regional air navigation agreement.
- 7.1.5 Close coordination shall be maintained between the meteorological watch office and the associated area control centre/flight information centre to ensure that information on volcanic ash included in SIGMET and NOTAM messages is consistent.
- 7.1.6 SIGMET messages shall be issued not more than 4 hours before the commencement of the period of validity. In the special case of SIGMET messages for volcanic ash cloud and tropical cyclones, these messages shall be issued as soon as practicable but not more than 12 hours before the commencement of the period of validity. SIGMET messages for volcanic ash and tropical cyclones shall be updated at least every 6 hours.

7.2 **AIRMET information**

7.2.1 (In accordance to Air Navigation Plan Volume 1, Basic ANP, Part VI, there is currently no requirements for issuing AIRMET messages in the Asia/Pacific region.)

7.3 Aerodrome warnings

- 7.3.1 Aerodrome warnings shall be issued by the aerodrome meteorological office and shall give concise information of meteorological conditions which could adversely affect aircraft on the ground, including parked aircraft, and the aerodrome facilities and services. Subject to agreement between the ATS and meteorological authority, additional meteorological conditions which could adversely affect aircraft on the approach path or take-off path may be included.
- 7.3.2 Aerodrome warnings shall be cancelled when the conditions are no longer occurring and/or no longer expected to occur at the aerodrome.

7.4 Wind shear warnings and alerts

Note.— Guidance on the subject is contained in the Manual on Low-level Wind Shear (Doc 9817). Wind shear alerts are expected to complement wind shear warnings and together are intended to enhance situational awareness of wind shear.

- 7.4.1 Wind shear warnings shall be prepared by the aerodrome meteorological office for aerodrome where wind shear is considered a factor, in accordance with local arrangements with the appropriate ATS unit and operators concerned. Wind shear warnings shall give concise information on the observed or expected existence of wind shear which could adversely affect aircraft on the approach path or take-off path or during circling approach between runway level and 500 m (1 600 ft) above that level and aircraft on the runway during the landing roll or take-off run. Where local topography has been shown to produce significant wind shears at heights in excess of 500 m (1 600 ft) above runway level, then 500 m (1 600 ft) shall not be considered restrictive.
- 7.4.2 Wind shear warnings for arriving aircraft and/or departing aircraft shall be cancelled when aircraft reports and/or ground-based wind shear detection equipment indicate that wind shear no longer exists.
- 7.4.3 At aerodromes where wind shear is detected by automated, ground-based, wind shear remote-sensing or detection equipment, wind shear alerts generated by these systems shall be issued. Wind shear alerts shall give concise, up-to-date information related to the observed existence of wind shear involving a headwind/tailwind change of 7.5 m/s (15 kt) or more which could adversely affect aircraft on the final approach path or initial take-off path and aircraft on the runway during the landing roll or take-off run.
- 7.4.4 Wind shear alerts shall be updated at least every minute. The wind shear alert shall be cancelled as soon as the headwind/tailwind change falls below 7.5 m/s (15 kt).

Chapter 8: Aeronautical Climatological Information

Note.— Technical specifications and detailed criteria related to this chapter are given in Appendix 7.

8.1 General provisions

Note.— In cases where it is impracticable to meet the requirements for aeronautical climatological information on a national basis, the collection, processing and storage of observational data may be effected through computer facilities available for international use, and the responsibility for the preparation of the required aeronautical climatological information may be delegated as agreed between the meteorological authorities concerned.

8.1.1 Aeronautical climatological information required for the planning of flight operations shall be prepared in the form of aerodrome climatological tables and aerodrome climatological summaries. Such information shall be supplied to aeronautical users as agreed between the MET Service Provider and the users concerned.

Note.— Climatological data required for aerodrome planning purposes are set out in Annex 14, Volume I, 3.1.4 and Attachment A.

- 8.1.2 Aeronautical climatological information shall be based on observations made over a period of at least five years and the period shall be indicated in the information supplied.
- 8.1.3 Climatological data related to sites for new aerodromes and to additional runways at existing aerodromes shall be collected starting as early as possible before the commissioning of those aerodromes or runways.

8.2 Aerodrome climatological tables

- 8.2.1 The MET Service Provider shall make arrangements for collecting and retaining the necessary observational data and have the capability:
 - a) to prepare aerodrome climatological tables for each regular and alternate international aerodrome within its territory; and
 - b) to make available such climatological tables to an aeronautical user within a time period as agreed between the MET Service Provider and the user concerned.

8.3 Aerodrome climatological summaries

8.3.1 Aerodrome climatological summaries shall follow the procedures prescribed by the World Meteorological Organization. Where computer facilities are available to store, process and retrieve the information, the summaries shall be published or otherwise made available to aeronautical users on request. Where such computer facilities are not available, the summaries shall be prepared using the models specified by the World Meteorological Organization and shall be published and kept up to date as necessary.

8.4 Copies of meteorological observational data

8.4.1 The MET Service Provider on request and to the extent practicable, shall make available to any meteorological authority, to operators and to others concerned with the application of meteorology to international air navigation, meteorological observational data required for research, investigation or operational analysis.

Chapter 9: Service for Operators and Flight Crew Members

Note.— Technical specifications and detailed criteria related to this chapter are given in Appendix 8.

9.1 General provisions

- 9.1.1 Meteorological information shall be supplied to operators and flight crew members for:
 - a) pre-flight planning by operators;
 - b) in-flight re-planning by operators using centralized operational control of flight operations;
 - c) use by flight crew members before departure; and
 - d) aircraft in flight.
- 9.1.2 Meteorological information supplied to operators and flight crew members shall cover the flight in respect of time, altitude and geographical extent. Accordingly, the information shall relate to appropriate fixed times, or periods of time, and shall extend to the aerodrome of intended landing, also covering the meteorological conditions expected between the aerodrome of intended landing and alternate aerodromes designated by the operator.
- 9.1.3 Meteorological information supplied to operators and flight crew members shall be up to date and include the following information, as agreed between the meteorological authority and the operators concerned:
 - a) forecasts of
 - 1) upper wind and upper-air temperature;
 - 2) upper-air humidity;
 - 3) geopotential altitude of flight levels;
 - 4) flight level and temperature of tropopause;
 - 5) direction, speed and flight level of maximum wind; and
 - 6) SIGWX phenomena; and
 - 7) Cumulonimbus clouds, icing and turbulence.

Note 1.— Forecasts of upper-air humidity and geopotential altitude of flight levels are used only in automatic flight planning and need not be displayed.

- Note 2. —Forecasts of cumulonimbus cloud, icing and turbulence are intended to be processed and, if necessary, visualised according to the specific thresholds relevant to user operations.
- b) METAR or SPECI (including trend forecasts as issued in accordance with regional air navigation agreement) for the aerodromes of departure and intended landing, and for take-off, en-route and destination alternate aerodromes;
- c) TAF or amended TAF for the aerodromes of departure and intended landing, and for take-off, en-route and destination alternate aerodromes;
- d) forecasts for take-off;
- e) SIGMET information and appropriate special air-reports relevant to the whole route;
- f) volcanic ash and tropical cyclone advisory information relevant to the whole route;
- g) (Reserved)
- h) aerodrome warnings for the local aerodrome;
- i) meteorological satellite images; and
- j) ground-based weather radar information; and
- k) space weather advisory information relevant to the whole route
- 9.1.4 Forecasts listed under 9.1.3 a) shall be generated from the digital forecasts provided by the WAFCs whenever these forecasts cover the intended flight path in respect of time, altitude and geographical extent, unless otherwise agreed between the meteorological authority and the operator concerned.
- 9.1.5 When forecasts are identified as being originated by the WAFCs, no modifications shall be made to their meteorological content.
- 9.1.6 Charts generated from the digital forecasts provided by the WAFCs shall be made available, as required by operators, for fixed areas of coverage as shown in Appendix 8, Figures A8-1, A8-2 and A8-3.
- 9.1.7 When forecasts of upper wind and upper-air temperature listed under 9.1.3 a) 1) are supplied in chart form, they shall be fixed time prognostic charts for flight levels as specified in Appendix 2, 1.2.2 a). When forecasts of SIGWX phenomena listed under 9.1.3 a) 6) are supplied in chart form, they shall be fixed time prognostic charts for an atmospheric layer limited by flight levels as specified in Appendix 2, 1.3.2 and Appendix 5, 4.3.2.
- 9.1.8 The forecasts of upper wind and upper-air temperature and of SIGWX phenomena above flight level 100 requested for pre-flight planning and in-flight re-planning by the operator shall be supplied as soon as they become available, but not later than 3 hours before departure. Other meteorological information requested for pre-flight planning and in-flight re-planning by the operator shall be supplied as soon as is practicable.
- 9.1.9 (Reserved)

9.1.10 Meteorological information shall be supplied to operators and flight crew members through secured internet as far as possible. Collection of meteorological information at the aerodrome meteorological office aerodrome shall remain to be an option if the operators and flight crew members so prefer. The service for pre-flight planning shall be confined to flights originating within the territory of Singapore.

9.2 Briefing, consultation and display

Note.— The requirements for the use of automated pre-flight information systems in providing briefing, consultation and display are given in 9.4.

- 9.2.1 Briefing and/or consultation shall be provided, on request, to flight crew members and/or other flight operations personnel. Its purpose shall be to supply the latest available information on existing and expected meteorological conditions along the route to be flown, at the aerodrome of intended landing, alternate aerodromes and other aerodromes as relevant, either to explain and amplify the information contained in the flight documentation or, as agreed between the meteorological authority and the operator concerned, in lieu of flight documentation.
- 9.2.2 Meteorological information used for briefing, consultation and display shall include any or all of the information listed in 9.1.3.
- 9.2.3 If the aerodrome meteorological office expresses an opinion on the development of the meteorological conditions at an aerodrome which differs appreciably from the aerodrome forecast included in the flight documentation, the attention of flight crew members shall be drawn to the divergence. The portion of the briefing dealing with the divergence shall be recorded at the time of briefing and this record shall be made available to the operator.
- 9.2.4 The required briefing, consultation, display and/or flight documentation shall normally be provided by the aerodrome meteorological office associated with the aerodrome of departure. In exceptional circumstances, such as an undue delay, the aerodrome meteorological office associated with the aerodrome shall provide or, if that is not practicable, arrange for the provision of a new briefing, consultation and/or flight documentation as necessary. At Seletar Airport where there is no meteorological office, briefing and consultation services to meet the requirements of flight crew members shall be provided by the CFO at Changi Airport.
- 9.2.5 Where local circumstances make personal briefing or consultation impracticable, the aerodrome meteorological office shall provide those services by telephone or other suitable telecommunications facilities to flight crew members or other flight operation personnel.

9.3 Flight documentation

Note.— The requirements for the use of automated pre-flight information systems in providing flight documentation are given in 9.4

- 9.3.1 Flight documentation to be made available shall comprise information listed under 9.1.3 a) 1) and 6), b), c), e) and f). However, flight documentation for flights of two hours' duration or less, after a short stop or turnaround, shall be limited to the information operationally needed, as agreed between the meteorological authority and operator concerned, but in all cases the flight documentation shall at least comprise information on 9.1.3 b), c), e), f) and, if appropriate, k).
- 9.3.2 Whenever it becomes apparent that the meteorological information to be included in the flight documentation will differ materially from that made available for pre-flight planning and in-flight re-planning, the operator shall be advised immediately and, if practicable, be supplied with the revised information as agreed between the operator and the aerodrome meteorological office concerned.
- 9.3.3 In cases where a need for amendment arises after the flight documentation has been supplied, and before take-off of the aircraft, the aerodrome meteorological office shall issue the necessary amendment or updated information to the operator or to the local air traffic services unit, for transmission to the aircraft.
- 9.3.4 The MET Service Provider shall retain information supplied to flight crew members, either as printed copies or in computer files, for a period of at least 30 days from the date of issue. This information shall be made available, on request, for inquiries or investigations and, for these purposes, shall be retained until the inquiry or investigation is completed.

9.4 Automated pre-flight information systems for briefing, consultation, flight planning and flight documentation

- 9.4.1 Where the MET Service Provider uses automated pre-flight information systems to supply and display meteorological information to operators and flight crew members for self-briefing, flight planning and flight documentation purposes, the information supplied and displayed shall comply with the relevant provisions in 9.1 to 9.3 inclusive.
- 9.4.2 The MET Service Provider shall establish an agreement with the ATS Provider to provide automated pre-flight information systems as a harmonised, common point of access to meteorological information and aeronautical information services information by operators, flight crew members and other aeronautical personnel concerned.
- 9.4.3 Where automated pre-flight information systems are used to provide for a harmonized, common point of access to meteorological information and aeronautical information services information by operators, flight crew members and other aeronautical personnel concerned, the MET Service Provider shall remain responsible for the quality control and quality management of meteorological information provided by means of such systems in accordance with Chapter 2, 2.2.2.

9.5 Information for aircraft in flight

- 9.5.1 Meteorological information for use by aircraft in flight shall be supplied by the aerodrome meteorological office to its associated air traffic services unit and through D-VOLMET or VOLMET broadcasts as determined by regional air navigation agreement. Meteorological information for planning by the operator for aircraft in flight shall be supplied on request, as agreed between the meteorological authority or authorities and the operator concerned.
- 9.5.2 Meteorological information for use by aircraft in flight shall be supplied to air traffic services units in accordance with the specifications of Chapter 10.
- 9.5.3 Meteorological information shall be supplied through D-VOLMET or VOLMET broadcasts in accordance with the specifications of Chapter 11.

Chapter 10: Information for Air Traffic Services, Search and Rescue Services and Aeronautical Information Services

Note.— Technical specifications and detailed criteria related to this chapter are given in Appendix 9.

10.1 Information for air traffic services units

- 10.1.1 The aerodrome meteorological office associated with the air traffic services units in both Seletar and Changi Airports shall be the Central Forecast Office (CFO). The associated aerodrome meteorological office shall, after coordination with the air traffic services units, supply, or arrange for the supply of, up-to-date meteorological information to the units as necessary for the conduct of their functions.
- 10.1.2 The aerodrome meteorological office shall be associated with an aerodrome control tower or approach control unit for the provision of meteorological information.
- 10.1.3 A meteorological watch office shall be associated with a flight information centre or an area control centre for the provision of meteorological information.
- 10.1.4 (Reserved)
- 10.1.5 Any meteorological information requested by an air traffic services unit in connection with an aircraft emergency shall be supplied as rapidly as possible.

10.2 Information for search and rescue services units

10.2.1 The aerodrome meteorological office shall supply search and rescue services units with the meteorological information they require in a form established by mutual agreement. For that purpose, the aerodrome meteorological office shall maintain liaison with the search and rescue services unit throughout a search and rescue operation.

10.3 Information for aeronautical information services units

10.3.1 The aerodrome meteorological office shall supply up-to-date meteorological information to relevant aeronautical information services units, as necessary, for the conduct of their functions.

Chapter 11: Requirements for and Use of Communications

Note 1.— Technical specifications and detailed criteria related to this chapter are given in Appendix 10.

11.1 Requirements for communications

- 11.1.1 Suitable telecommunications facilities shall be made available to permit aerodrome meteorological offices and, as necessary, aeronautical meteorological stations to supply the required meteorological information to air traffic services units on the aerodromes for which those offices and stations are responsible, and in particular to aerodrome control towers, approach control units and the aeronautical telecommunications stations serving these aerodromes.
- 11.1.2 Suitable telecommunications facilities shall be made available to permit meteorological watch offices to supply the required meteorological information to air traffic services and search and rescue services units in respect of the flight information regions, control areas and search and rescue regions for which those offices are responsible, and in particular to flight information centres, area control centres and rescue coordination centres and the associated aeronautical telecommunications stations.
- 11.1.3 Suitable telecommunications facilities shall be made available to permit world area forecast centres to supply the required world area forecast system products to aerodrome meteorological offices, meteorological authorities and other users.
- 11.1.4 Telecommunications facilities between aerodrome meteorological offices and, as necessary, aeronautical meteorological stations and aerodrome control towers or approach control units shall permit communications by direct speech, the speed with which the communications can be established being such that the required points may normally be contacted within approximately 15 seconds.
- 11.1.5 Telecommunications facilities between aerodrome meteorological offices or meteorological watch offices and flight information centres, area control centres, rescue coordination centres and aeronautical telecommunications stations shall permit:
 - a) communications by direct speech, the speed with which the communications can be established being such that the required points may normally be contacted within approximately 15 seconds; and
 - b) printed communications, when a record is required by the recipients; the message transit time shall not exceed 5 minutes.
 - Note.—In 11.1.4 and 11.1.5, "approximately 15 seconds" refers to telephony communications involving switchboard operation and "5 minutes" refers to printed communications involving retransmission.

11.1.6 (Reserved)

- 11.1.7 The MET Service Provider shall make provision for all users including flight information centres, area control centres, rescue coordination centres and aeronautical telecommunications stations and operators to obtain meteorological information from the aerodrome meteorological office through the Aviation Intranet.
- 11.1.8 The MET Service Provider shall make available suitable telecommunications facilities to permit meteorological offices to exchange operational meteorological information with other meteorological offices.
- 11.1.9 The telecommunications facilities used for the exchange of operational meteorological information shall be the aeronautical fixed service or, for the exchange of non-time critical operational meteorological information, the public Internet, subject to availability, satisfactory operation and bilateral/multilateral and/or regional air navigation agreements.
 - Note 1.— Aeronautical fixed service Internet-based services operated by the World Area Forecast Centres, providing for global coverage are used to support the global exchanges of operational meteorological information.
 - Note 2.— Guidance material on non-time-critical operational meteorological information and relevant aspects of the public Internet is provided in the Guidelines on the Use of the Public Internet for Aeronautical Applications (Doc 9855).

11.2 Use of aeronautical fixed service communications and the public Internet — meteorological bulletins

- 11.2.1 Meteorological bulletins containing operational meteorological information to be transmitted via the aeronautical fixed service or the public Internet shall be originated by the appropriate meteorological office or aeronautical meteorological station.
- 11.2.2 Note.— Meteorological bulletins containing operational meteorological information authorized for transmission via the aeronautical fixed service are listed in Annex 10, Volume II, Chapter 4, together with the relevant priorities and priority indicators.

11.3 Use of aeronautical fixed service communications —world area forecast system products

11.3.1 (Reserved).

11.4 Use of aeronautical mobile service communications

11.4.1 The content and format of meteorological information transmitted to aircraft and by aircraft shall be consistent with the provisions of this Annex.

11.5 Use of aeronautical data link service —contents of D-VOLMET

11.5.1 D-VOLMET shall contain current METAR and SPECI, together with trend forecasts where available, TAF and SIGMET, special air-reports not covered by a SIGMET.

Note.— The requirement to provide METAR and SPECI may be met by the data link-flight information service (D-FIS) application entitled "Data link-aerodrome routine meteorological report (D-METAR) service"; the requirement to provide TAF may be met by the D-FIS application entitled "Data link-aerodrome forecast (D-TAF) service"; and the requirement to provide SIGMET and AIRMET messages may be met by the D-FIS application entitled "Data link-SIGMET (D-SIGMET) service". The details of these data link services are specified in the *Manual of Air Traffic Services Data Link Applications* (Doc 9694).

11.6 Use of aeronautical broadcasting service —contents of VOLMET broadcasts

- 11.6.1 Continuous VOLMET broadcasts, normally on very high frequencies (VHF), shall contain current METAR and SPECI, together with trend forecasts where available.
- 11.6.2 Scheduled VOLMET broadcasts, normally on high frequencies (HF), shall contain current METAR and SPECI, together with trend forecasts where available and, where so determined by regional air navigation agreement, TAF and SIGMET.

APPENDICES

Appendix:1 Flight Documentation – Model Charts and Forms

(See Chapter 9 of MOS-MET(IAN) Volume II.)

MODEL A OPMET information

MODEL IS Upper wind and temperature chart for standard isobaric surface

Example 1. Arrows, feathers and pennants (Mercator projection)

Example 2. Arrows, feathers and pennants (Polar stereographic projection)

MODEL SWH Significant weather chart (high level)

Example. Polar stereographic projection (showing the jet stream and vertical

extent)

MODEL SWM Significant weather chart (medium level)

MODEL SWL Significant weather chart (low level)

Example 1

Example 2

MODEL TCG Tropical cyclone advisory information in graphical format

MODEL VAG Volcanic ash advisory information in graphical format

MODEL STC SIGMET for tropical cyclone in graphical format

MODEL SVA SIGMET for volcanic ash in graphical format

SIGMET for phenomena other than tropical cyclone and volcanic ash in

MODEL SGE graphical format

MODEL SN Sheet of notations used in flight documentation

OPMET INFORMATION

ISSUED BY METEOROLOGICAL OFFICE (DATE, TIME UTC)

MODEL A

INTENSITY

" – " (light); no indicator (moderate); " + " (heavy, or a tornado/waterspout in the case of funnel cloud(s)) are used to indicate the intensity of certain phenomena

DESCRIPTORS

MI - shallow PR – partial BL – blowing TS – thunderstorm

BC-patches DR – low drifting SH – shower(s) FZ - freezing (supercooled)

PRESENT WEATHER ABBREVIATIONS

DZ – drizzle GS – small hail and/or SA – sand HZ – haze RA – rain snow pellets

SN - snow BR – mist PO - dust/sand whirls (dust devils)

SG – snow grains FG - fog SQ – squall

IC – ice crystals (diamond dust) FU – smoke FU – smoke FC – funnel cloud(s) (tornado or waterspout)
VA – volcanic ash SS – sandstorm

PL – ice pellets GR - hail DU – widespread dust DS – duststorm

EXAMPLES

+SHRA - heavy shower of rain TSSN - thunderstorm with moderate snow

SNRA - moderate snow and rain FZDZ – moderate freezing drizzle

+TSSNGR - thunderstorm with heavy snow and hail

SELECTED ICAO LOCATION INDICATORS

CYUL Montreal Pierre Elliot HECA Cairo/Intl OBBI Bahrain Intl Trudeau/Intl HKJK Nairobi/Jomo Kenyatta RJTT Tokyo Intl

EDDF Frankfurt/Main KJFK New York/John F. Kennedy Intl
EGLL London/Heathrow LFPG Paris/Charles de Gaulle SBGL Rio de Janeiro/Galeão Intl YSSY Sydney/Kingsford Smith Intl

GMMC Casablanca/Anfa NZAA Auckland Intl ZBAA Beijing/Capital

METAR CYUL 240700Z 27018G30KT 5000 SN FEW020 BKN045 M02/M07 Q0995=

METAR EDDF 240950Z 05015KT 9999 FEW025 04/M05 Q1018 NOSIG=

METAR LFPG 241000Z 07010KT 5000 SCT010 BKN040 02/M01 Q1014 NOSIG=

SPECI GMMC 220530Z 24006KT 5000 -TSGR BKN016TCU FEW020CB SCT026 08/07 Q1013=

TAF AMD NZAA 240855Z 2409/2506 24010KT 9999 FEW030 BECMG 2411/2413 VRB02KT 2000 HZ FM 242200 24010KT CAVOK=

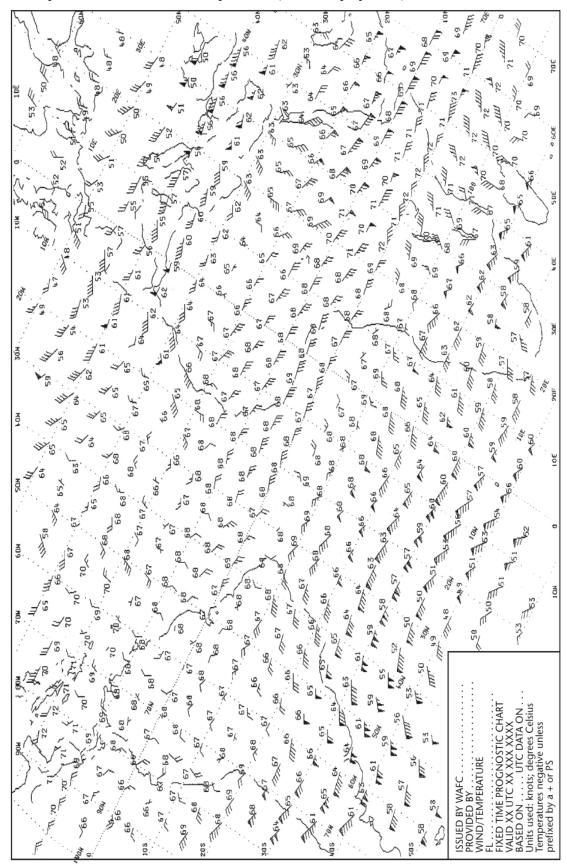
TAF ZBAA 240440Z 2406/2506 13004MPS 6000 NSC BECMG 2415/2416 2000 SN OVC040 TEMPO 2418/24211000 SN BECMG 2500/2501 32004MPS 3500 BR NSC BECMG 2503/2504 32010G20MPS CAVOK=

TAF YSSY 240443Z 2406/2506 05015KT 3000 BR SCT030 BECMG 2414/2416 33008KT FM 2422 04020KT CAVOK=

HECC SIGMET 2 VALID 240900/241200 HECA-

HECC CAIRO FIR SEV TURB OBS N OF N27 FL 390/440 MOV E 25KMH NC.

UPPER WIND AND TEMPERATURE CHART FOR STANDARD ISOBARIC SURFACE(MODEL IS Example 1. Arrows, feathers and pennants (Mercator projection)

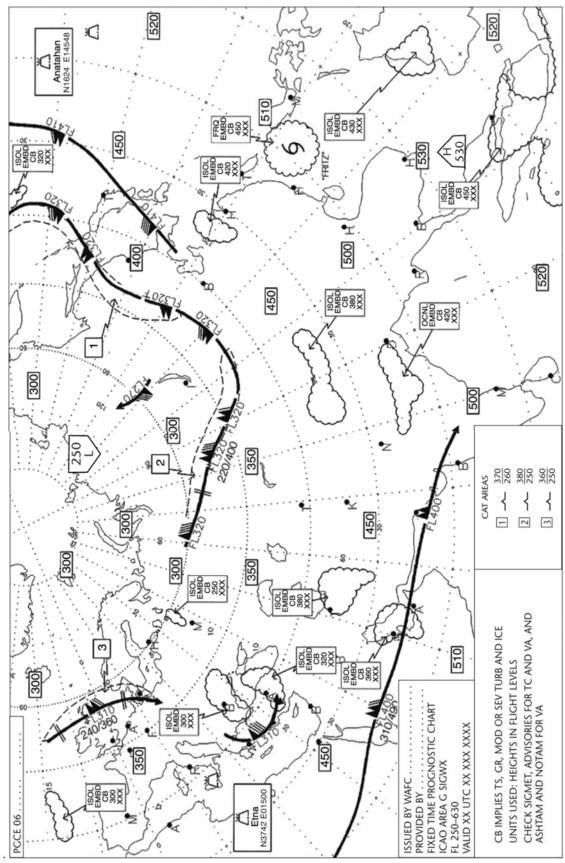


Example 2. Arrows, feathers and pennants (Polar stereographic projection)

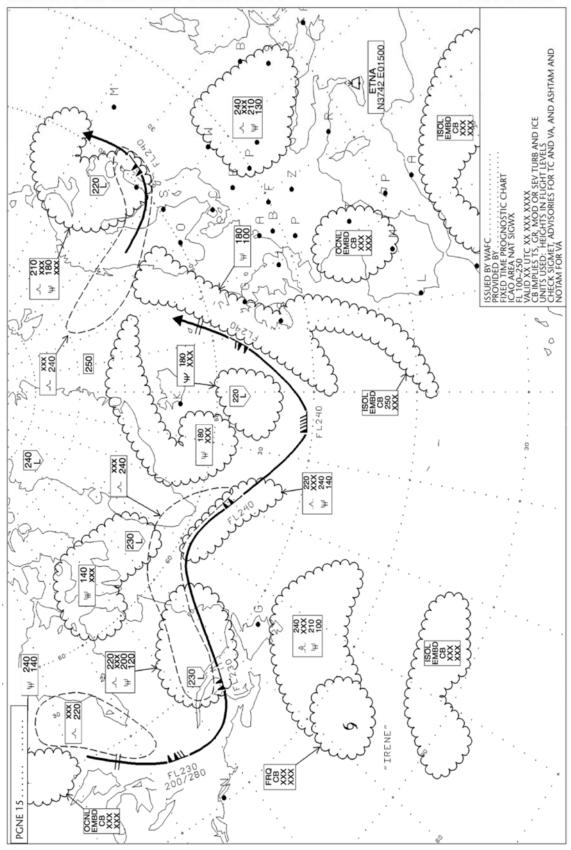
SIGNIFICANT WEATHER CHART (HIGH LEVEL)

MODEL SWH

Example — Polar stereographic projection (showing the jet stream vertical extend)





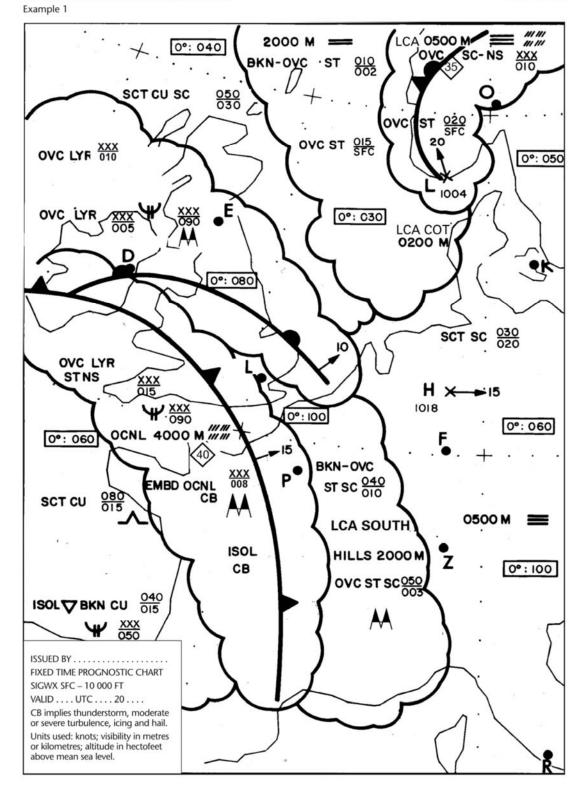


SIGNIFICANT WEATHER CHART (LOW LEVEL)

MODEL SWL

Example 1 SIGNIFICANT WEATHER CHART (LOW LEVEL)

MODEL SWL



SIGNIFICANT WEATHER CHART (LOW LEVEL) MODEL SWL Example 2 $\,$

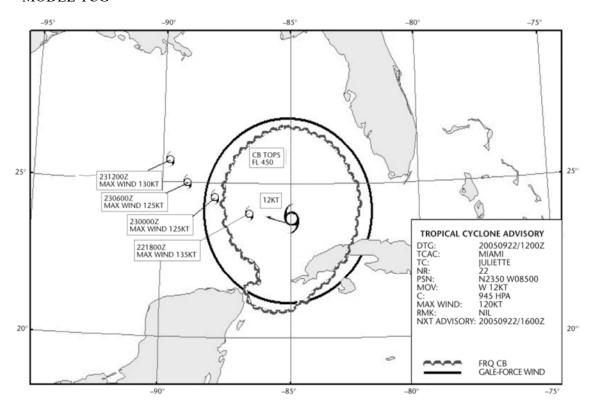
	0°C	8	20		20		00,	90	00	96	,	40	0	30	9	30	1	40	4DS
BASED ON UTC DATA ON	CLOUD, TURBULENCE, ICING	SCT CU 025/380	→ BKN CU 015/XXX → 050/XXX	→ OVC LYR ST NS 015/XXX ¥ 050/XXX	EMBD CB 008/XXX ₩		BKN to OVC ST SC 010/040	OVC ST SC 003/050 ₩	OVC LYR SC NS 01C/XXX	OVC LYR ST NS 005/XXX ₩ 090/XXX ₩	SCT SC 020/033		BKN to OVC ST 002/010	OVC ST SFC/015	→ OVC CU SC NS 010/XXX 🛨 030/XXX	OVC ST SFC/010	SCT CU SC 030/650	→_ BLW 070	remarks: East to ne gales shetland to hebrides - severe mountain waves nw scotland – Fog patches east anglia – wdspr fog over noeth france, belgium and the netherlands
UTC 20 BA	SIGNIFICANT				HEAVY RAIN	THUNDERSTORM		DRIZZLE		RAIN		FOG	MIST	FOG	RAIN	FOG			O TO HEBRIDES - SEVE WDSPR FOG OVER N
5	VIS				4000	1000		2000		4500		0200	2000	0020	4500	0050			ETLANI VGLIA -
VALID	VARIANT	AREA A	ISOL	AREA B	OCNL	ISOL	AREA C	LCA SOUTH COT HILLS	AREA D	LCA NORTH	AREA E	LCA LAND	AREA F	LCA COT HILLS	AREA G	LCA NORTH	AREA J	LCA HILLS NORTH	REMARKS: EAST TO NE GALES SH FOG PATCHES EAST AN
FIXED TIME PROGNOSTIC CHART	200 of 100 of 10	R 20 800	Con		一 八 不 ~ ~ ~ ~ ~ ~ ~ ~ ~ ~ ~ ~ ~ ~ ~ ~ ~ ~	- 10 Miles (18)			" TO				THE TOTAL STATE OF THE PARTY OF	いたくくった。		\ \ \ \ \ \ \ \ \ \ \ \ \ \ \ \ \ \ \	A V V V V V	3. 2 my }	SIGWX SFC – 10 000 FT ISSUED BYUTC Notes: 1. Pressure in the and speeds in knots. 2. Vis in michaded if less than \$ 000 m. \(A \) implies vis 200 m or less. 3. Abitude in hectofeet above NSL XXX = above 10 000 ft. 4. CB implies MOD/SEV icing, turbulence and thunderstorm. 5. Only significant weather and/or weather phenomena causing viability reduction below \$ 000 m included.

SIGNIFICANT WEATHER CHART (LOW LEVEL)

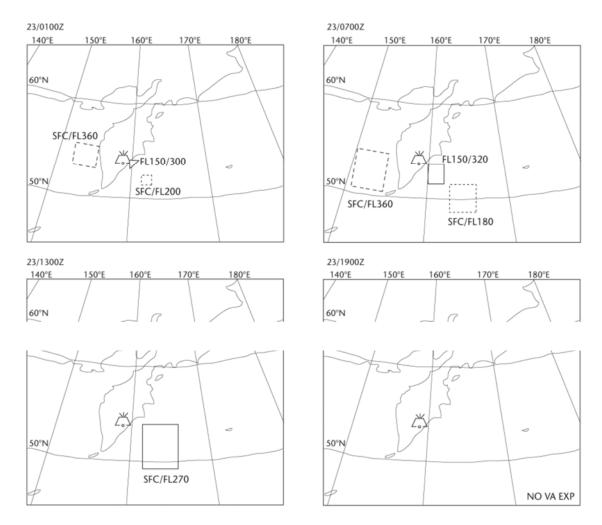
MODEL SWL

Example 2

TROPICAL CYCLONE ADVISORY INFORMATION IN GRAPHICAL FORMAT MODEL TCG



VOLCANIC ASH ADVISORY INFORMATION IN GRAPHICAL FORMAT MODEL VAG



VOLCANIC ASH ADVISORY

DTG: 20080923/0130Z

VAAC: TOKYO

VOLCANO: KARYMSKY 1000-13 AREA: RUSSIAN FEDERATION SUMMIT ELEV: 1536M ADVISORY NR: 2008/4

INFO SOURCE: MTSAT-1R, KVERT KEMSD

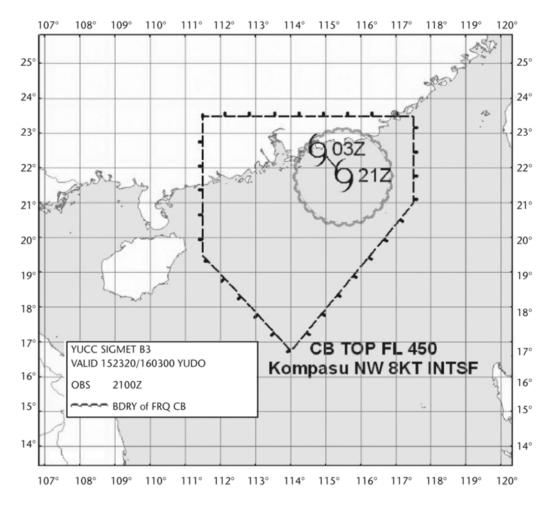
AVIATION COLOUR CODE: RED

ERUPTION DETAILS: ERUPTED AT 20080923/0000Z FL300 REPORTED RMK: LATEST REP FM KVERT (0120Z) INDICATES ERUPTION HAS CEASED

TWO DISPERSING VA CLD ARE EVIDENT ON SATELLITE IMAGERY

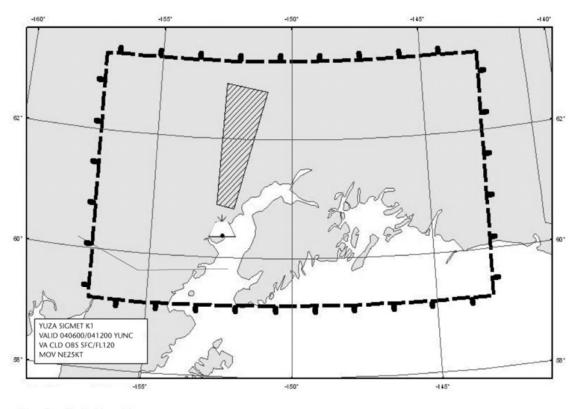
NXT ADVISORY: 20080923/0730Z

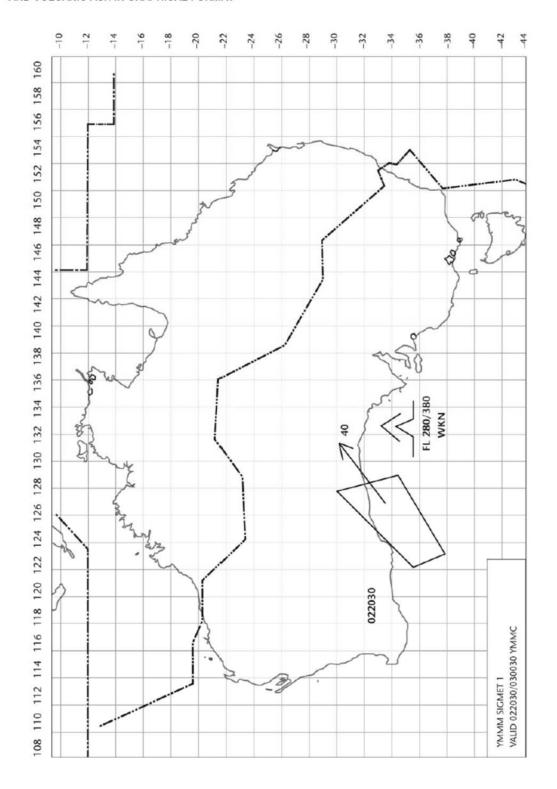
SIGMET FOR TROPICAL CYCLONE IN GRAPHICAL FORMAT MODEL STC



Note: - Fictitious FIR.

SIGMET FOR VOLCANIC ASH IN GRAPHICAL FORMAT MODEL SVA





SHEET OF NOTATIONS USED IN FLIGHT DOCUMENTATION

MODEL SN

1. Symbols for significant weather

6	Tropical cyclone	,	Drizzle	
z Azkr	Severe squall line*	AV AV	Rain	
~	Moderate turbulence		Snow	
×.	Severe turbulence	∇	Shower Δ Hail	
0	Mountain waves	+	Widespread blowing snow	
Ψ	Moderate aircraft icing	S	Severe sand or dust haze	
₩	Severe aircraft icing	5	Widespread sandstorm or duststorm	
\equiv	Widespread fog	00	Widespread haze	
₩.	Radioactive materials in the atmosphere**	=	Widespread mist	
Ä	Volcanic eruption***	l~	Widespread smoke	
AA.	Mountain obscuration	~	Freezing precipitation****	

- In-flight documentation for flights operating up to FL 100. This symbol refers to 'squall line".
- "squall line". The following information should be included in a separate text box on the chart: radioactive materials in the atmosphere symbol; latitude/longitude of release site; and (if known) the name of the site of the radioactive source. In addition, the legend of SIGWX charts on which a release of radiation is indicated should contain "CHECK SIGMET AND NOTAM FOR RODACT CLD". The centre of the radioactive materials in the atmosphere symbol should be placed on significant weather charts at the latitude/longitude site of the radioactive source.
- The following information should be included in a separate text box on the chart: volcanic eruption symbol; the name of the volcano (if known); and the latitude/longitude of the cruption.

In addition, the legend of SICWX charts should indicate "CHECK SIGMET, ADVISORIES FOR TC AND VA, AND ASHTAM AND NOTAM FOR VA". The dot on the base of the volcanic eruption symbol should be placed on significant weather charts at the latitude/longitude site of the volcanic event.

**** This symbol does not refer to icing due to precipitation coming into contact with an aircraft which is at a very low temperature.

Note: Height indications between which phenomena are expected, top above base as per

2. Fronts and convergence zones and other symbols used

•	Cold front at the surface		Position, speed and level of maximum wind
•	. Warm front at the surface	144	Convergence line
-4 -4	. Occluded front at the surface	0°:100	Freezing level
**	, Quasi-stationary front at the surface		Intertropical concergence zone
480	Tropopause high	2	State of the sea
279	Tropopause low	19	Sea-surface temperature
380	Tropopause level	40	Widespread streng surface wind*
	FL 320		FL 310
	220/400		

Wind arrows indicate the maximum wind in jet and the flight level at which it occurs. If the maximum wind speed is 60 m/s (120 kt) or more, the flight levels between which winds are greater than 40 m/s (80 kt) is placed below the maximum wind level. In the example, winds are greater than 40 m/s (80 kt) between FL 220 and FL 400.

The heavy line delireating the jet axis begins/ends at the points where a wind speed of 40 m/s (80 kt) is forecast.

- # Symbol used whenever the height of the jet axis changes by +/-3000 ft or the speed
- symbol used whenever the neight of the jet and strange by +1-20 kt.

 This symbol refers to widespread surface wind speeds exceeding 15 m/s (30 kt).

3. Abbreviations used to describe clouds

3.1 Type

CI = Cirus CC = Cirocumulus CS = Cirostratus AC = Altocumulus AS = Altostratus NS = Nimbostratus SC = Stratocumulus ST = Stratuz CU = Cumulus CB = Cumulonimbus Stratus Cumulius

3.2 Amount

Clouds except CB

CB only

ISOL = individual CBs (isolated)
OCNL = well-separated CBs (occasional)
FRQ = CBs with little or no separation (frequent)
EMBD = CBs embedded in layers of other clouds or concealed by haze (embedded)

3.3 Heights

Heights are indicated on SWH and SWM charts in flight levels (FL), top over base. When XXX is used, tops or bases are outside the layer of the atmosphere to which the chart

- Heights are indicated as altitudes above mean sea level:
- (b) The abbreviation SFC is used to indicate ground level.

4. Depicting of lines and systems on specific charts

4.1 Models 5WH and 5WM - Significant weather charts (high and medium)

Scalloped line Heavy broken line Heavy solid line interrupted by wind arrow and flight level

Flight levels inside small rectangles

demarcation of areas of significant weather
 defineation of area of CAT
 position of jet stream axis with indication of wind direction, speed in kt or m/s and height in flight levels. The vertical excent of the jet stream is indicated (in flight levels), e.g., FL 270 accompanied by 240/290 indicates that the jet excends from FL 240 to FL 290.
 levelat in flight levels of tropopause at spot locations, e.g., [325]. Low and high points of the tropopause tepography are indicated by the letters L or H, respectively, inside a pentagon with the height in flight levels. Display explicit FL iot jet depths and tropopause height even if outside forecast bounds.

4.2 Model SWL - Significant weather chart (low level)

= position of pressure centres given in hectopascals

centre of low pressure

Scalloped lines Dashed lines

centre of high pressure

demarcation of area of significant weather

altitude of 0°C isotherm in feet (hectofeet) or metres

Note: 0°C level may also be indicated by \$7.000, i.e. 0°C level
is at an altitude of 6000 ft.

speed in kt or km/h of movement of frontal systems,
depressions or anticyclones

total wave helpit in feet or metres.

Figures on arrows

Figure inside the state = total wave height in feet or metres Figure inside the strong = wind in kit or m/s

surface wind symbol

4.3 Arrows, feathers and pennants

Arrows indicate direction. Number of pennants and/or feathers correspond to speed.

Example: 270"/115 kt (equivalent to 57.5 m/s)
Pennants correspond to 50 kt or 25 m/s
Feathers correspond to 10 kt or 5 m/s
Half-leathers correspond to 5 kt or 2.5 m/s

* A conversion factor of 1 to 2 is used.

Appendix:2 Technical Specifications Related to World Area Forecast System and Meteorological Offices

(See Chapter 3 of MOS-MET(IAN) Volume II.)

1 WORLD AREA FORECAST SYSTEM

- 1.1 ICAO stipulates in Appendix 2 of Annex 3 the technical specifications related to world area forecast system required of the contracting states which have accepted responsibilities for providing a WAFC within the framework of the world area forecast system.
- 1.2 Singapore is not a WAFC. However, the Service provider shall have to be familiar with the technical specifications so as to be able to interact with them and use its products/services effectively.

2 AERODROME METEOROLOGICAL OFFICES

2.1 Use of WAFS products

- 2.1.1 The aerodrome meteorological office shall use forecasts issued by the WAFCs in the preparation of flight documentation, whenever these forecasts cover the intended flight path in respect of time, altitude and geographical extent.
- 2.1.2 In order to ensure uniformity and standardisation of flight documentation, the WAFS GRIB and BUFR data received shall be decoded into standard WAFS charts in accordance with relevant provisions in this MOS-MET(IAN), and the meteorological content and identification of the originator of the WAFS forecasts shall not be amended.

2.2 Notification of WAFC concerning significant discrepancies

- 2.2.1 The aerodrome meteorological office using WAFS BUFR data shall notify the WAFC concerned immediately if significant discrepancies are detected or reported in respect of WAFS SIGWX forecasts concerning:
 - a) icing, turbulence, cumulonimbus clouds that are obscured, frequent, embedded or occurring at a squall line, and sandstorms/duststorms; and
 - b) volcanic eruptions or release of radioactive materials into the atmosphere, of significance to aircraft operations.

2.2.2 (Reserved)

Note.— Guidance on reporting significant discrepancies is provided in the Manual of Aeronautical Meteorological Practice (Doc 8896).

3 VOLCANIC ASH ADVISORY CENTRES (VAAC)

3.1 Volcanic ash advisory information

- 3.1.1 ICAO stipulates in Appendix 2 of Annex 3 the technical specifications required of the contracting states which have accepted responsibilities for providing a VAAC within the framework of the world area forecast system.
- 3.1.2 Singapore is not a VAAC. However, the Service Provider shall have to be familiar with the technical specifications of volcanic ash advisory information so as to be able to interact with VAACs and use its products/services effectively.

4 STATE VOLCANO OBSERVATORIES

4.1 Information from State volcano observatories

- 4.1.1 ICAO stipulates in Appendix 2 of Annex 3 the technical specifications required of contracting states which maintain volcano observatories monitoring active volcanoes.
- 4.1.2 Singapore does not maintain any volcano observatories. However, the MET Service Provider shall have to be familiar with the roles/functions of volcano observatories in the region so as to be able to interact with them and use its products/services effectively.

5 TROPICAL CYCLONE ADVISORY CENTRES (TCAC)

5.1 Tropical cyclone advisory information

- 5.1.1 ICAO stipulates in Appendix 2 of the Annex 3 the technical specifications of the products and services required of the contracting states which have accepted responsibilities for providing a TCAC within the framework of the world area forecast system.
- 5.1.2 Singapore is not a TCAC. However, the MET Service Provider shall have to be familiar with the technical specifications of tropical cyclone advisory information so as to be able to interact with TCACs and use its products/services effectively.

Table A2-1. Template for advisory message for volcanic ash

Key: M = inclusion mandatory, part of every message;

O = inclusion optional;

C = inclusion conditional, included whenever applicable;

= = a double line indicates that the text following it should be placed on the subsequent line.

Note 1.— The ranges and resolutions for the numerical elements included in advisory messages for volcanic ash are shown in Appendix 6, Table A6-4.

Note 2.— The explanations for the abbreviations can be found in the Procedures for Air Navigation Services — ICAO Abbreviations and Codes (PANS-ABC, Doc 8400).

Note 3.— Inclusion of a "colon" after each element heading is mandatory.

Note 4.— The numbers 1 to 19 are included only for clarity and they are not part of the advisory message, as shown in the example.

Elem	ent	Detailed content	Template(s)	Examples
1	Identification of the type of message (M)	Type of message	VA ADVISORY	VA ADVISORY
2	Status indicator (C) ¹	Indicator of test or exercise	STATUS TEST or EXER	STATUS: TEST STATUS: EXER
3	Time of origin (M)	Year, month, day, time in UTC	DTG: nnnnnnn/nnnnZ	DTG: 20080923/0130Z
4	Name of VAAC (M)	Name of VAAC	VAAC: nnnnnnnnnnn	VAAC: TOKYO
5		Name and IAVCEI ² number of volcano	VOLCANO: nnnnnnnnnnnnnnnnnnnn [nnnnnn] or UNKNOWN <i>or</i> UNNAMED	VOLCANO: KARYMSKY 1000-13 VOLCANO: UNNAMED
6		Location of volcano in degrees and minutes	PSN: Nnnnn <i>or</i> Snnnn Wnnnnn <i>or</i> Ennnnn <i>or</i> UNKNOWN	PSN: N5403 E15927 PSN: UNKNOWN
7	State <i>or</i> region (M)	State, <i>or</i> region if ash is not reported over a State	AREA: nnnnnnnnnnnnnnn	AREA: RUSSIA
8	Summit elevation (M)	Summit elevation in m (<i>or</i> ft)	SUMMIT ELEV: nnnnM (<i>or</i> nnnnnFT)	SUMMIT ELEV: 1536M
9	(M)	Advisory number: year in full and message number (separate sequence for each volcano)	ADVISORY NR: nnnn/nnnn	ADVISORY NR: 2008/4
10		Information source using free text	INFO SOURCE: Free text up to 32 characters	INFO SOURCE: MTSAT-1R KVERT KEMSD
11	Colour code (O)	Aviation colour code	AVIATION COLOUR RED <i>or</i> ORANGE <i>or</i> YELLOW <i>or</i> CODE: GREEN <i>or</i> UNKNOWN <i>or</i> NOT GIVEN <i>or</i> NIL	AVIATION RED COLOUR CODE:

12			ERUPTION DETAILS: Free text up to 64 characters or UNKNOWN	ERUPTION ERUPTION AT DETAILS: 20080923/0000Z FL300 REPORTED
13	(or estimation) of	Day and time (in UTC) of observation (or estimation) of volcanic ash	OBS (or EST) VA DTG: nn/nnnnZ	OBS VA DTG: 23/0100Z
14	(M)	observation of the observed <i>or</i> estimated ash cloud <i>or</i> , if the base is unknown, the top of the observed <i>or</i> estimated ash cloud; Movement of the observed <i>or</i> estimated ash cloud	OBS VA CLD or TOP FLnnn or SFC/FLnnn or EST VA CLD: FLnnn/nnn [nnKM WID LINE ² BTN (nnNM WID LINE BTN)] Nnn[nn] or Snn[nn] Wnnn[nn] or Ennn[nn] - Nnn[nn] or Snn[nn] Wnnn[nn] or Ennn[nn] - Nnn[nn] or Snn[nn] Wnnn[nn] or Ennn[nn] - Nnn[nn] or Snn[nn] Wnnn[nn] or Ennn[nn] or Snn[m] or Wn NnKMH (or KT) or MOV EnnKMH (or KT) or MOV EnnKMH (or KT) or MOV SW nnKMH (or KT) or MOV WnnKMH (or KT) or MOV NW nnKMH (or KT) or MOV NW nnKMH (or KT) or WIND SECIFL DATA WIND FLnnn/nnn nnn/nn[n]MPS (or KT) or WIND SFC/FLnnn nnn/nn[n]MPS (or KT) or WIND SFC/FLnnn Nnnn/nn[n]MPS (or KT) or WIND SFC/FLnnn Nnnn/nn[n]MPS (or KT)	OBS VA CLD: FL250/300 N5400 E15930 – N5400 E16100 – N5300 E15945 MOV SE 20KT SFC/FL200 N5130 E16130 – N5130 E16230 – N5230 E16230 – N5230 E16130 MOV SE 15KT TOP FL240 MOV W 40KMH VA NOT IDENTIFIABLE FM SATELLITE DATA WIND FL050/070 180/12MPS
15	position of the ash clouds	observation (or estimation) of ash" given in Item 12); Forecast height and position (in degrees and minutes) for each cloud mass for that fixed valid time	FCST VA CLD nn/nnnnZ +6 HR: SFC or FLnnn/[FL]nnn [nnKM WID LINE ² BTN (nnNM WID LINE BTN)] Nnn[nn] or Snn[nn] Wnnn[nn] or Ennn[nn] - Nnn[nn] or Snn[nn] Wnnn[nn] or Ennn[nn] - Nnn[nn] or Snn[nn] Wnnn[nn] or Ennn[nn] - Nnn[nn] or Snn[nn] Wnnn[nn] or Ennn[nn] or Snn[nn] Wnnn[nn] or	FCST VA CLD 23/0700Z +6 HR: FL250/350 N5130 E16030 – N5130 E16230 – N5330 E16230 – N5330 E16030 SFC/FL180 N4830 E16330 – N4830 E16630 – N5130 E16630 – N5130 E16330 NO VA EXP NOT AVBL NOT PROVIDED

Eler	nent	Detailed content	Template(s)	Examples
16	Forecast height and position of the ash clouds (+12 HR) (M)	in Item 12); Forecast height and	FCST VA CLD nn/nnnnZ +12 HR: SFC or FLnnn/[FL]nnn [nnKM WID LINE3 BTN (nnNM WID LINE BTN)] Nnn[nn] or Snn[nn] Wnnn[nn] or Ennn[nn] - Nnn[nn] or Snn[nn] Wnnn[nn] or Ennn[nn] [- Nnn[nn] or Snn[nn] Wnnn[nn] or Ennn[nn] - Nnn[nn] or Snn[nn] Wnnn[nn] or Ennn[nn] - Nnn[nn] or Snn[nn] Wnnn[nn] or Ennn[nn] or Ennn[nn] or Nnn[nn] or Snn[nn] Wnnn[nn] or Ennn[nn] or Nn [nn] or Snn[nn] Wnnn[nn] or Nn [nn] or Nn [nn] or Nn [nn] or Nn [nn] Wnnn[nn] or Nn [nn] or Nn [nn] Wnnn[nn] or Nn [nn] or Nn [nn] Wnnn[nn] or	FCST VA CLD 23/1300Z +12 HR: SFC/FL270 N4830 E16130 – N4830 E16600 – N5300 E16600 – N5300 E16130 NO VA EXP NOT AVBL NOT PROVIDED
17	Forecast height and position of the ash clouds (+18 HR) (M)	in Item 12); Forecast height and	FCST VA CLD nn/nnnnZ +18 HR: SFC or FLnnn/[FL]nnn [nnKM WID LINE³ BTN (nnNM WID LINE BTN)] Nnn[nn] or Snn[nn] Wnnn[nn] or Ennn[nn] - Nnn[nn] or Snn[nn] Wnnn[nn] or Ennn[nn][- Nnn[nn] or Snn[nn] Wnnn[nn] or Ennn[nn] - Nnn[nn] or Snn[nn] Wnnn[nn] or Ennn[nn] sor NO VA EXP Or NOT AVBL Or	FCST VA CLD 23/1900Z +18 HR: NO VA EXP NOT AVBL NOT PROVIDED
18	Remarks (M)	Remarks, as necessary	RMK: Free text up to 256 characters or NIL	RMK: LATEST REP FM KVERT (0120Z) INDICATES ERUPTION HAS CEASED. TWO DISPERSING VA CLD ARE EVIDENT ON SATELLITE IMAGERY NIL
19	Next advisory (M)	Year, month, day and time in UTC	NXT ADVISORY: nnnnnnnnnnnZ or NO LATER THAN nnnnnnnnnnnnnZ <i>or</i> NO FURTHER ADVISORIES or WILL BE ISSUED BY nnnnnnnn/nnnnZ	NXT 20080923/0730Z ADVISORY: NO LATER THAN nnnnnnn/nnnnZ NO FURTHER ADVISORIES WILL BE ISSUED BY nnnnnnn/nnnnZ

Notes.—

- 1. Used only when the message issued to indicate that a test or an exercise is taking place. When the word "TEST" or the abbreviation "EXER" is included, the message may contain information that should not be used operationally or will otherwise end immediately after the word "TEST".
- 2. International Association of Volcanology and Chemistry of the Earth's Interior (IAVCEI).
- 3. A straight line between two points drawn on a map in the Mercator projection or a straight line between two points which crosses lines of longitude at a constant angle.
- 4. Up to 4 selected layers.
- 5. If ash reported (e.g. AIREP) but not identifiable from satellite data.

Example A2-1. Advisory message for volcanic ash

FVFE01 RJTD 230130 VA ADVISORY

DTG: 20080923/0130Z VAAC: TOKYO

VOLCANO: KARYMSKY 1000-13

PSN: N5403 E15927 AREA: RUSSIA SUMMIT ELEV: 1536M ADVISORY NR: 2008/4

INFO SOURCE: MTSAT-1R KVERT KEMSD

AVIATION COLOUR CODE: RED

ERUPTION DETAILS: ERUPTION AT 20080923/0000Z FL300 REPORTED

OBS VA DTG: 23/0100Z

OBS VA CLD: FL250/300 N5400 E15930 – N5400 E16100 – N5300 E15945 MOV SE 20KT SFC/FL200 N5130 E16130 – N5130 E16230 – N5230 E16230 – N5230 E16130

MOV SE 15KT

FCST VA CLD +6 HR: 23/0700Z FL250/350 N5130 E16030 – N5130 E16230 – N5330 E16230 – N5330 E16030 SFC/FL180 N4830 E16330 – N4830 E16630 – N5130

E16630 – N5130 E16330

FCST VA CLD +12 HR: 23/1300Z SFC/FL270 N4830 E16130 – N4830 E16600 –

N5300 E16600 - N5300 E16130

FCST VA CLD +18 HR: 23/1900Z NO VA EXP

RMK: LATEST REP FM KVERT (0120Z) INDICATES ERUPTION HAS CEASED. TWO

DISPERSING VA CLD ARE EVIDENT ON SATELLITE IMAGERY

NXT ADVISORY: 20080923/0730Z

Table A2-2. Template for advisory message for tropical cyclones

Key: M = inclusion mandatory, part of every message;

C = inclusion conditional, included whenever applicable;

= = a double line indicates that the text following it should be placed on the subsequent line.

Note 1.— The ranges and resolutions for the numerical elements included in advisory messages for tropical cyclones are shown in Appendix 6, Table A6-4.

Note 2.— The explanations for the abbreviations can be found in the Procedures for Air Navigation Services — ICAO Abbreviations and Codes (PANS-ABC, Doc 8400).

Note 3.— Inclusion of a "colon" after each element heading is mandatory.

Note 4.— The numbers 1 to 21 are included only for clarity and they are not part of the advisory message, as shown in the example.

Elen	nent	Detailed content	Template(s)	Examples		
1	Identification of the type of message	Type of message	TC ADVISORY	TC ADVISORY		
2	Status indicator (C) ¹	Indicator of test or exercise	STATUS TEST or EXER	STATUS: TEST STATUS: EXER		
3	Time of origin (M)	Year, month, day and time in UTC of issue	DTG: nnnnnnn/nnnnZ	DTG: 20040925/1900Z		
4	Name of TCAC(M)	Name of TCAC (location indicator <i>or</i> full name)	TCAC: nnnn <i>or</i> nnnnnnnnn	TCAC: YUFO ² TCAC: MIAMI		
5	Name of tropical cyclone(M)	Name of tropical cyclone or "NN" for unnamed tropical cyclone	TC: nnnnnnnnnn <i>or</i> NN	TC: GLORIA		
6	Advisory number(M)	Advisory number : Year in full and message number (separate sequence for each cyclone)	ADVISORY NR: nnnn/[n][n]nn	ADVISORY NR: 2004/13		
7	Observed position of the centre (M)	Day and time(in UTC) and position of the centre of the tropical cyclone (in degrees and minutes)	OBS PSN: nn/nnnnZ Nnn[nn] <i>or</i> Snn[nn] Wnnn[nn] <i>or</i> Ennn[nn]	OBS PSN: 25/1800Z N2706 W07306		
8	Observed CB cloud ³ (C)		CB: WI nnnKM9or nnnNM) of TC CENTRE Or WI4 Nnn[nn] or Snn[nn] Wnnn[nn] or Ennn[nn] – Nnn[nn] or Snn[nn] Wnnn[nn] or Ennn[nn] – TOP [ABV or BLW] FLnnn	CB: WI 250NM of TC CENTRE TOP FL500		

9	of movement(M)	movement given in sixteen compass points and km/h (or kt), respectively, or stationary (< 2 km/h (1 kt))	MOV: N nnKMH (<i>or</i> KT) <i>or</i> NNE nnKMH (<i>or</i> KT) <i>or</i> NE nnKMH (<i>or</i> KT) <i>or</i> ENE nnKMH (<i>or</i> KT) <i>or</i> ENE nnKMH (<i>or</i> KT) <i>or</i> ESE nnKMH (<i>or</i> KT) <i>or</i> SSE nnKMH (<i>or</i> KT) <i>or</i> S nnKMH (<i>or</i> KT) <i>or</i> SN nnKMH (<i>or</i> KT) <i>or</i> NNW nnKMH (<i>or</i> KT) <i>or</i> NNW nnKMH (<i>or</i> KT) <i>or</i> NNW nnKMH (<i>or</i> KT) <i>or</i> SLW <i>or</i> STNR	MOV:	NW 20KM	Н
10	Central pressure(M)	Central pressure (in hPa)	C: nnnHPA	C:	965HPA	
11	wind(M) (M)	Maximum surface wind near the centre (mean over 10 minutes, in m/s (or kt))	MAX WIND:nn[n]MPS (<i>or</i> nn[n]KT)	MAX WIND	:22MPS	
12	position (+6 HR) (M)		FCST PSN +6 HR: nn/nnnnZ Nnn[nn] <i>or</i> Snn[nn] Wnnn[nn] <i>or</i> Ennn[nn]	FCST PSN	+6 HR:	25/2200Z N2748 W07350
	Forecast of maximum surface wind (+6 HR) (M)	Forecast of maximum surface wind (6 hours after the "DTG" given in Item 2)		FCST MAX	22MPS WI	ND +6 HR:
14	position (+12 HR) (M)		FCST PSN +12 HR: nn/nnnnZ Nnn[nn] <i>or</i> Snn[nn] Wnnn[nn] <i>or</i> Ennn[nn]	FCST PSN	+12 HR:	26/0400Z N2830 W07430
15	Forecast of maximum surface wind (+12 HR) (M)	Forecast of maximum surface wind (12 hours after the "DTG" given in Item 2)	FCST MAX WIND nn[n]MPS +12 HR: (<i>or</i> nn[n]KT)	FCST MAX +12 HR:	WIND	22MPS
16	position (+18 HR) (M)		FCST PSN +18 HR: nn/nnnnZ Nnn[nn] <i>or</i> Snn[nn] Wnnn[nn] <i>or</i> Ennn[nn]	FCST PSN	+18 HR:	26/1000Z N2852 W07500
		Forecast of maximum surface wind (18 hours after the "DTG" given in Item 2)	FCST MAX WIND nn[n]MPS +18 HR: (<i>or</i> nn[n]KT)	FCST MAX +18 HR:		21MPS
18	position (+24 HR) (M)		FCST PSN +24 HR: nn/nnnnZ Nnn[nn] <i>or</i> Snn[nn] Wnnn[nn] <i>or</i> Ennn[nn]	FCST PSN	+24 HR:	26/1600Z N2912 W07530

1		maximum surface wind (+24 HR) (M)			FCST MAX WIND 20MPS +24 HR:
2	20	Remarks (M)		RMK: Free text up to 256 characters or NIL	RMK: NIL
2		issuance of next advisory (M)	and time (in UTC) of	NXT MSG: [BFR] nnnnnnn/nnnnZ or NO MSG EXP	NXT MSG: 20040925/2000Z

Note.—

- 1. Used only when the message issued to indicate that a test or an exercise is taking place. When the word "TEST" or the abbreviation "EXER" is included, the message may contain information that should not be used operationally or will otherwise end immediately after the word "TEST".
- 2. Fictitious location.
- 3. IN the case of CB clouds associated with a tropical cyclone covering more than one area within the area of responsibility, this element can be repeated, as necessary.
- 4. The number of coordinates should be kept to a minimum and should not normally exceed seven.

Example A2-2. Advisory message for tropical cyclones

TC	Δ	DV/	180)RY

DTG: 20040925/1900Z

TCAC: YUFO
TC: GLORIA
ADVISROY NR: 2004/13

OBS PSN: 25/1800Z N2706 W07306 CB: WI 250NM of TC CENTRE

C: 965HPA MAX WIND: 22MPS

FCST PSN +6 HR: 25/2200Z N2748 W07350

FCST MAX WIND +6 HR: 22MPS

FCST PSN +12 HR: 26/0400Z N2830 W07430

FCST MAX WIND +12 HR: 22MPS

FCST PSN +18 HR: 26/1000Z N2852 W07500

FCST MAX WIND +18 HR: 21MPS

FCST PSN +24 HR: 26/1600Z N2912 W07530

FCST MAX WIND +24 HR: 20MPS RMK: NIL

NXT MSG: 20040925/2000Z

Appendix:3 TECHNICAL SPECIFICATIONS RELATED TO METEOROLOGICAL OBSERVATIONS AND REPORTS

(See Chapter 4 of MOS-MET(IAN) Volume II.)

1 GENERAL PROVISIONS RELATED TO METEOROLOGICAL OBSERVATIONS

1.1 **Meteorological Observation**

1.1.1 The meteorological instruments used at an aerodrome shall be situated in such a way as to supply data which are representative of the area for which the measurements are required.

Note.— Specifications concerning the siting of equipment and installations on operational areas, aimed at reducing the hazard to aircraft to a minimum, are contained in Annex 14, Volume I, Chapter 9.

- 1.1.2 Meteorological instruments at aeronautical meteorological stations shall be exposed, operated and maintained in accordance with the practices, procedures and specifications promulgated by the World Meteorological Organization.
- 1.1.3 The observers at an aerodrome shall be located, in so far as is practicable, so as to supply data which are representative of the area for which the observations are required.
- 1.1.4 Where automated equipment forms part of an integrated semi-automatic observing system, displays of data which are made available to the local ATS units shall be a subset of and displayed parallel to those available in the local meteorological service unit. In those displays, each meteorological element shall be annotated to identify, as appropriate, the locations for which the element is representative.

2 GENERAL CRITERIA RELATED TO METEOROLOGICAL REPORTS

2.1 Format of meteorological reports

- 2.1.1 Local routine and special reports shall be issued in abbreviated plain language, in accordance with the template shown in Table A3-1.
- 2.1.2 METAR and SPECI shall be issued in accordance with the template shown in Table A3-2 and disseminated in the METAR and SPECI code forms prescribed by the World Meteorological Organization.

Note.— The METAR and SPECI code forms are contained in WMO Publication No. 306, Manual on Codes, Volume I.1, Part A — Alphanumeric Codes.

- 2.1.3 METAR and SPECI shall be disseminated in digital form, in addition to the dissemination of the METAR and SPECI in accordance with 2.1.2.
- 2.1.4 METAR and SPECI shall be formatted in accordance with a globally interoperable information exchange model and shall use extensible markup language (XML)/geography markup language (GML).
- 2.1.5 METAR and SPECI if disseminated in digital form shall be accompanied by the appropriate metadata.

Note.—Guidance on the information exchange model, XML/GML and the metadata profile is provided in the Manual on the Digital Exchange of Aeronautical Meteorological Information (Doc 10003).

2.2 Use of CAVOK

- 2.2.1 When the following conditions occur simultaneously at the time of observation:
 - a) visibility, 10 km or more, and the lowest visibility is not reported;
 - b) Note 1.— In local routine and special reports, visibility refers to the value(s) to be reported in accordance with 4.2.4.2 and 4.2.4.3; in METAR and SPECI, visibility refers to the value(s) to be reported in accordance with 4.2.4.4.
 - c) Note 2. The lowest visibility is reported in accordance with 4.2.4.4 a)
 - d) no cloud of operational significance;
 - e) no weather of significance to aviation as given in 4.4.2.3, 4.4.2.5 and 4.4.2.6;
- 2.2.2 Information on visibility, runway visual range, present weather and cloud amount, cloud type and height of cloud base shall be replaced in all meteorological reports by the term "CAVOK".

2.3 Criteria for issuance of local special reports and SPECI

- 2.3.1 The list of criteria for the issuance of local special reports shall include the following:
 - a) those values which most closely correspond with the operating minima of the operators using the aerodrome;
 - b) those values which satisfy other local requirements of the air traffic services units and of the operators;
 - c) an increase in air temperature of 2°C or more from that given in the latest report;
 - d) the available supplementary information concerning the occurrence of significant meteorological conditions in the approach and climb-out areas as given in Table A3-1;
 - e) when noise abatement procedures are applied in accordance with the PANS-ATM (Doc 4444) and the variation from the mean surface wind speed (gusts) has changed by 2.5 m/s (5 kt) or more from that at the time of the latest report, the mean speed before and/or after the change being 7.5 m/s (15 kt) or more; and
 - f) those values which constitute criteria for SPECI.

- 2.3.2 Where required in accordance with Chapter 4, 4.4.2 b), SPECI shall be issued whenever changes in accordance with the following criteria occur:
 - a) when the mean surface wind direction has changed by 60° or more from that given in the latest report, the mean speed before and/or after the change being 5 m/s (10 kt) or more;
 - b) when the mean surface wind speed has changed by 5 m/s (10 kt) or more from that given in the latest report;
 - when the variation from the mean surface wind speed (gusts) has changed by 5 m/s (10 kt) or more from that at the time of the latest report, the mean speed before and/or after the change being 7.5 m/s (15 kt) or more;

d)

- e) when the onset, cessation or change in intensity of any of the following weather phenomena occurs:
 - 1) moderate or heavy precipitation (including showers thereof)
 - 2) thunderstorm (with precipitation)
- f) when the onset or cessation of any of the following weather phenomena occurs:
 - 1) thunderstorm (without precipitation)
- g) when the amount of a cloud layer below 450 m (1 500 ft) changes:
 - 1) from SCT or less to BKN or OVC; or
 - 2) from BKN or OVC to SCT or less;
- 2.3.3 Where required in accordance with Chapter 4, 4.4.2 b), SPECI shall be issued whenever changes in accordance with the following criteria occur:
 - a) when the wind changes through values of operational significance. The threshold values should be established by the meteorological authority in consultation with the appropriate ATS authority and operators concerned, taking into account changes in the wind which would:
 - 1) require a change in runway(s) in use; and
 - 2) indicate that the runway tailwind and crosswind components have changed through values representing the main operating limits for typical aircraft operating at the aerodrome;
 - b) when the visibility is improving and changes to or passes through one or more of the following values, or when the visibility is deteriorating and passes through one or more of the following values:
 - 1) 800, 1 500 or 3 000 m; and
 - 2) 5 000 m, in cases where significant numbers of flights are operated in accordance with the visual flight rules;
 - 3) Note 1.— In local special reports, visibility refers to the value(s) to be reported in accordance with 4.2.4.2 and 4.2.4.3; in SPECI, visibility refers to the value(s) to be reported in accordance with 4.2.4.4.

- 4) Note 2.— Visibility refers to "prevailing visibility" except in the case where only the lowest visibility is reported in accordance with 4.2.4.4 b).
- 5) Note 3. Owing to potentially rapid change in visibility due to localised showers, the visibility value of 5000 m has been included. Also refer to (h) for an additional criterion based on "lowest visibility".
- c) when the runway visual range is improving and changes to or passes through one or more of the following values, or when the runway visual range is deteriorating and passes through one or more of the following values: 50,175, 300, 550 or 800 m;
- d) when the onset, cessation or change in intensity of any of the following weather phenomena occurs:
 - 1) duststorm
 - 2) sandstorm
 - 3) funnel cloud (tornado or waterspout)
- e) when the onset or cessation of any of the following weather phenomena occurs:
 - 1) —— low drifting dust or sand
 - 2) blowing dust or sand
 - 3) squall;
- f) when the height of base of the lowest cloud layer of BKN or OVC extent is lifting and changes to or passes through one or more of the following values, or when the height of base of the lowest cloud layer of BKN or OVC extent is lowering and passes through one or more of the following values:
 - 1) 30, 60, 150 or 300 m (100, 200, 500 or 1 000 ft); and
 - 2) 450 m (1500 ft) (this criterion is included for uniformity across meteorological stations, irrespective of the numbers of flights operating in accordance with the visual flight rules);
- g) when the sky is obscured and the vertical visibility is improving and changes to or passes through one or more of the following values, or when the vertical visibility is deteriorating and passes through one or more of the following values: 30, 60, 150 or 300 m (100, 200, 500 or 1 000 ft); and
- h) In the situation when criteria in (b) have not been met and the lowest visibility is improving and changes to, or passes through, 5000 m; or when the lowest visibility is deteriorating and passes through 5 000 m. In this case, the reason for issuing the SPECI shall be indicated in the supplementary information section of the message as "MIN VIS DTRT/IMPR TO <visibility>m".
- 2.3.4 When a deterioration of one weather element is accompanied by an improvement in another element, a single SPECI shall be issued; it shall then be treated as a deterioration report.

3 DISSEMINATION OF METEOROLOGICAL REPORTS

3.1 METAR and SPECI

- 3.1.1 METAR and SPECI shall be disseminated to international OPMET databanks and the centres designated by regional air navigation agreement for the operation of aeronautical fixed service Internet-based services, in accordance with regional air navigation agreement.
- 3.1.2 METAR and SPECI shall be disseminated to other aerodromes in accordance with regional air navigation agreement.
- 3.1.3 SPECI representing a deterioration in conditions shall be disseminated immediately after the observation. A SPECI representing a deterioration of one weather element and an improvement in another element shall be disseminated immediately after the observation.
- 3.1.4 A SPECI representing an improvement in conditions shall be disseminated only after the improvement has been maintained for 10 minutes; it shall be amended before dissemination, if necessary, to indicate the conditions prevailing at the end of that 10-minute period.

3.2 Local routine and special reports

- 3.2.1 Local routine reports shall be transmitted to local air traffic services units and shall be made available to the operators and to other users at the aerodrome.
- 3.2.2 Local special reports shall be transmitted to local air traffic services units as soon as the specified conditions occur. However, as agreed between the meteorological authority and the ATS authority, they need not be issued in respect of:
 - a) any element for which there is in the local air traffic services unit a display corresponding to the one in the meteorological station, and where arrangements are in force for the use of this display to update information included in local routine and special reports; and
 - b) runway visual range, when all changes of one or more steps on the reporting scale in use are being reported to the local air traffic services unit by an observer on the aerodrome.
- 3.2.3 Local special reports shall also be made available to the operators and to other users at the aerodrome.

4 OBSERVING AND REPORTING OF METEOROLOGICAL ELEMENTS

Introductory Note.— Selected criteria applicable to meteorological information referred to under 4.1 to 4.8 for inclusion in aerodrome reports are given in tabular form at Attachment C.

4.1 Surface wind

4.1.1 Siting

- 4.1.1.1 Surface wind shall be observed at a height of approximately 10 ± 1 m (30 ± 3 ft) above the ground.
- 4.1.1.2 Representative surface wind observations shall be obtained by the use of sensors appropriately sited. Sensors for surface wind observations for local routine and special reports should be sited to give the best practicable indication of conditions along the runway and touchdown zones. At aerodromes where topography or prevalent weather conditions cause significant differences in surface wind at various sections of the runway, additional sensors should be provided.

Note.— Since, in practice, the surface wind cannot be measured directly on the runway, surface wind observations for take-off and landing are expected to be the best practicable indication of the winds which an aircraft will encounter during take-off and landing.

- 4.1.2 Displays
- 4.1.2.1 Surface wind displays relating to each sensor shall be located in the meteorological station with corresponding displays in the appropriate air traffic services units. The displays in the meteorological station and in the air traffic services units shall relate to the same sensors, and where separate sensors are required as specified in 4.1.1.2, the displays shall be clearly marked to identify the runway and section of runway monitored by each sensor.
- 4.1.2.2 The mean values of, and significant variations in, the surface wind direction and speed for each sensor shall be derived and displayed by automated equipment.
- 4.1.3 Averaging
- 4.1.3.1 The averaging period for surface wind observations shall be:
 - a) 2 minutes for local routine and special reports and for wind displays in air traffic services units; and
 - b) 10 minutes for METAR and SPECI, except that when the 10-minute period includes a marked discontinuity in the wind direction and/or speed, only data occurring after the discontinuity shall be used for obtaining mean values; hence, the time interval in these circumstances shall be correspondingly reduced.
 - c) Note.— A marked discontinuity occurs when there is an abrupt and sustained change in wind direction of 30° or more, with a wind speed of 5 m/s (10 kt) before or after the change, or a change in wind speed of 5 m/s (10 kt) or more, lasting at least 2 minutes.
- 4.1.3.2 The averaging period for measuring variations from the mean wind speed (gusts) reported in accordance with 4.1.5.2 c) shall be 3 seconds for local routine reports, local special reports, METAR and SPECI and for wind displays used for depicting variations from the mean wind speed (gusts) in air traffic services units.
- 4.1.4 Accuracy of measurement
- 4.1.4.1 The reported direction and speed of the mean surface wind, as well as variations from the mean surface wind, shall meet the operationally desirable accuracy of measurement as given in Attachment A.

4.1.5 Reporting

- 4.1.5.1 In local routine reports, local special reports, METAR and SPECI, the surface wind direction and speed shall be reported in steps of 10 degrees true and 1 metre per second (or 1 knot), respectively. Any observed value that does not fit the reporting scale in use shall be rounded to the nearest step in the scale.
- 4.1.5.2 In local routine reports, local special reports, METAR and SPECI:
 - a) the units of measurement used for the wind speed shall be indicated;
 - b) variations from the mean wind direction during the past 10 minutes shall be reported as follows, if the total variation is 60° or more:
 - 1) when the total variation is 60° or more and less than 180° and the wind speed is 1.5 m/s (3 kt) or more, such directional variations shall be reported as the two extreme directions between which the surface wind has varied:
 - 2) when the total variation is 60° or more and less than 180° and the wind speed is less than 1.5 m/s (3 kt), the wind direction shall be reported as variable with no mean wind direction; or
 - 3) when the total variation is 180° or more, the wind direction shall be reported as variable with no mean wind direction;
 - c) variations from the mean wind speed (gusts) during the past 10 minutes shall be reported when the maximum wind speed exceeds the mean speed by:
 - 1) 2.5 m/s (5 kt) or more in local routine and special reports when noise abatement procedures are applied in accordance with the PANS-ATM (Doc 4444); or
 - 2) 5 m/s (10 kt) or more otherwise;
 - a) when a wind speed of less than 0.5 m/s (1 kt) is reported, it shall be indicated as calm;
 - b) when a wind speed of 50 m/s (100 kt) or more is reported, it shall be indicated to be more than 49 m/s (99 kt); and
 - c) when the 10-minute period includes a marked discontinuity in the wind direction and/or speed, only variations from the mean wind direction and mean wind speed occurring since the discontinuity shall be reported.
 - d) Note.— See note under 4.1.3.1.
- 4.1.5.3 In local routine reports and local special reports:
 - a) if the surface wind is observed from more than one location along the runway, the locations for which these values are representative shall be indicated;
 - b) when there is more than one runway in use and the surface wind related to these runways is observed, the available wind values for each runway shall be given, and the runways to which the values refer shall be reported;
 - c) when variations from the mean wind direction are reported in accordance with 4.1.5.2 b) 2), the two extreme directions between which the surface wind has varied shall be reported; and

- d) when variations from the mean wind speed (gusts) are reported in accordance with 4.1.5.2 c), they shall be reported as the maximum and minimum values of the wind speed attained.
- 4.1.5.4 In METAR and SPECI, when variations from the mean wind speed (gusts) are reported in accordance with 4.1.5.2 c), the maximum value of the wind speed attained shall be reported.

4.2 Visibility

- 4.2.1 Siting
- 4.2.1.1 When instrumented systems are used for the measurement of visibility, the visibility shall be measured at a height of approximately 2.5 m (7.5 ft) above the runway.
- 4.2.1.2 When instrumented systems are used for the measurement of visibility, representative visibility observations shall be obtained by the use of sensors appropriately sited. Sensors for visibility observations for local routine and special reports should be sited to give the best practicable indications of visibility along the runway and touchdown zone.
- 4.2.2 Displays
- 4.2.2.1 When instrumented systems are used for the measurement of visibility, visibility displays relating to each sensor shall be located in the meteorological station with corresponding displays in the appropriate air traffic services units. The displays in the meteorological station and in the air traffic services units should relate to the same sensors, and where separate sensors are required as specified in 4.2.1, the displays should be clearly marked to identify the area, e.g. runway and section of runway, monitored by each sensor.
- 4.2.3 Averaging
- 4.2.3.1 When instrumented systems are used for the measurement of visibility, their output shall be updated at least every 60 seconds to permit provision of current representative values. The averaging period should be:
 - b) 1 minute for local routine and special reports and for visibility displays in air traffic services units; and
 - c) 10 minutes for METAR and SPECI, except that when the 10-minute period immediately preceding the observation includes a marked discontinuity in the visibility, only those values occurring after the discontinuity should be used for obtaining mean values.
 - d) Note.— A marked discontinuity occurs when there is an abrupt and sustained change in visibility, lasting at least 2 minutes, which reaches or passes through criteria for the issuance of SPECI reports given in 2.3.

4.2.4 Reporting

- 4.2.4.1 In local routine reports, local special reports, METAR and SPECI, the visibility shall be reported in steps of 50 m when the visibility is less than 800 m; in steps of 100 m, when it is 800 m or more but less than 5 km; in kilometre steps, when the visibility is 5 km or more but less than 10 km; and it shall be given as 10 km when the visibility is 10 km or more, except when the conditions for the use of CAVOK apply. Any observed value which does not fit the reporting scale in use shall be rounded down to the nearest lower step in the scale.
 - Note.— Specifications concerning the use of CAVOK are given in 2.2.
- 4.2.4.2 In local routine and special reports, visibility along the runway(s) shall be reported together with the units of measurement used to indicate visibility.
- 4.2.4.3 In local routine and special reports, when instrumented systems are used for the measurement of visibility:
 - a) if the visibility is observed from more than one location along the runway as specified in Chapter 4, 4.6.2.2, the values representative of the touchdown zone shall be reported first, followed, as necessary, by the values representative of the mid-point and stop-end of the runway, and the locations for which these values are representative shall be indicated; and
 - b) when there is more than one runway in use and the visibility is observed related to these runways, the available visibility values for each runway shall be reported, and the runways to which the values refer should be indicated.
- 4.2.4.4 In METAR and SPECI, visibility shall be reported as prevailing visibility, as defined in Chapter 1. When the visibility is not the same in different directions and
 - a) when the lowest visibility is different from the prevailing visibility, and 1) less than 1 500 m or 2) less than 50 per cent of the prevailing visibility and less than 5 000 m; the lowest visibility observed shall also be reported and, when possible, its general direction in relation to the aerodrome reference point indicated by reference to one of the eight points of the compass. If the lowest visibility is observed in more than one direction, then the most operationally significant direction should be reported; and
 - b) when the visibility is fluctuating rapidly, and the prevailing visibility cannot be determined, only the lowest visibility shall be reported, with no indication of direction.

4.3 Runway visual range

- 4.3.1 Siting
- 4.3.1.1 Runway visual range shall be assessed at a height of approximately 2.5 m (7.5 ft) above the runway for instrumented systems or assessed at a height of approximately 5 m (15 ft) above the runway by a human observer.

4.3.1.2 Runway visual range shall be assessed at a lateral distance from the runway centre line of not more than 120 m. The site for observations to be representative of the touchdown zone shall be located about 300 m along the runway from the threshold. The sites for observations to be representative of the mid-point and stop-end of the runway shall be located at a distance of 1000 to 1500 m along the runway from the threshold and at a distance of about 300 m from the other end of the runway. The exact position of these sites and, if necessary, additional sites should be decided after considering aeronautical, meteorological and climatological factors such as long runways, swamps and other fog-prone areas.

4.3.2 Instrumented systems

Note.— Since accuracy can vary from one instrument design to another, performance characteristics are to be checked before selecting an instrument for assessing runway visual range.. The calibration of a forward-scatter meter has to be traceable and verifiable to a transmissometer standard, the accuracy of which has been verified over the intended operational range. Guidance on the use of transmissometers and forward-scatter meters in instrumented runway visual range systems is given in the Manual of Runway Visual Range Observing and Reporting Practices (Doc 9328).

- 4.3.2.1 Instrumented systems based on transmissometers or forward-scatter meters shall be used to assess runway visual range on runways intended for Category II and III instrument approach and landing operations.
- 4.3.2.2 Instrumented systems based on transmissometers or forward-scatter meters shall be used to assess runway visual range on runways intended for Category I instrument approach and landing operations.
- 4.3.3 Display
- 4.3.3.1 Where runway visual range is determined by instrumented systems, one display or more, if required, shall be located in the meteorological station with corresponding displays in the appropriate air traffic services units. The displays in the meteorological station and in the air traffic services units shall be related to the same sensors, and where separate sensors are required as specified in 4.3.1.2, the displays shall be clearly marked to identify the runway and section of runway monitored by each sensor.
- 4.3.3.2 (Reserved).
- 4.3.4 Averaging
- 4.3.4.1 Where instrumented systems are used for the assessment of runway visual range, their output shall be updated at least every 60 seconds to permit the provision of current, representative values. The averaging period for runway visual range values shall be:
 - a) 1 minute for local routine and special reports and for runway visual range displays in air traffic services units; and
 - b) 10 minutes for METAR and SPECI, except that when the 10-minute period immediately preceding the observation includes a marked discontinuity in

- runway visual range values, only those values occurring after the discontinuity shall be used for obtaining mean values.
- c) Note.— A marked discontinuity occurs when there is an abrupt and sustained change in runway visual range, lasting at least 2 minutes, which reaches or passes through the values 800, 550, 300 and 175 m.).
- 4.3.5 Runway light intensity
- 4.3.5.1 When instrumented systems are used for the assessment of runway visual range, computations shall be made separately for each available runway. For local routine and special reports, the light intensity to be used for the computation shall be:
 - a) for a runway with the lights switched on and the light intensity of more than 3 per cent of the maximum light intensity available the light intensity actually in use on that runway;
 - b) for a runway with the lights switched on and the light intensity of 3 per cent or less of the maximum light intensity available, the optimum light intensity that would be appropriate for operational use in the prevailing conditions; and
 - c) for a runway with lights switched off (or at the lowest setting pending the resumption of operations), the optimum light intensity that would be appropriate for operational use in the prevailing conditions.
- 4.3.5.2 In METAR and SPECI, the runway visual range shall be based on the maximum light intensity available on the runway.
 - Note.— Guidance on the conversion of instrumented readings into runway visual range is given at Attachment D.
- 4.3.6 Reporting
- 4.3.6.1 In local routine reports, local special reports, METAR and SPECI, the runway visual range shall be reported in steps of 25 m when the runway visual range is less than 400 m; in steps of 50 m when it is between 400 m and 800 m; and in steps of 100 m when the runway visual range is more than 800 m. Any observed value which does not fit the reporting scale in use shall be rounded down to the nearest lower step in the scale.
- 4.3.6.2 Fifty metres shall be considered the lower limit and 2 000 metres the upper limit for runway visual range. Outside of these limits, local routine reports, local special reports, METAR and SPECI shall merely indicate that the runway visual range is less than 50 m or more than 2 000 m.
- 4.3.6.3 In local routine reports, local special reports, METAR and SPECI:
 - a) when runway visual range is above the maximum value that can be determined by the system in use, it shall be reported using the abbreviation "ABV" in local routine and special reports and the abbreviation "P" in METAR and SPECI, followed by the maximum value that can be determined by the system; and

- b) when the runway visual range is below the minimum value that can be determined by the system in use, it shall be reported using the abbreviation "BLW" in local routine and special reports and the abbreviation "M" in METAR and SPECI, followed by the minimum value that can be determined by the system.
- 4.3.6.4 In local routine and special reports:
 - a) the units of measurement used shall be included;
 - b) if runway visual range is observed from only one location along the runway, i.e. the touchdown zone, it shall be included without any indication of location;
 - c) if the runway visual range is observed from more than one location along the runway, the value representative of the touchdown zone shall be reported first, followed by the values representative of the mid-point and stop-end and the locations for which these values are representative shall be indicated; and
 - d) when there is more than one runway in use, the available runway visual range values for each runway shall be reported and the runways to which the values refer shall be indicated.

4.3.6.5 In METAR and SPECI:

- a) only the value representative of the touchdown zone shall be reported and no indication of location on the runway shall be included; and
- b) where there is more than one runway available for landing, touchdown zone runway visual range values shall be included for all such runways, up to a maximum of four, and the runways to which the values refer shall be indicated.
- 4.3.6.6 In METAR and SPECI when instrumented systems are used for the assessment of runway visual range, the variations in runway visual range during the 10-minute period immediately preceding the observation shall be included if the runway visual range values during the 10-minute period have shown a distinct tendency, such that the mean during the first 5 minutes varies by 100 m or more from the mean during the second 5 minutes of the period. When the variation of the runway visual range values shows an upward or downward tendency, this shall be indicated by the abbreviation "U" or "D", respectively. In circumstances when actual fluctuations during the 10-minute period show no distinct tendency, this shall be indicated using the abbreviation "N". When indications of tendency are not available, no abbreviations shall be included;

4.4 Present weather

- 4.4.1 Siting
- 4.4.1.1 When instrumented systems are used for observing present weather phenomena listed under 4.4.2.3 and 4.4.2.4 representative information shall be obtained by the use of sensors appropriately sited.
- 4.4.2 Reporting

4.4.2.1	In local routine and special reports, observed present weather phenomena shall be reported in terms of type and characteristics and qualified with respect to intensity, as appropriate.
4.4.2.2	In METAR and SPECI, observed present weather phenomena shall be reported in terms of type and characteristics and qualified with respect to intensity or proximity to the aerodrome, as appropriate.

4.4.2.3 ing ive

to the aerodrome, as appropriate.		or promining
	pecial reports, METAR and SPECI, to domena shall be reported, using the ia, as appropriate:	_
a) Precipitation		
Drizzle		DZ
Rain		RA
Hail		GR
— Reported when dian more.	neter of largest hailstones is 5 mm or	
Small hail		GS
— Reported when dian 5 mm;	neter of largest hailstones is less than	
b) Obscurations (hydromete	ors)	
Fog		FG
except whe	hen visibility is less than 1 000 m, en qualified by "MI", "BC", "PR" or 4.4.2.6 and 4.4.2.7).	
Mist		BR
— Reported when visibility is 5000 m;	at least 1 000 m but not more than	
c) Obscurations (lithometeo	rs)	
predominantly of lithon	d be used only when the obscuration c neteors and the visibility is 5 000 m or y "DR" (see 4.4.2.6) and volcanic ash	r less except
Sand		SA
Dust (widespre	ead)	DU
Haze		HZ
Smoke		FU
Volcanic ash		VA
d) Other phenomena		
	rls (dust devils)	PO

Squall

SQ

Funnel cloud (tornado or waterspout) FC

Duststorm DS

- 4.4.2.4 In automated local routine reports, local special reports, METAR and SPECI, in addition to the precipitation types listed under 4.4.2.3 a), the abbreviation UP shall be used for unidentified precipitation when the type of precipitation cannot be identified by the automatic observing system.
- 4.4.2.5 In local routine reports, local special reports, METAR and SPECI, the following characteristics of present weather phenomena, as necessary, shall be reported, using their respective abbreviations and relevant criteria, as appropriate:

Thunderstorm TS

-Used to report a thunderstorm with precipitation in accordance with the templates shown in Tables A3-1 and A3-2. When thunder is heard or lightning is detected at the aerodrome during the 10-minute period preceding the time of observation but no precipitation is observed at the aerodrome, the abbreviation "TS" should be used without qualification.

Note.— At aerodromes with human observers, lightning detection equipment may supplement human observations. For aerodromes with automatic observing systems, guidance on the use of lightning detection equipment intended for thunderstorm reporting is given in the Manual on Automatic Meteorological Observing Systems at Aerodromes (Doc 9837).

4.4.2.6 In local routine reports, local special reports, METAR and SPECI, the following characteristics of present weather phenomena, as necessary, shall be reported, using their respective abbreviations and relevant criteria, as appropriate:

Shower SH

Used to report showers in accordance with the templates shown in Tables A3-1 and A3-2. Showers observed in the vicinity of the aerodrome (see 4.4.2.7) should be reported as "VCSH" without qualification regarding type or intensity of precipitation.

Blowing BL

— Used in accordance with the templates shown in Tables A3-1 and A3-2 with types of present weather phenomena raised by the wind to a height of 2 m (6 ft) or more above the ground.

Low drifting DR

— Used in accordance with the templates shown in Tables A3-1 and A3-2 with types of present weather phenomena raised by the wind to less than 2 m (6 ft) above ground level.

Shallow MI

— Less than 2 m (6 ft) above ground level.

Patches BC

— Fog patches randomly covering the aerodrome.

Partial PR

- A substantial part of the aerodrome covered by fog while the remainder is clear.
- 4.4.2.7 In automated local routine reports, local special reports, METAR and SPECI when showers (SH) referred to in 4.4.2.6 cannot be determined based upon a method that takes account of the presence of convective cloud, the precipitation shall not be characterised by SH.
- 4.4.2.8 In local routine reports, local special reports, METAR and SPECI, the relevant intensity or, as appropriate, the proximity to the aerodrome of the reported present weather phenomena shall be indicated as follows:

	(local routine	and	special	(METAR and SPECI)
	reports)			
Light	FBL			_
Moderate	MOD			(no indication)
Heavy	HVY			+

Used with types of present weather phenomena in accordance with the templates shown in Tables A3-1 and A3-2. Light intensity should be indicated only for precipitation.

Vicinity

- Between approximately 8 and 16 km of the aerodrome reference point and used only in METAR and SPECI with present weather in accordance with the template shown in Table A3-2 when not reported under 4.4.2.5 and 4.4.2.6.
- 4.4.2.9 In local routine reports, local special reports, METAR and SPECI:
 - a) one or more, up to a maximum of three, of the present weather abbreviations given in 4.4.2.3 and 4.4.2.4 shall be used, as necessary, together with an indication, where appropriate, of the characteristics given in 4.4.2.5 and 4.4.2.6 and intensity or proximity to the aerodrome given in 4.4.2.8, so as to convey a complete description of the present weather of significance to flight operations;

- b) the indication of intensity or proximity, as appropriate, shall be reported first followed respectively by the characteristics and the type of weather phenomena; and
- c) where two different types of weather are observed, they shall be reported in two separate groups, where the intensity or proximity indicator refers to the weather phenomenon which follows the indicator. However, different types of precipitation occurring at the time of observation shall be reported as one single group with the dominant type of precipitation reported first and preceded by only one intensity qualifier which refers to the intensity of the total precipitation.
- 4.4.2.10 In automated local routine and special reports and METAR and SPECI, the present weather shall be replaced by "//" when the present weather cannot be observed by the automatic observing system due to a temporary failure of the system/sensor.

4.5 Clouds

- 4.5.1 Siting
- 4.5.1.1 When instrumented systems are used for the measurement of the cloud amount and the height of cloud base, representative observations shall be obtained by the use of sensors appropriately sited. For local routine and special reports, in the case of aerodromes with precision approach runways, sensors for cloud amount and height of cloud base should be sited to give the best practicable indications of the cloud amount and height of cloud base at the threshold of the runway in use. For that purpose, a sensor should be installed at a distance of less than 1 200 m (4 000 ft) before the landing threshold.
- 4.5.2 Display
- 4.5.2.1 When automated equipment is used for the measurement of the height of cloud base, height of cloud base display(s) shall be located in the meteorological station with corresponding display(s) in the appropriate air traffic services units. The displays in the meteorological station and in the air traffic services units shall relate to the same sensor, and where separate sensors are required as specified in 4.5.1, the displays shall clearly identify the area monitored by each sensor.
- 4.5.3 Reference level
- 4.5.3.1 (Reserved)
- 4.5.4 Reporting
- 4.5.4.1 In local routine reports, local special reports, METAR and SPECI, the height of cloud base shall be reported in steps of 30 m (100 ft) up to 3 000 m (10 000 ft).
- 4.5.4.2 At aerodromes where low-visibility procedures are established for approach and landing, as agreed between the meteorological authority and the ATS authority, in local routine and special reports the height of cloud base shall be reported in steps of 15 m (50 ft) up to and including 90 m (300 ft) and in steps of 30 m (100 ft) between 90 m (300 ft) and 3 000 m (10 000 ft), and the vertical visibility in steps of 15 m (50 ft) up to and including 90 m (300 ft) and in steps of 30 m (100 ft) between 90 m (300 ft) and 600 m (2 000 ft).

- 4.5.4.3 In local routine, local special reports, METAR and SPECI:
 - a) cloud amount shall be reported using the abbreviations "FEW" (1 to 2 oktas), "SCT" (3 to 4 oktas), "BKN" (5 to 7 oktas) or "OVC" (8 oktas);
 - b) cumulonimbus clouds and towering cumulus clouds shall be indicated as "CB" and "TCU", respectively;
 - c) the vertical visibility shall be reported in steps of 30 m (100 ft) up to 600 m (2 000 ft);
 - d) if there are no clouds of operational significance and no restriction on vertical visibility and the abbreviation "CAVOK" is not appropriate, the abbreviation "NSC" shall be used;
 - e) when several layers or masses of cloud of operational significance are observed, their amount and height of cloud base shall be reported in increasing order of the height of cloud base, and in accordance with the following criteria:
 - 2) the lowest layer or mass, regardless of amount to be reported as FEW, SCT, BKN or OVC as appropriate;
 - 3) the next layer or mass, covering more than 2/8 to be reported as SCT, BKN or OVC as appropriate;
 - 4) the next higher layer or mass, covering more than 4/8 to be reported as BKN or OVC as appropriate; and
 - 5) cumulonimbus and/or towering cumulus clouds, whenever observed and not reported in 1) to 3);
 - a) when the cloud base is diffuse or ragged or fluctuating rapidly, the minimum height of cloud base, or cloud fragments, shall be reported; and
 - b) when an individual layer (mass) of cloud is composed of cumulonimbus and towering cumulus clouds with a common cloud base, the type of cloud shall be reported as cumulonimbus only.
 - c) Note.— Towering cumulus indicates cumulus congestus clouds of great vertical extent.
- 4.5.4.4 Any observed value in 4.5.4.1, 4.5.4.2 and 4.5.4.3 c) which does not fit the reporting scale in use shall be rounded down to the nearest lower step in the scale.
- 4.5.4.5 In local routine and special reports:
 - a) the units of measurement used for the height of cloud base and vertical visibility shall be indicated; and
 - b) when there is more than one runway in use and the heights of cloud bases are observed by instruments for these runways, the available heights of cloud bases for each runway shall be reported and the runways to which the values refer shall be indicated.
- 4.5.4.6 In automated local routine reports, local special reports, METAR and SPECI:
 - a) when the cloud type cannot be observed by the automatic observing system, the cloud type in each cloud group shall be replaced by "///";

- b) when no clouds are detected by the automatic observing system, it shall be indicated by using the abbreviation "NCD"; and
- c) when cumulonimbus clouds or towering cumulus clouds are detected by the automatic observing system and/or the cloud amount and the height of cloud base cannot be observed, the cloud amount and/or the height of cloud base shall be replaced by "///".
- d) the vertical visibility shall be replaced by "///" when the sky is obscured and the value of the vertical visibility cannot be determined by the automatic observing system due to a temporary failure of the system/sensor.

4.6 Air temperature and dew-point temperature

4.6.1 Display

4.6.1.1 When automated equipment is used for the measurement of air temperature and dew-point temperature, air temperature and dew-point temperature displays shall be located in the meteorological station with corresponding displays in the appropriate air traffic services units. The displays in the meteorological station and in the air traffic services units shall relate to the same sensors.

4.6.2 Reporting

- 4.6.2.1 In local routine reports, local special reports, METAR and SPECI, the air temperature and the dew-point temperature shall be reported in steps of whole degrees Celsius. Any observed value which does not fit the reporting scale in use shall be rounded to the nearest whole degree Celsius, with observed values involving 0.5° rounded up to the next higher whole degree Celsius.
- 4.6.2.2 In local routine reports, local special reports, METAR and SPECI, a temperature below 0°C shall be identified.

4.7 **Atmospheric pressure**

4.7.1 Display

When automated equipment is used for the measurement of atmospheric pressure, QNH and, if required in accordance with 4.7.3.2 b), QFE displays relating to the barometer shall be located in the meteorological station with corresponding displays in the appropriate air traffic services units. When QFE values are displayed for more than one runway, as specified in 4.7.3.2 d), the displays shall be clearly marked to identify the runway to which the QFE value displayed refers.

4.7.2 Reference level

The reference level for the computation of QFE shall be the aerodrome elevation. For non-precision approach runways, the thresholds of which are 2 m (7 ft) or more below the aerodrome elevation, and for precision approach runways, the QFE, if required, should refer to the relevant threshold elevation.

4.7.3 Reporting

- 4.7.3.1 For local routine reports, local special reports, METAR and SPECI, QNH and QFE shall be computed in tenths of hectopascals and reported therein in steps of whole hectopascals, using four digits. Any observed value which does not fit the reporting scale in use shall be rounded down to the nearest lower whole hectopascal.
- 4.7.3.2 In local routine and special reports:
 - a) QNH shall be included;
 - b) QFE shall be included if required by users or, as agreed between the meteorological authority, the ATS authority and the operators concerned, on a regular basis;
 - c) the units of measurement used for QNH and QFE values shall be included; and
 - d) if QFE values are required for more than one runway, the required QFE values for each runway shall be reported and the runways to which the values refer shall be indicated.
- 4.7.3.3 In METAR and SPECI, only QNH values shall be included.
- 4.8 **Supplementary information**
- 4.8.1 Reporting
- 4.8.1.1 In local routine reports, local special reports, METAR and SPECI, the following recent weather phenomena, i.e. weather phenomena observed at the aerodrome during the period since the last issued routine report or last hour, whichever is the shorter, but not at the time of observation, shall be reported, up to a maximum of three groups, in accordance with the templates shown in Tables A3-1 and A3-2, in the supplementary information:
 - a) -moderate or heavy precipitation (including showers thereof)
 - b) -duststorm
 - c) -thunderstorm
 - d) -funnel cloud (tornado or water spout)
 - e) -volcanic ash

Note.— The MET Service Provider, in consultation with users, may agree not to provide recent weather information where SPECI are issued.

4.8.1.2 In local routine and special reports, the following significant meteorological conditions, or combinations thereof, shall be reported in supplementary information:

a) --cumulonimbus clouds CB
b) --thunderstorm TS
c) --moderate or severe turbulence MOD TURB, SEV TURB
d) --wind shear WS
e) --hail GR

f) --severe squall line SEV SQL

g) --moderate or severe icing MOD ICE, SEV ICE

h) --severe mountain waves SEV MTW

i) --duststorm DSj) --funnel cloud (tornado or water spout) FC

The location of the condition shall be indicated. Where necessary, additional information should be included using abbreviated plain language.

4.8.1.3 In automated local routine, local special reports and METAR and SPECI, in addition to the recent weather phenomena listed under 4.8.1.1, recent unknown precipitation shall be reported in accordance with the template shown in Table A3-2 when the type of precipitation cannot be identified by the automatic observing system.

Note.— The meteorological authority, in consultation with users, may agree not to provide recent weather information where SPECI are issued.

4.8.1.4 In METAR and SPECI, where local circumstances so warrant, information on wind shear shall be added.

Note.— The local circumstances referred to in 4.8.1.4 include, but are not necessarily limited to, wind shear of a non-transitory nature such as might be associated with low-level temperature inversions or local topography.

4.8.1.5 Table A3-1: Template for the local routine (MET REPORT) and local special (SPECIAL) reports

Key: M = inclusion mandatory, part of every message;

C = inclusion conditional, dependent on meteorological conditions;

O = inclusion optional.

Note 1.— The ranges and resolutions for the numerical elements included in the local routine and special reports are shown in Table A3-4 of this appendix.

Note 2.— The explanations for the abbreviations can be found in the Procedures for Air Navigation Services — ICAO Abbreviations and Codes (PANS-ABC, Doc 8400).

Element as specified in Chapter 4	Detailed content	Template(s)	Examples
Identification of the type of report (M)	Type of report	MET REPORT or SPECIAL	MET REPORT SPECIAL
Location indicator (M)	ICAO location indicator	nnnn	YUDO ¹
Time of the observation (M)	Day and actual time of the observation in UTC	nnnnnZ	221630Z
Identification of an automated report (C)	Automated report identifier (C)	AUTO	AUTO
Surface wind (M)	Name of the element (M)	WIND	WIND 240/4MPS (WIND 240/8KT)
	Runway (O) ²	RWY nn[L] or RWY nn[C] or RWY nn[R]	
	Runway section (O) ³	TDZ	WIND VRB1MPS WIND CALM (WIND
	Wind direction (M)	nnn/ VRB BTN nnn/ AND nnn/ C A L M or VRB	VRB2KT) WIND VRB BTN 350/ AND 050/1MPS (WIND VRB BTN 350/ AND 050/2KT)
	Wind speed (M)	[ABV]n[n][n]MPS (or [ABV]n[n]KT)	WIND 270/ABV49MPS (WIND 270/ABV99KT) WIND 120/3MPS MAX9 MNM2 (WIND 120/6KT MAX18 MNM4)
	Significant speed variations (C) ⁴	MAX[ABV]nn[n] MNMn[n]	WIND 020/5MPS VRB BTN 350/ AND 070/ (WIND 020/10KT VRB BTN 350/ AND 070/)
	Significant directional variations (C) ⁵	VRB BTN nnn/ AND — nnn/	WIND RWY 14R MID 140/6MPS (WIND RWY 14R MID 140/12KT)
	Runway section (O) ³	MID	
	Wind direction (O) ³	nnn/ VRB BTN nnn/ AND nnn/ C A L M or VRB	_
	Wind speed (O) ³	[ABV]n[n][n]MPS (or [ABV]n[n]KT)	
	Significant speed variations (C) ⁴	MAX[ABV]nn[n] MNMn[n]	
	Significant directional	VRB BTN	
	variations (C) ⁵	nnn/ AND — nnn/	
	Runway section (O) ³	END	WIND RWY 27 TDZ 240/8MPS MAX14 MNM5
	Wind direction (O) ³	nnn/ VRB BTN nnn/ AND nnn/ C A L M or VRB	-END 250/7MPS (WIND RWY 27 TDZ 240/16KT MAX28 MNM10 END 250/14KT)
	Wind speed (O) ³	[ABV]n[n][n]MPS (or [ABV]n[n]KT)	

Element as specified in Chapter 4	Detailed content	Template(s)	Е	xamples
	Significant speed variations (C) ⁴	MAX[ABV]nn[n] MNMn[n]		
	Significant directional variations (C) ⁵	VRB BTN nnn/ AND — nnn/		
Visibility (M)	Name of the element (M)	VIS C A		TIS 350M CAVOK VIS 7KM TIS 10KM
	Runway (O) ²	RWY nn[L] or RWY nn[C] or RWY nn[R]	V	TIS RWY 09 TDZ 800M END 1200M
	Runway section (O) ³	TDZ		
	Visibility (M)	[n][n]M or n[n]KM		
	Runway section (O) ³	MID	v	TIS RWY 18C TDZ 6KM RWY 27 TDZ 4000M
	Visibility (O) ³	[n][n]M or n[n]KM		
	Runway section (O) ³	END		
	Visibility (O) ³	[n][n][n]M or n[n]KM		
Runway visual range (C) ⁶	Name of the element (M)	RVR	R	VR RWY 32 400M RVR RWY 20 1600M
	Runway (C) ⁷	RWY nn[L] or RWY nn[C] or RWY nn[R]		
	Runway section (C) ⁸	TDZ		RVR RWY 10L BLW 50M RVR RWY 14 ABV 2000M RVR RWY 10 BLW 150M RVR RWY
	RVR (M)	[ABV or BLW] nn[n][n]M	1:	2 ABV 1200M VR RWY 12 TDZ 1100M MID ABV 1400M
	Runway section (C) ⁸	MID		VR RWY 16 TDZ 600M MID 500M END
	RVR (C) ⁸	[ABV or BLW] nn[n][n]M	4	00M RVR RWY 26 500M RWY 20 800M
	Runway section (C) ⁸	END		
	RVR (C) ⁸	[ABV or BLW] nn[n][n]M		
Present weather	Intensity of present weather			
$(C)^{9}, ^{10}$	(C) ⁹	MOD or HVY		
	Characteristics and type of present weather (C) ⁹ ,11	DZ or RA or SN or SG or PL or DS or SS SA or DU or HZ or FU or VA or SQ or FUDZ or FUD	H F H	MOD RA HZ HVY TSRA VA FBL SN MIFG IVY TSRASN FBL SNRA BL DZ FG IVY SHSN BLSN IVY TSUP

Element as specified in Chapter 4	Detailed content	Template(s)				Examples
Cloud (M) ¹⁴	Name of the element (M)	CLD				
Croud (III)	Runway (O) ²	RWY nn[]	L] or RWY nn[C	or RWY nn[R]	CLD NGC	
	Cloud amount (M) or vertical visibility (O) ⁹	FEW or SCT or BKN or OVC or				CLD NSC CLD SCT 300M OVC 600M (CLD SCT 1000FT OVC 2000FT) CLD OBSC VER VIS 150M (CLD OBSC VER VIS 500FT)
	Cloud type $(C)^9$ Height of cloud base <i>or</i> the value of vertical visibility $(C)^9$	CB or TCU or ///12 n[n][n][n] M (or n[n[[n][n]	[VER VIS n[n][n]M (or VER VIS			CLD BKN TCU 270M (CLD BKN TCU 900FT) CLD RWY 08R BKN 60M RWY 26 BKN 90M (CLD RWY 08R BKN 200FT RWY 26 BKN 300FT) CLD /// CB ///M (CLD /// CB ///FT)
		FT) or ///M (or ///FT) ¹²	n[n][n][n]FT)] or VER VIS ///M (or VER VIS ///FT)12			CLD /// CB 400M (CLD /// CB 1200FT) CLD NCD
	Name of the element (M)	Т				T17
Air temperature (M)	Air temperature (M)	[MS]nn				TMS08
Dew-point	Name of the element (M)	DP				DP15
temperature (M)	Dew-point temperature (M)	[MS]nn				DPMS18
Pressure values (M)	Name of the element (M)	QNH				QNH 0995HPA QNH 1009HPA
	QNH (M)	nnnnHPA			ONH 1022HPA QFE 1001HPA ONH 0987HPA QFE RWY 18 0956HPA RWY 24 0955HPA	
	Name of the element (O)	QFE				
	QFE (O)		[RWY nn[L] or l	C] or RWY nn[R]] RWY nn[C] or RW		
Supplementary information (C) ⁹	Significant meteorological phenomena (C) ⁹	CB or TS or MOD TURB or SEV TURB or WS or GR or SEV SQL or MOD ICE or SEV ICE or FZDZ or FZRA or SEV MTW or SS or DS or BLSN or FC ¹⁵			r FZDZ	FC IN APCH WS IN APCH 60M: WIND 360/13MPS WS RWY 12
	Location of the phenomena IN APCH [n[n][n][n]M-WIND nnn/n[n]MPS] or (C)9 IN CLIMB-OUT [n[n][n][n]M-WIND nnn/n[n]MPS (IN APCH [n[n][n][n]FT-WIND nnn/n[n]KT] or IN CLIMB-OUT [n[n][n][n]FT-WIND nnn/n[n]KT or			n]MPS]	REFZRA CB IN CLIMB-OUT RETSRA	
RWY nn[L] or RWY nn[C] or RWY nn[R] Recent weather (C)9, 10 REFZDZ or REFZRA or REDZ or RE[SH]RA or REASN or RE[SH]SN or RESG or RESHGR or RESHGS or REBLSN or RESS or REDS or RETSRA or RETSSN or RETSGR or RETSGS or REFZ or REFZUP12 or REFZUP12 or RETSUP12 or RESHUP12 or REFZ			R or GS or or			
Trend forecast (O) ¹⁶						
	Change indicator (M) ¹⁷	NOSIG	BECMG or TEM	MPO		TREND NOSIG TREND BECMG FEW 600M (TREND BECMG FEW 2000FT)
	Period of change (C) ⁹		FMnnnn <i>and/or</i> or ATnnnn	TLnnnn		TREND TEMPO 250/10 MBC MAY25 (TREND
	Wind (C) ⁹		nnn/[ABV]n[n][[MAX[ABV]nn [MAX[ABV]nn	[n]] (or nnn/[ABV	TREND TEMPO 250/18 MPS MAX25 (TREND TEMPO 250/36KT MAX50)	

Element as specified in Chapter 4	Detailed content	Template(s)	Examples
	Visibility (C) ⁹	VIS n[n][n][n]M	O TREND BECMG AT1800 VIS 10KM NSW TREND BECMG TL1700 VIS 800M FG TREND BECMG FM1030 TL1130 CAVOK
	Weather phenomenon: intensity (C) ⁹ Weather phenomenon: characteristics and type (C) ⁹ , 10, 11	FBL or MOD or HVY DZ or RA FG or or SN or BR or SA SG or PL or DU or or DS or FZDZ or FZDZ or SHGR or SHGS or SHRA or SHSN or SHSN or TSGR or	TREND TEMPO TL1200 VIS 600M BECMG AT1230 VIS 8KM NSW CLD NSC TREND TEMPO FM0300 TL0430 MOD FZRA TREND BECMG FM1900 VIS 500M HVY SNRA TREND BECMG FM1100 MOD SN TEMPO FM1130 BLSN
	Name of the element (C) ⁹ Cloud amount and vertical visibility (C) ⁹ ,14 Cloud type (C) ⁹ ,14 Height of cloud base <i>or</i> the value of vertical visibility (C) ⁹ ,14	DRSN or FZFG or MIFG or PRFG	TREND BECMG AT1130 CLD OVC 300M (TREND BECMG AT1130 CLD OVC 1000FT) TREND TEMPO TL1530 HVY SHRA CLD BKN CB 360M (TREND TEMPO TL1530 HVY SHRA CLD BKN CB 1200FT)

Notes.-

- Fictitious location.
- 2. 3. Optional values for one or more runways.
- Optional values for one or more sections of the runway.
- To be included in accordance with 4.1.5.2 c).
- To be included in accordance with 4.1.5.2 b) 1).
- To be included if visibility or runway visual range < 1 500 m.
- To be included in accordance with 4.3.6.4 d).
- 7. 8. To be included in accordance with 4.3.6.4 c).
- To be included whenever applicable.
- 10. One or more, up to a maximum of three groups, in accordance with 4.4.2.8 a), 4.8.1.1 and Appendix 5, 2.2.4.3.
- Precipitation types listed under 4.4.2.3 a) may be combined in accordance with 4.4.2.8 c) and Appendix 5, 2.2.4.1. Only moderate or heavy precipitation to be indicated in trend forecasts in accordance with Appendix 5, 2.2.4.1.
- For automated reports only.
- 13. Heavy used to indicate tornado or waterspout; moderate used to indicate funnel cloud not reaching the ground.
- Up to four cloud layers in accordance with 4.5.4.3 e).
- Abbreviated plain language may be used in accordance with 4.8.1.2.
- To be included in accordance with Chapter 6, 6.3.2.
- Number of change indicators to be kept to a minimum in accordance with Appendix 5, 2.2.1, normally not exceeding three

Table A3-2: Template for METAR and SPECI

Key: M = inclusion mandatory, part of every message;

C = inclusion conditional, dependent on meteorological conditions or method of observation;

O = inclusion optional.

Note 1.— The ranges and resolutions for the numerical elements included in METAR and SPECI are shown in Table A3-5 of this appendix.

Note 2.— The explanations for the abbreviations can be found in the Procedures for Air Navigation Services — ICAO Abbreviations and Codes (PANS-ABC, Doc 8400).

Element as specified in Chapter 4	Detailed content	Template(s)		Examples
Identification of the type of report (M)	Type of report (M)	METAR, METAR COR, SPEC	CI or SPECI COR	METAR METAR COR SPECI
Location indicator (M)	ICAO location indicator (M)	nnnn		YUDO ¹
Time of the observation (M)	Day and actual time of the observation in UTC (M)	nnnnnnZ		221630Z
Identification of an automated or missing report (C) ²	Automated <i>or</i> missing report identifier (C)	AUTO or NIL		AUTO NIL
END OF METAR IF	THE REPORT IS MISSING.			
Surface wind (M)	Wind direction (M)	nnn	VRB	24004MPSVRB01MPS (24008KT)
	Wind speed (M)	[P]nn[n]		(VRB02KT) 19006MPS (19012KT) 00000MPS (00000KT) 140P149MPS (140P99KT) 12003G09MPS (12006G18KT) 24008G14MPS (24016G28KT) 02005MPS 350V070 (02010KT 350V070)
	Significant speed variations	G[P]nn[n]		
	Units of measurement (M)	MPS (or KT)		
	Significant directional variations (C) ⁴	nnnVnnn		
Visibility (M)	Prevailing <i>or</i> minimum visibility (M) ⁵	nnnn	CA	V O K 0350 CAVOK 7000 9999 0800
	Minimum visibility and direction of the minimum visibility (C)6 $nnnn[N]$ or $nnnn[NE]$ or $nnnn[SW]$ or $nnnn[W]$ or $nnnn[W]$		2000 1200NW 6000 2800E 6000 2800	
Runway visual range	Name of the element (M)	R		R32/0400
(C) ⁷	Runway (M)	nn[L]/or nn[C]/ or nn[R]/		R12R/1700 R10/M0050 R14L/P2000
	Runway visual range (M)	[P or M]nnnn		R16L/0650 R16C/0500 R16R/0450 R17L/0450

Element as specified in Chapter 4	Detailed content	Template(s)]	Examples
	Runway visual range past tendency (C)8	U, D or N				R12/1100U R26/0550N R20/0800D R 12/0700
Present weather (C)2, 9	Intensity <i>or</i> proximity of present weather (C) ¹⁰	- or +		VC		
	Characteristics and type of present weather (M) ¹¹	FZDZ or FZRA or FZUP12 or FC13 or SHGR or SHGS or SHRA or SHSN or SHUP12or TSGR or TSGS or TSRA or TSSN or TSUP12 or	HZ or FU or VA or SQ or PO or TS or BCFG or BLDU or	FG or PO or FC or DS or SS or TS or SH or BLSN or BLSA or BLDU or VA		RA HZ VCFG +TSRA FG VCSH +DZ VA VCTS -SN MIFG VCBLSA +TSRASN -SNRA DZ FG +SHSN BLSN UP FZUP TSUP FZUP
Cloud (M) ¹⁴	Cloud amount and height of cloud base <i>or</i> vertical visibility (M)	FEWnnn or SCTnnn or BKNnnn or OVCnnn or FEW/// ¹² or SCT/// ¹² or BKN/// ¹² or OVC/// ¹² or //nnn/ ¹² or////// ¹ 2	VVnnn <i>or</i> VV/// ¹²	NSC or NCD12		FEW015 W005 OVC030 VV/// NSC SCT010 OVC020 BKN/// ///015
	Cloud type (C) ²	CB <i>or</i> TCU <i>or</i> /// ¹²		_		BKN009TCU NCD SCT008 BKN025CB BKN025/// //////CB
Air and dew-point temperature (M)	Air and dew-point temperature (M)	[M]nn/[M]nn				17/10 02/M08 M01/M10
Pressure values (M)	Name of the element (M)	Q				Q0995
	QNH (M)	nnnn	Q1009 Q1022 Q0987			
Supplementary information (C)	Recent weather (C) ² , ⁹	RERASN or RE RESHGS or REI RETSSN or REI REVA or REPL	[SH]SN or RESS SGR or RESS or REUP ¹² or	Z or RE[SH]RA or SG or RESHGR or S or REDS or RETS GGS or RETS or RE r REFZUP ¹² or	SRA or EFC or	REFZRA RETSRA WS R03 WS ALL RWY WS R18C
	Wind shear (C) ²	WS Rnn[L] or W RWY	/S Rnn[C] or \	WS Rnn[R] or WS	ALL	W15/S2 W12/H75

Trend forecast (O) ¹⁶	Change indicator (M) ¹⁷	NOSIG	BECMG or T	ЕМРО			NOSIG BECMG FEW020
	Period of change (C) ²	FMnnnn <i>and/or</i> TLnnnn <i>or</i> ATnnnn					
	Wind (C) ²		nnn[P]nn[n][C nnn[P]nn[G[P	G[P]nn[n]]MPS]nn]KT)	(or		TEMPO 25018G25MPS (TEMPO 25036G50KT)
	Prevailing visibility (C) ²		nnnn			C A V O K	BECMG FM1030 TL1130 CAVOK BECMG TL1700 0800 FG BECMG AT1800 9000 NSW BECMG FM1900 0500 +SNRA BECMG FM1100 SN TEMPO FM1130 BLSN TEMPO FM0330 TL0430 FZRA
	Weather phenomenon: intensity $(C)^{10}$	_	- or +	_	N S W		
	Weather phenomenon: characteristics and type (C) ² , 9	,	DZ or RA or SN or SG or PL or DS or SS or FZDZ or FZRA or SHGR or SHGS or SHRA or SHSN or TSGR or TSGR or TSGR or	FG or BR or SA or DU or HZ or FU or VA or SQ or PO or FC or TS or BCFG or BLDU or BLSA or BLSN or DRDU or DRSA or DRSA or DRSA or MIFG or PRFG			
	Cloud amount and height of cloud base <i>or</i> vertical visibility (C)2,14		FEWnnn or SCTnnn or BKNnnn or OVCnnn	VVnnn or VV///	NSC		TEMPO TL1200 0600 BECMG AT1200 8000 NSW NSC BECMG AT1130 OVC010
	Cloud type (C) ^{2,14}		CB or TCU	-			TEMPO TL1530 +SHRA BKN012CB

Notes.-

- 1. Fictitious location.
- 2. To be included whenever applicable.
- 3. To be included in accordance with 4.1.5.2 c).
- 4. To be included in accordance with 4.1.5.2 b) 1).
- To be included in accordance with 4.2.4.4 b).To be included in accordance with 4.2.4.4 a).
- 7. To be included if visibility or runway visual range < 1 500 m; for up to a maximum of four runways in accordance with 4.3.6.5 b).
- 8. To be included in accordance with 4.3.6.6 a).
- 9. One or more, up to a maximum of three groups, in accordance with 4.4.2.8 a), 4.8.1.1 and Appendix 5, 2.2.4.1.
- 10. To be included whenever applicable; no qualifier for *moderate* intensity in accordance with 4.4.2.7.
- Precipitation types listed under 4.4.2.3 a) may be combined in accordance with 4.4.2.8 c) and Appendix 5, 2.2.4.1.
 Only moderate or heavy precipitation to be indicated in trend forecasts in accordance with Appendix 5, 2.2.4.1.
- 12. For automated reports only.
- 13. Heavy used to indicate tornado or waterspout; moderate (no qualifier) to indicate funnel cloud not reaching the ground.
- 14. Up to four cloud layers in accordance with 4.5.4.3 e).
- 15. To be included in accordance with 4.8.1.5.
- 16. To be included in accordance with Chapter 6, 6.3.2.
- 17. Number of change indicators to be kept to a minimum in accordance with Appendix 5, 2.2.1, normally not exceeding three groups.

Table A3-3: Use of change indicators in trend forecasts <i>Change indicator</i>		Meaning					
NOSIG	_	no significant c	hanges are forecast				
BECMG		the change is forecast to	commence at nlnlnln1 UTC and be completed by n2n2n2n2 UTC				
	FMnnnn		commence at the beginning of the trend forecast period and be completed by nnnn UTC commence at nnnn UTC and be completed by the end of the trend forecast period				
	ATnnnn		occur at nnnn UTC (specified time)				
			commence at the beginning of the trend forecast period and be completed by the end of the trend forecast period; or the time is uncertain				
ТЕМРО		temporary fluctuations are forecast to	commence at n1n1n1n1 UTC and cease by n2n2n2n2 UTC				
	TLnnnn		commence at the beginning of the trend forecast period and cease by nnnn UTC				
	FMnnnn		commence at nnnn UTC and cease by the end of the trend forecast period				
			commence at the beginning of the trend forecast period and cease by the end of the trend forecast period				

Table A3-4: Ranges and resolutions for the numerical elements included in local reports

Element as specified in Chapter 4		Range	Resolution
Runway:		01 – 36	1
Wind direction: °true		010 – 360	10
Wind speed: MPS KT		1 – 99* 1 – 199*	1
Visibility: M M KM KM		0 - 750 800 - 4 900 5 - 9 10 -	50 100 1 0 (fixed value: 10 KM)
Runway Visual Range:	M M M	0 – 375 400 – 750 800 – 2 000	25 50 100
Vertical visibility: M M FT FT		0 - 75** 90 - 600 0 - 250** 300 - 2 000	15 30 50 100
Clouds: height of cloud base: M M FT F1	Γ	0 - 75** 90 - 3 000 0 - 250** 300 - 10 000	15 30 50 100
Air temperature; °C Dew-point temperature:		-80 - +60	1
QNH; QFE: hPa		0500 – 1 100	1

There is no aeronautical requirement to report surface wind speeds of 50 m/s (100 kt) or more; however, provision has been made for reporting wind speeds up to

99 m/s (199 kt) for non-aeronautical purposes, as necessary.

** Under circumstances as specified in 4.5.4.2; otherwise a resolution of 30 m (100 ft) is to be used.

Table A3-5: Ranges and resolutions for the numerical elements included in **METAR and SPECI**

Element as specified in Chapter 4	Range	Resolution
Runway: (no units)	01 – 36	1
Wind direction: °true	000 – 360	10
Wind speed: MPS KT	00 - 99* 00 - 199*	1 1
Visibility: M M M M	0000 - 0750 0800 - 4 900 5 000 - 9 000 10 000 -	50 100 1 000 0 (fixed value: 9 999)
Runway Visual Range: M M M	0000 - 0375 0400 - 0750 0800 - 2 000	25 50 100
Vertical visibility: 30's M (100's FT)	000 – 020	1
Clouds: height of cloud base: 30's M (100's FT)	000 – 100	1
Air temperature; Dew-point temperature: °C	-80 -+60	1
QNH: hPa	0850 – 1 100	1
* There is no aeronautical requirement to report surface wind speeds of	f 50 m/s (100 kt) or more; however, provision	n has been made for reporting

wind speeds up to 99 m/s (199 kt) for non-aeronautical purposes, as necessary.

Example A3-1: Routine report

a) Local routine report (same location and weather conditions as METAR):

MET REPORT YUDO 221630Z WIND 240/4MPS VIS 600M RVR RWY 12 TDZ 1000M MOD DZ FG CLD SCT 300M OVC 600M T17 DP16 QNH 1018HPA TREND BECMG TL1700 VIS 800M FG BECMG AT1800 VIS 10KM NSW

b) METAR for YUDO (Donlon/International)*:

 $\begin{tabular}{l} METAR YUDO 221630Z 24004MPS 0600 R12/1000U DZ FG SCT010 OVC020 17/16 Q1018 BECMG TL1700 0800 FG BECMG AT1800 9999 NSW \\ \end{tabular}$

Meaning of both reports:

Routine report for Donlon/International* issued on the 22nd of the month at 1630 UTC; surface wind direction 240 degrees; wind speed 4 metres per second; visibility (along the runway(s) in the local routine report; prevailing visibility in METAR) 600 metres; runway visual range representative of the touchdown zone for runway 12 is 1 000 metres and the runway visual range values have shown an upward tendency during previous 10 minutes (runway visual range tendency to be included in METAR only); and moderate drizzle and fog; scattered cloud at 300 metres; overcast at 600 metres; air temperature 17 degrees Celsius; dew-point temperature 16 degrees Celsius; QNH 1 018 hectopascals; trend during next 2 hours, visibility (along the runway(s) in the local routine report; prevailing visibility in METAR) becoming 800 metres in fog by 1700 UTC; at 1800 UTC visibility (along the runway(s) in the local routine report; prevailing visibility in METAR) becoming 10 kilometres or more and nil significant weather.

* Fictitious location

Note.— In this example, the primary units "metre per second" and "metre" were used for wind speed and height of cloud base, respectively. However, in accordance with Annex 5, the corresponding non-SI alternative units "knot" and "foot" may be used instead.

Example A3-2: Special report

Local special report (same location and weather conditions as SPECI):

SPECIAL YUDO 151115Z WIND 050/25KT MAX37 MNM10 VIS 1200M RVR RWY 05 ABV 1800M HVY TSRA CLD BKN CB 500FT T25 DP22 QNH 1018 HPA TREND TEMPO TL1200 VIS 600M BECMG AT1200 VIS 8KM NSW NSC

SPECI for YUDO (Donlon/International)*:

 $SPECI\ YUDO\ 151115Z\ 05025G37KT\ 3000\ 1200NE+TSRA\ BKN005CB\ 25/22\ Q1008\ TEMPO\ TL1200\ 0600\ BECMG\ AT1200\ 8000\ NSW\ NSC$

Meaning of both reports:

Special report for Donlon/International* issued on the 15th of the month at 1115 UTC; surface wind direction 050 degrees; wind speed 25 knots gusting between 10 and 37 knots (minimum wind speed not to be included in SPECI) visibility 1 200 metres (along the runway(s) in the local special report); prevailing visibility 3 000 metres (in SPECI) with minimum visibility 1 200 metres to north east (directional variations to be included in SPECI only); runway visual range above 1 800 metres on runway 05 (runway visual range not required in SPECI with prevailing visibility of 3 000 metres); thunderstorm with heavy rain; broken cumulonimbus cloud at 500 feet; air temperature 25 degrees Celsius; dew-point temperature 22 degrees Celsius; QNH 1 018 hectopascals; trend during next 2 hours, visibility (along the runway(s) in the local special report; prevailing visibility in SPECI) temporarily 600 metres from 1115 to 1200, becoming at 1200 UTC visibility (along the runway(s) in the local special report; prevailing visibility in SPECI) 8 kilometres, thunderstorm ceases and nil significant weather and nil significant cloud.

* Fictitious location

Note.— In this example, the non-SI alternative units "knot" and "foot" were used for wind speed and height of cloud base, respectively. However, in accordance with Annex 5, the corresponding primary units "metres per second" and "metre" may be used instead.

Example A3-3: Volcanic activity report

VOLCANIC ACTIVITY REPORT YUSB* 231500 MT TROJEEN* VOLCANO N5605 W12652 ERUPTED 231445 LARGE ASH CLOUD EXTENDING TO APPROX 30000 FEET MOVING SW

Meaning:

Volcanic activity report issued by Siby/Bistock meteorological station at 1500 UTC on the 23rd of the month. Mt. Trojeen volcano 56 degrees 5 minutes north 126 degrees 52 minutes west erupted at 1445 UTC on the 23rd; a large ash cloud was observed extending to approximately 30 000 feet and moving in a south-westerly direction.

* Fictitious location

Appendix:4 Technical Specifications Related to Aircraft Observations and Reports

(See Chapter 5 of Vol II of MOS-MET(IAN).)

1 CONTENTS OF AIR-REPORTS

- 1.1 Routine air-reports by air-ground data link
- 1.1.1 When air-ground data link is used and automatic dependent surveillance contract (ADS-C) or SSR Mode S is being applied, the elements contained in routine air-reports shall be:

Message type designator

Aircraft identification

Data block 1

Latitude

Longitude

Level

Time

Data block 2

Wind direction

Wind speed

Wind quality flag

Air temperature

Turbulence (if available)

Humidity (if available)

Note.— When ADS or SSR Mode S is being applied, the requirements of routine airreports may be met by the combination of the basic ADS/SSR Mode S data block (data block 1) and the meteorological information data block (data block 2), available from ADS or SSR Mode S reports. The ADS message format is specified in the PANS-ATM (Doc 4444), 4.11.4 and Chapter 13 and the SSR Mode S message format is specified in Annex 10, Volume III, Part I — *Digital Data Communication Systems*, Chapter 5.

- 1.1.2 When air-ground data link is used while ADS and SSR Mode S are not being applied, the elements contained in routine reports shall be:
 - a) Message type designator
 - b)
 - c) Section 1 (Position information)

- d) Aircraft identification
- e) Position or latitude and longitude
- f) Time
- g) Flight level or altitude
- h) Next position and time over
- i) Ensuing significant point

j)

- k) Section 2 (Operational information)
- 1) Estimated time of arrival
- m) Endurance

n)

- o) Section 3 (Meteorological information)
- p) Air temperature
- q) Wind direction
- r) Wind speed
- s) Turbulence
- t) Aircraft icing

Humidity (if available)

Note.—When air-ground data link is used while ADS and SSR Mode S are not being applied, the requirements of routine air-reports may be met by the controller-pilot data link communication (CPDLC) application entitled "Position report". The details of this data link application are specified in the *Manual of Air Traffic Services Data Link Applications* (Doc 9694) and in Annex 10, Volume III, Part I.

1.2 Special air-reports by air-ground data link

1.2.1 When air-ground data link is used, the elements contained in special air-reports shall be:

Message type designator

Aircraft identification

Data block 1

Latitude

Longitude

Level

Time

Data block 2

Wind direction

Wind speed

Wind quality flag

Air temperature

Turbulence (if available) Humidity (if available)

Data block 3

a) Condition prompting the issuance of a special air-report (one condition to be selected from the list presented in Table A4-2.

Note 1.— The requirements of special air-reports may be met by the data link flight information service (D-FIS) application entitled "Special air-report service". The details of this data link application are specified in Doc 9694.

Note 2.— In the case of a special air-report of pre-eruption volcanic activity, volcanic eruption or volcanic ash cloud, additional requirements are indicated in 4.2.

1.3 Special air-reports by voice communications

1.3.1 When voice communications are used, the elements contained in special air-reports shall be:

Message type designator

Section 1 (Position information)

Aircraft identification

Position or latitude and longitude

Time

Level or range of levels

Section 3 (Meteorological information)

Condition prompting the issuance of a special air-report, to be selected from the list presented in Table A4-2.

Note 1.— Air-reports are considered routine by default. The message type designator for special air-reports is specified in the PANS-ATM (Doc 4444), Appendix 1.

Note 2.— In the case of a special air-report of pre-eruption volcanic activity, volcanic eruption or volcanic ash cloud, additional requirements are indicated in 4.2.

2 CRITERIA FOR REPORTING

2.1 General

When air-ground data link is used, the wind direction, wind speed, wind quality flag, air temperature, turbulence and humidity included in air-reports shall be reported in accordance with the following criteria.

2.2 Wind direction

The wind direction shall be reported in terms degrees true, rounded to the nearest whole degree.

2.3 Wind speed

The wind speed shall be reported in metres per second or knots, rounded to the nearest 1 m/s (1 knot). The units of measurement used for the wind speed shall be indicated.

2.4 Wind quality flag

The wind quality flag shall be reported as 0 when the roll angle is less than 5 degrees and as 1 when the roll angle is 5 degrees or more.

2.5 Air temperature

The air temperature shall be reported to the nearest tenth of a degree Celsius.

2.6 Turbulence

The turbulence shall be reported in terms of the cube root of the eddy dissipation rate (EDR).

2.6.1 Routine air-reports

The turbulence shall be reported during the en-route phase of the flight and shall refer to the 15-minute period immediately preceding the observation. Both the average and peak value of turbulence, together with the time of occurrence of the peak value to the nearest minute, shall be observed. The average and peak values shall be reported in terms of the cube root of EDR. The time of occurrence of the peak value shall be reported as indicated in Table A4-2. The turbulence shall be reported during the climb-out phase for the first 10 minutes of the flight and shall refer to the 30-second period immediately preceding the observation. The peak value of turbulence shall be observed.

2.6.2 Interpretation of the turbulence report

Turbulence shall be considered:

- a) severe when the peak value of the cube root of EDR exceeds 0.7;
- b) moderate when the peak value of the cube root of EDR is above 0.4 and below or equal to 0.7;
- c) light when the peak value of the cube root of EDR is above 0.1 and below or equal to 0.4; and
- d) nil when the peak value of the cube root of EDR is below or equal to 0.1.

Note.— The EDR is an aircraft-independent measure of turbulence. However, the relationship between the EDR value and the perception of turbulence is a function of aircraft type, and the mass, altitude, configuration and airspeed of the aircraft. The EDR values given above describe the severity levels for a medium-sized transport aircraft under typical en-route conditions (i.e. altitude, airspeed and weight).

2.6.3 Special air-reports

Special air-reports on turbulence shall be made during any phase of the flight whenever the peak value of the cube root of EDR exceeds 0.4. The special air-report on turbulence shall be made with reference to the 1-minute period immediately preceding the observation. Both the average and peak value of turbulence shall be observed. The average and peak values shall be reported in terms of the cube root of EDR. Special air-reports shall be issued every minute until such time as the peak values of the cube root of EDR fall below 0.4.

2.7 **Humidity**

The humidity shall be reported as the relative humidity, rounded to the nearest whole per cent.

Note.— The ranges and resolutions for the meteorological elements included in airreports are shown in Table A4-3.

3 EXCHANGE OF AIR-REPORTS

3.1 Responsibilities of the meteorological watch offices

- 3.1.1 The meteorological watch office shall transmit without delay the special air-reports received by voice communications to the WAFCs and the centres designated by regional air navigation agreement for the operation of aeronautical fixed service Internet-based services.
- 3.1.2 The meteorological watch office shall transmit without delay special air-reports of pre-eruption volcanic activity, a volcanic eruption or volcanic ash cloud received to the associated VAACs.
- 3.1.3 When a special air-report is received at the meteorological watch office but the forecaster considers that the phenomenon causing the report is not expected to persist and, therefore, does not warrant issuance of a SIGMET, the special air-report shall be disseminated in the same way that SIGMET messages are disseminated in accordance with Appendix 6, 1.2.1, i.e. to meteorological watch offices, WAFCs, and other meteorological offices in accordance with regional air navigation agreement.

Note: -- The template used for special air-reports which are uplinked to aircraft in flights is in Appendix 6, Table A6-1B.

3.2 Responsibilities of world area forecast centres

(Reserved)

3.3 Supplementary dissemination of air-reports

(Reserved)

3.4 Format of air-reports

Air-reports shall be exchanged in the format in which they are received

4 SPECIFIC PROVISIONS RELATED TO REPORTING WIND SHEAR AND VOLCANIC ASH

4.1 Reporting of wind shear

- 4.1.1 **(Reserved)**When reporting aircraft observations of wind shear encountered during the climb-out and approach phases of flight, the aircraft type shall be included.
- 4.1.2 **(Reserved)** Where wind shear conditions in the climb-out or approach phases of flight were reported or forecast but not encountered, the pilot-in-command should advise the appropriate air traffic services unit as soon as practicable unless the pilot-in-command is aware that the appropriate air traffic services unit has already been so advised by a preceding aircraft.

4.2 **Post-flight reporting of volcanic activity**

Note.— The detailed instructions for recording and reporting volcanic activity observations are given in the PANS-ATM (Doc 4444), Appendix 1.

- 4.2.1 On arrival of a flight at an aerodrome, the completed report of volcanic activity shall be delivered by the operator or a flight crew member, without delay, to the aerodrome meteorological office, or if such office is not easily accessible to arriving flight crew members, the completed form shall be dealt with in accordance with local arrangements made by the meteorological authority and the operator.
- 4.2.2 The completed report of volcanic activity received by an aerodrome meteorological office shall be transmitted without delay to the meteorological watch office responsible for the provision of meteorological watch for the flight information region in which the volcanic activity was observed.

Table A4-1: Template for the special air-report (downlink)

Key: M = inclusion mandatory, part of every message; C = inclusion conditional; included whenever available.

Note.— Message to be prompted by the pilot-in-command. Currently only the condition "SEV TURB" can be automated (see 2.6.3).

Element as specified in Chapter 5	Detailed content	Template(s)	Examples
Message type designator (M)	Type of air-report (M)	ARS	ARS
Aircraft identification (M)	Aircraft radiotelephony call sign (M)	nnnnn	VA812
DATA BLOCK 1			
Latitude (M)	Latitude in degrees and minutes (M)	Nnnnn or Snnnn	S4506
Longitude (M)	Longitude in degrees and minutes (M)	Wnnnnn or Ennnnn	E01056
Level (M)	Flight level (M)	FLnnn or FLnnn to FLnnn	FL330 FL280 to FL310
Time (M)	Time of occurrence in hours and	OBS AT nnnnZ	OBS AT 1216Z
DATA BLOCK 2	him to (MA)	-	
Wind direction (M)	Wind direction in degrees true (M)	nnn/	262/
Wind speed (M)	Wind speed in metres per second (or knots) (M)	nnnMPS (or nnnKT)	40MPS (080KT)
Wind quality flag (M)	Wind quality flag (M)	n	1
Air temperature (M)	Air temperature in tenths of degrees C (M)	T[M]nnn	T127 TM455
Turbulence (C)	Turbulence in hundredths of m ^{2/3} s ⁻¹ and the time of occurrence of the peak	EDRnnn/nn	EDR064/08
Humidity (C)	Relative humidity in per cent (C)	RHnnn	RH054
DATA BLOCK 3		-	
Condition prompting the issuance of a special air-report (M)		SEV TURB [EDRnnn] ² or SEV ICE or SEV MTW or TS GR ³ or TS ³ or HVY SS ⁴ or VA CLD [FL nnn/nnn] or VA ⁵ [MT nnnnnnnnnnnnnnnnnnnnnn] or MOD TURB [EDRnnn] ² or MOD ICE	SEV TURB EDR076 VA CLD FL050/100

Notes.—

- 1. The time of occurrence to be reported in accordance with Table A4-2.
- 2. The turbulence to be reported in accordance with 2.6.3.
- 3. Obscured, embedded or widespread thunderstorms or thunderstorms in squall lines.
- 4. Duststorm or sandstorm.
- 5. Pre-eruption volcanic activity or a volcanic eruption.

Table A4-2: Time of occurrence of the peak value to be reported

Peak value of turbulence during the one-minute period	
minutes prior to the observation	Value to be reported
0-1	0
1-2	1
2-3	2
···	
13-14	13
14-15	14
No timing information available	15

Table A4-3: Ranges and resolutions for the meteorological elements included in air-reports

Element as specified in Chapter 5	Range	Resolution
Wind direction: °true	000 – 360	1
Wind speed: MPS KT	00 - 125 00 - 250	1
Wind quality flag: (index)*	0 – 1	1
Air temperature: °C	-80 - +60	0.1
Turbulence: routine air-report: m ^{2/3} s ⁻¹ (time of occurrence)*	0 - 2 0 - 15	0.01 1
Turbulence: special air-report: m ^{2/3} s ⁻¹	0 – 2	0.01
Humidity: %	0 – 100	1
* Non-dimensional	,	

Appendix:5 Technical Specifications Related to Forecasts

(See Chapter 6 of Vol II of MOS-MET(IAN).)

1 CRITERIA RELATED TO TAF

1.1 TAF format

1.1.1 TAF shall be issued in accordance with the template shown in Table A5-1 and disseminated in the TAF code form prescribed by the World Meteorological Organization.

Note.— The TAF code form is contained in WMO Publication No. 306, Manual on Codes, Volume I.1, Part A —Alphanumeric Codes.

- 1.1.2 TAF shall be disseminated in digital form, in addition to the dissemination of the TAF in accordance with 1.1.1.
- 1.1.3 TAF shall be formatted in accordance with a globally interoperable information exchange model and shall use extensible markup language (XML)/geography markup language (GML).
- 1.1.4 TAF in digital form shall be accompanied by the appropriate metadata.

Note.—Guidance on the information exchange model, XML/GML and the metadata profile is provided in the Manual on the Digital Exchange of Aeronautical Meteorological Information (Doc 10003).

1.2 Inclusion of meteorological elements in TAF

Note.— Guidance on operationally desirable accuracy of forecasts is given in Attachment B.

1.2.1 Surface wind

In forecasting surface wind, the expected prevailing direction shall be given. When it is not possible to forecast a prevailing surface wind direction due to its expected variability, for example, during light wind conditions (less than 1.5 m/s (3 kt)) or thunderstorms, the forecast wind direction shall be indicated as variable using "VRB". When the wind is forecast to be less than 0.5 m/s (1 kt), the forecast wind speed shall be indicated as calm. When the forecast maximum speed (gust) exceeds the forecast mean wind speed by 5 m/s (10 kt) or more, the forecast maximum wind speed shall be indicated. When a wind speed of 50 m/s (100 kt) or more is forecast, it shall be indicated to be more than 49 m/s (99 kt).

1.2.2 Visibility

When the visibility is forecast to be less than 800 m, it shall be expressed in steps of 50 m; when it is forecast to be 800 m or more but less than 5 km, in steps of 100 m; 5 km or more but less than 10 km, in kilometre steps; and when it is forecast to be 10 km or more, it should be expressed as 10 km, except when conditions of CAVOK are forecast to apply. The prevailing visibility shall be forecast. When visibility is forecast to vary in different directions and the prevailing visibility cannot be forecast, the lowest forecast visibility shall be given.

1.2.3 Weather phenomena

One or more, up to a maximum of three, of the following weather phenomena or combinations thereof, together with their characteristics and, where appropriate, intensity, shall be forecast if they are expected to occur at the aerodrome:

- a) moderate or heavy precipitation (including showers thereof)
- b) low drifting dust
- c) blowing dust
- d) duststorm
- e) thunderstorm (with or without precipitation)
- f) squall
- g) funnel cloud (tornado or waterspout)
- h) —other weather phenomena given in Appendix 3, 4.4.2.3, as agreed between the meteorological authority, the ATS authority and operators concerned.

The expected end of occurrence of those phenomena shall be indicated by the abbreviation "NSW".

1.2.4 Cloud

Cloud amount shall be forecast using the abbreviations "FEW", "SCT", "BKN" or "OVC" as necessary. When it is expected that the sky will remain or become obscured and clouds cannot be forecast and information on vertical visibility is available at the aerodrome, the vertical visibility shall be forecast in the form "VV" followed by the forecast value of the vertical visibility. When several layers or masses of cloud are forecast, their amount and height of base shall be included in the following order:

- a) the lowest layer or mass regardless of amount, to be forecast as FEW, SCT, BKN or OVC as appropriate;
- b) the next layer or mass covering more than 2/8, to be forecast as SCT, BKN or OVC as appropriate;
- c) the next higher layer or mass covering more than 4/8, to be forecast as BKN or OVC as appropriate; and
- d) cumulonimbus clouds and/or towering cumulus clouds, whenever forecast and not already included under a) to c).

Cloud information should be limited to cloud of operational significance; when no cloud of operational significance is forecast, and "CAVOK" is not appropriate, the abbreviation "NSC" shall be used.

1.2.5 Temperature

When forecast temperatures are included in accordance with regional air navigation agreement, the maximum and minimum temperatures expected to occur during the period of validity of the TAF shall be given, together with their corresponding times of occurrence.

1.3 Use of change groups

Note. — Guidance on the use of change and time indicators in TAF is given in Table A5-2.

- 1.3.1 The criteria used for the inclusion of change groups in TAF or for the amendment of TAF shall be based on any of the following weather phenomena or combinations thereof being forecast to begin or end or change in intensity:
 - freezing fog
 - freezing precipitation
 - moderate or heavy precipitation (including showers thereof)
 - thunderstorm
 - duststorm
- 1.3.2 The criteria used for the inclusion of change groups in TAF or for the amendment of TAF shall be based on the following:
 - a) when the mean surface wind direction is forecast to change by 60° or more, the mean speed before and/or after the change being 5 m/s (10 kt) or more;
 - b) when the mean surface wind speed is forecast to change by 5 m/s (10 kt) or more;
 - c) when the variation from the mean surface wind speed (gusts) is forecast to change by 5 m/s (10 kt) or more, the mean speed before and/or after the change being 7.5 m/s (15 kt) or more;
 - d) when the surface wind is forecast to change through values of operational significance. The threshold values should be established by the meteorological authority in consultation with the appropriate ATS authority and operators concerned, taking into account changes in the wind which would:
 - 1) require a change in runway(s) in use; and
 - 2) indicate that the runway tailwind and crosswind components will change through values representing the main operating limits for typical aircraft operating at the aerodrome;
 - e) when the visibility is forecast to improve and change to or pass through one or more of the following values, or when the visibility is forecast to deteriorate and pass through one or more of the following values:
 - 1) 150, 350, 600, 800, 1 500 or 3 000 m; or

- 2) 5 000 m in cases where significant numbers of flights are operated in accordance with the visual flight rules.
- f) when any of the following weather phenomena or combinations thereof are forecast to begin or end:
 - 1) low drifting dust, sand or snow
 - 2) blowing dust, sand or snow
 - 3) squall
 - 4) funnel cloud (tornado or waterspout);
- g) when the height of base of the lowest layer or mass of cloud of BKN or OVC extent is forecast to lift and change to or pass through one or more of the following values, or when the height of the lowest layer or mass of cloud of BKN or OVC extent is forecast to lower and pass through one or more of the following values:
 - 1) 30, 60, 150 or 300 m (100, 200, 500 or 1 000 ft); or
 - 2) 450 m (1 500 ft) in cases where significant numbers of flights are operated in accordance with the visual flight rules;
- h) when the amount of a layer or mass of cloud below 450 m (1 500 ft) is forecast to change:
 - 1) from NSC, FEW or SCT to BKN or OVC; or
 - 2) from BKN or OVC to NSC, FEW or SCT;
- i) when the vertical visibility is forecast to improve and change to or pass through one or more of the following values, or when the vertical visibility is forecast to deteriorate and pass through one or more of the following values: 30, 60, 150 or 300 m (100, 200, 500 or 1 000 ft); and
- i) (Reserved)
- 1.3.3 When a change in any of the elements given in Chapter 6, 6.2.3 is required to be indicated in accordance with the criteria given in 1.3.2, the change indicators "BECMG" or "TEMPO" shall be used followed by the time period during which the change is expected to occur. The time period shall be indicated as the beginning and end of the period in whole hours UTC. Only those elements for which a significant change is expected shall be included following a change indicator. However, in the case of significant changes in respect of cloud, all cloud groups, including layers or masses not expected to change, shall be indicated.
- 1.3.4 The change indicator "BECMG" and the associated time group shall be used to describe changes where the meteorological conditions are expected to reach or pass through specified threshold values at a regular or irregular rate and at an unspecified time during the time period. The time period shall normally not exceed 2 hours but in any case shall not exceed 4 hours.

- 1.3.5 The change indicator "TEMPO" and the associated time group shall be used to describe expected frequent or infrequent temporary fluctuations in the meteorological conditions which reach or pass specified threshold values and last for a period of less than one hour in each instance and, in the aggregate, cover less than one-half of the forecast period during which the fluctuations are expected to occur. If the temporary fluctuation is expected to last one hour or longer, the change group "BECMG" shall be used in accordance with 1.3.4 or the validity period should be subdivided in accordance with 1.3.6.
- 1.3.6 Where one set of prevailing weather conditions is expected to change significantly and more or less completely to a different set of conditions, the period of validity shall be subdivided into self-contained periods using the abbreviation "FM" followed immediately by a six-figure time group in days, hours and minutes UTC indicating the time the change is expected to occur. The subdivided period following the abbreviation "FM" shall be self-contained and all forecast conditions given before the abbreviation shall be superseded by those following the abbreviation.

1.4 Use of probability groups

1.4.1 The probability of occurrence of an alternative value of a forecast element or elements shall be indicated, as necessary, by use of the abbreviation "PROB" followed by the probability in tens of per cent and the time period during which the alternative value(s) is (are) expected to apply. The probability information shall be placed after the element or elements forecast and be followed by the alternative value of the element or elements. The probability of a forecast of temporary fluctuations in meteorological conditions shall be indicated, as necessary, by use of the abbreviation "PROB" followed by the probability in tens of per cent, placed before the change indicator "TEMPO" and associated time group. A probability of an alternative value or change of less than 30 per cent shall not be considered sufficiently significant to be indicated. A probability of an alternative value or change of 50 per cent or more, for aviation purposes, shall not be considered a probability but instead should be indicated, as necessary, by use of the change indicators "BECMG" or "TEMPO" or by subdivision of the validity period using the abbreviation "FM". The probability group shall not be used to qualify the change indicator "BECMG" nor the time indicator "FM".

1.5 Numbers of change and probability groups

The number of change and probability groups shall be kept to a minimum and shall not normally exceed five groups.

1.6 **Dissemination of TAF**

TAF and amendments thereto shall be disseminated to international OPMET databanks and the centres designated by regional air navigation agreement for the operation of aeronautical fixed service Internet-based services, in accordance with regional air navigation agreement.

2 CRITERIA RELATED TO TREND FORECASTS

2.1 Format of trend forecasts

2.1.1 Trend forecasts shall be issued in accordance with the templates shown in Appendix 3, Tables A3-1 and A3-2. The units and scales used in the trend forecast shall be the same as those used in the report to which it is appended.

Note.— Examples of trend forecasts are given in Appendix 3.

2.2 Inclusion of meteorological elements in trend forecasts

2.2.1 General provisions

The trend forecast shall indicate significant changes in respect of one or more of the elements: surface wind, visibility, weather and clouds. Only those elements shall be included for which a significant change is expected. However, in the case of significant changes in respect of cloud, all cloud groups, including layers or masses not expected to change, shall be indicated. In the case of a significant change in visibility, the phenomenon causing the reduction of visibility shall also be indicated. When no change is expected to occur, this shall be indicated by the term "NOSIG".

2.2.2 Surface wind

The trend forecast shall indicate changes in the surface wind which involve:

- a) a change in the mean wind direction of 60° or more, the mean speed before and/or after the change being 5 m/s (10 kt) or more;
- b) a change in mean wind speed of 5 m/s (10 kt) or more; and
- c) changes in the wind through values of operational significance. The threshold values shall be established by the meteorological authority in consultation with the appropriate ATS authority and operators concerned, taking into account changes in the wind which would:
 - 1) require a change in runway(s) in use; and
 - 2) indicate that the runway tailwind and crosswind components will change through values representing the main operating limits for typical aircraft operating at the aerodrome.

2.2.3 Visibility

When the visibility is expected to improve and change to or pass through one or more of the following values, or when the visibility is expected to deteriorate and pass through one or more of the following values: 150, 350, 600, 800, 1 500 or 3 000 m, the trend forecast shall indicate the change. When significant numbers of flights are conducted in accordance with the visual flight rules, the forecast shall additionally indicate changes to or passing through 5 000 m.

Note.— In trend forecasts appended to local routine and special reports, visibility refers to the forecast visibility along the runway(s); in trend forecasts appended to METAR and SPECI, visibility refers to the forecast prevailing visibility.

2.2.4 Weather phenomena

- 2.2.4.1 The trend forecast shall indicate the expected onset, cessation or change in intensity of one or more of the following weather phenomena or combinations thereof:
 - b) --freezing precipitation
 - c) --moderate or heavy precipitation (including showers thereof)
 - d) -- thunderstorm (with precipitation)
 - e) --duststorm
 - f) --sandstorm
 - g) --other weather phenomena given in Appendix 3, 4.4.2.3, as agreed by the meteorological authority with the ATS authority and operators concerned.
- 2.2.4.2 The trend forecast shall indicate the expected onset or cessation of one or more of the following weather phenomena or combinations thereof:
 - a) --freezing fog
 - h) --low drifting dust, sand or snow
 - i) --blowing dust, sand or snow
 - j) --thunderstorm (without precipitation)
 - k) --squall
 - 1) -- funnel cloud (tornado or waterspout).
- 2.2.4.3 The total number of phenomena reported in 2.2.4.1 and 2.2.4.2 shall not exceed three.
- 2.2.4.4 The expected end of occurrence of the weather phenomena shall be indicated by the abbreviation "NSW".

2.2.5 Clouds

When the height of the base of a cloud layer of BKN or OVC extent is expected to lift and change to or pass through one or more of the following values, or when the height of the base of a cloud layer of BKN or OVC extent is expected to lower and pass through one or more of the following values: 30, 60, 150, 300 and 450 m (100, 200, 500, 1 000 and 1 500 ft), the trend forecast shall indicate the change. When the height of the base of a cloud layer is below or is expected to fall below or rise above 450 m (1 500 ft), the trend forecast shall also indicate changes in cloud amount from FEW, or SCT increasing to BKN or OVC, or changes from BKN or OVC decreasing to FEW or SCT. When no cumulonimbus and no cloud below 1 500 m (5 000 ft) or below the highest minimum sector altitude, whichever is greater, are forecast and "CAVOK" is not appropriate, the abbreviation "NSC" shall be used.

2.2.6 Vertical visibility

When the sky is expected to remain or become obscured and vertical visibility observations are available at the aerodrome, and the vertical visibility is forecast to improve and change to or pass through one or more of the following values, or when the vertical visibility is forecast to deteriorate and pass through one or more of the following values: 30, 60, 150 or 300 m (100, 200, 500 or 1 000 ft), the trend forecast shall indicate the change.

2.2.7 Additional criteria

(Reserved)

2.3 Use of change groups

Note. — Guidance on the use of change indicators in trend forecasts is given in Table A3-3.

- 2.3.1 When a change is expected to occur, the trend forecast shall begin with one of the change indicators "BECMG" or "TEMPO".
- 2.3.2 The change indicator "BECMG" shall be used to describe forecast changes where the meteorological conditions are expected to reach or pass through specified values at a regular or irregular rate. The period during which, or the time at which, the change is forecast to occur shall be indicated, using the abbreviations "FM", "TL" or "AT", as appropriate, each followed by a time group in hours and minutes. When the change is forecast to begin and end wholly within the trend forecast period, the beginning and end of the change shall be indicated by using the abbreviations "FM" and "TL", respectively, with their associated time groups. When the change is forecast to commence at the beginning of the trend forecast period but be completed before the end of that period, the abbreviation "FM" and its associated time group shall be omitted and only "TL" and its associated time group shall be used. When the change is forecast to begin during the trend forecast period and be completed at the end of that period, the abbreviation "TL" and its associated time group shall be omitted and only "FM" and its associated time group shall be used. When the change is forecast to occur at a specified time during the trend forecast period, the abbreviation "AT" followed by its associated time group shall be used. When the change is forecast to commence at the beginning of the trend forecast period and be completed by the end of that period or when the change is forecast to occur within the trend forecast period but the time is uncertain, the abbreviations "FM", "TL" or "AT" and their associated time groups shall be omitted and the change indicator "BECMG" shall be used alone.

2.3.3 The change indicator "TEMPO" shall be used to describe forecast temporary fluctuations in the meteorological conditions which reach or pass specified values and last for a period of less than one hour in each instance and, in the aggregate, cover less than one-half of the period during which the fluctuations are forecast to occur. The period during which the temporary fluctuations are forecast to occur shall be indicated, using the abbreviations "FM" and/or "TL", as appropriate, each followed by a time group in hours and minutes. When the period of temporary fluctuations in the meteorological conditions is forecast to begin and end wholly within the trend forecast period, the beginning and end of the period of temporary fluctuations shall be indicated by using the abbreviations "FM" and "TL", respectively, with their associated time groups. When the period of temporary fluctuations is forecast to commence at the beginning of the trend forecast period but cease before the end of that period, the abbreviation "FM" and its associated time group shall be omitted and only "TL" and its associated time group shall be used. When the period of temporary fluctuations is forecast to begin during the trend forecast period and cease by the end of that period, the abbreviation "TL" and its associated time group shall be omitted and only "FM" and its associated time group shall be used. When the period of temporary fluctuations is forecast to commence at the beginning of the trend forecast period and cease by the end of that period, both abbreviations "FM" and "TL" and their associated time groups shall be omitted and the change indicator "TEMPO" shall be used alone.

2.4 Use of the probability indicator

2.4.1 The indicator "PROB" shall not be used in trend forecasts.

3 CRITERIA RELATED TO FORECASTS FOR TAKE-OFF

3.1 Format of forecasts for take-off

The format of the forecast shall be as agreed between the meteorological authority and the operator concerned. The order of the elements and the terminology, units and scales used in forecasts for take-off shall be the same as those used in reports for the same aerodrome.

3.2 Amendments to forecasts for take-off

The criteria for the issuance of amendments for forecasts for take-off for surface wind direction and speed, temperature and pressure and any other elements agreed locally shall be agreed between the meteorological authority and the operators concerned. The criteria shall be consistent with the corresponding criteria for special reports established for the aerodrome in accordance with Appendix 3, 2.3.1.

4 CRITERIA RELATED TO AREA FORECASTS FOR LOW-LEVEL FLIGHTS

4.1 Format and content of GAMET area forecasts

(Reserved)

4.2 Amendments to GAMET area forecasts (Reserved)

4.3 Content of area forecasts for low-level flights in chart form (Reserved)

Exchange of area forecasts for low-level flights

(Reserved)

4.4

Table A5-1: Template for TAF

Key: M = inclusion mandatory, part of every message;

C = inclusion conditional, dependent on meteorological conditions or method of observation;

O = inclusion optional.

Note 1.— The ranges and resolutions for the numerical elements included in TAF are shown in Table A5-4 of this appendix.

Note 2.— The explanations for the abbreviations can be found in the Procedures for Air Navigation Services — ICAO Abbreviations and Codes (PANS-ABC, Doc 8400).

Element as specified in Chapter 6	Detailed content	Template(s)	Examples	
Identification of the type of forecast (M)	Type of forecast (M)	TAF or TAF AMD or TAF COR	TAF TAF AMD	
Location indicator (M)	ICAO location indicator (M)	nnnn		YUDO ¹
Time of issue of forecast	Day and time of issue of the forecast in UTC (M)	nnnnnZ		160000Z
Identification of a missing forecast (C)	Missing forecast identifier (C)	NIL		NIL
END OF TAF IF THE	FORECAST IS MISSING.			
Days and period of validity of forecast (M)	Days and period of the validity of the forecast in UTC (M)	nnnn/nnnn		0812/0918
Identificatio n of a	Cancelled forecast identifier (C)	CNL		CNL
cancelled END OF TA	F IF THE FORECAST IS CANCE	ELLED.		
Surface wind (M)	Wind direction (M)	nnn or VRB ²		24004MPS; VRB01MPS (24008KT); (VRB02KT)
				19005MPS
	Wind speed (M)	[P]nn[n]		(19010KT)
		CID 1		00000MPS (00000KT)
	Significant speed variations (C) ³	G[P]nn[n]		140P49MPS (140P99KT) 12003G09MPS (12006G18KT) —24008G14MPS
	Units of measurement (M)	MPS (or KT)		(24016G28KT)
Visibility (M)	Prevailing visibility (M)	nnnn	C O	A V0350 CAVOK K 7000 9000 9999
Weather (C) ⁴ , 5	Intensity of weather phenomena (C) ⁶	- or +		
	Characteristics and type of weather phenomena (C) ⁷	DZ or RA or SN or SG or PL or DS or SS or FZDZ or FZRA or SHGR or	FG or BR or SA or DU or HZ or FU or VA or SQ or PO or FC or TS or BCFG or	RA HZ +TSRA FG -FZDZ PRFG +TSRASN SNRA FG

Element as specified in								
Chapter 6	Detailed content	Template(s)				Examples		
		SHGS <i>or</i> SHRA TSGR <i>or</i> TSGS TSSN		BLDU or BLSA or BLSN or DRDU or DRSA or DRSN or FZFG or MIFG or PRFG				
Cloud (M) ⁸	Cloud amount and height of base or vertical visibility (M)	FEWnnn or SCTnnn <i>or</i> BKNnnn <i>or</i> OVCnnn	VVnnn or VV///	NSC		FEW010 VV005 OVC020 VV/// NSC SCT005 BKN012 SCT008 BKN025CB		
	Cloud type (C) ⁴	CB or TCU	_					
Temperature (O) ⁹	Name of the element (M)	TX	•			TX25/1013Z TN09/1005Z TX05/2112Z		
	Maximum temperature (M)	[M]nn/				TNM02/2103Z		
	Day and time of occurrence of the maximum temperature (M)	nnnnZ						
	Name of the element (M)	TN						
	Minimum temperature (M)	[M]nn/						
	Day and time of occurrence of the minimum temperature (M)	ennnnZ						
Expected significant changes to one or more of the above elements during the period of validity (C) ⁴ , 10	Change or probability indicator (M) Period of occurrence or change (M)	PROB30 [TEMPO] or PROB40 [TEMPO] or BECMG or TEMPO or FM						
valuaty (C)	Wind (C) ⁴	nnn[P]nn[n][G[F or VRBnnMPS (nnn[P]nn[G[P]nn or VRBnnKT)	or			TEMPO 0815/0818 25017G25MPS (TEMPO 0815/0818 25034G50KT) TEMPO 2212/2214 17006G13MPS 1000 TSRA SCT010CB BKN020 (TEMPO 2212/2214 17012G26KT 1000 TSRA SCT010CB BKN020)		
	Prevailing visibility (C) ⁴	nnnn				BECMG 3010/3011 00000MPS 2400 OVC010 (BECMG 3010/3011 00000KT 2400 OVC010) PROB30 1412/1414 0800 FG BECMG 1412/1414 RA		
	Weather phenomenon: intensity (C) ⁶	- or +		NSW		TEMPO 2503/2504 FZRA TEMPO 0612/0615 BLSN PROB40 TEMPO 2923/3001 0500 FG		
	Weather phenomenon: characteristics and type (C)4, 7	DZ or RA or SN or SG or PL or DS or SS or FZDZ or FZRA or SHGR or SHGS or	or SA or DU o. HZ or FU or	r				

Element as specified in Chapter 6	Detailed content	Template(s)		Examples
		TSGS or TSRA or TSSN	BLSA or BLSN or DRDU or DRSA or DRSN or FZFG or MIFG or PRFG	
	8	FEWnnn or SCTnnn or BKNnnn or OVCnnn	VVnnn or VV///	FM051230 15015KMH 9999 BKN020 (FM051230 15008KT 9999 BKN020) BECMG 1618/1620 8000 NSW NSC BECMG 2306/2308 SCT015CB BKN020

- Fictitious location.
- To be used in accordance with 1.2.1.
- To be included in accordance with 1.2.1.
- To be included whenever applicable.

 One or more, up to a maximum of three, groups in accordance with 1.2.3.
- To be included whenever applicable in accordance with 1.2.3. No qualifier for moderate intensity.
- Weather phenomena to be included in accordance with 1.2.3. Up to four cloud layers in accordance with 1.2.4.
- To be included in accordance with 1.2.5, consisting of up to a maximum of four temperatures (two maximum temperatures and two minimum temperatures).
- To be included in accordance with 1.3, 1.4 and 1.5.
- To be used with FM only

Table A5-2. Use of change and time indicators in TAF

Change or time	e indicator	Time period	Meaning		
FM		ndndnhnhnmnm	used to indicate a significant change in most weather elements occurring at ndnd day, nhnh hours and nmnm minutes (UTC); all the elements given before "FM" are to be included following "FM" (i.e. they are all superseded by those following the abbreviation)		
BECMG		nd1nd1nh1nh1/nd2nd2n h2nh2	In the change is forecast to commence at nd1nd1 day and nh1nh1 hours (UTC) and be completed by nd2nd2 day and nh2nh2 hours (UTC); only those elements for which a change is forecast are to be given following "BECMG"; the time period nd1nd1nh1nh1/nd2nd2nh2nh2 should normally be less than 2 hours and in any case should not exceed 4 hours		
ТЕМРО		h2nh2	2n temporary fluctuations are forecast to commence at nd1nd1 day and nh1nh1 hours (UTC) and cease by nd2nd2 day and nh2nh2 hours (UTC); only those elements for which fluctuations are forecast are to be given following "TEMPO"; temporary fluctuations should not last more than one hour in each instance, and in the aggregate, cover less than half of the period nd1nd1nh1nh1/nd2nd2nh2nh2		
PROBnn		nd1nd1nh1nh1/nd2nd2n h2nh2	probability of occurrence (in %) of an alternative	_	
	ТЕМРО	nd1nd1nh1nh1/nd2nd2n h2nh2	value of a forecast element or elements; nn = 30 or nn = 40 only; to be placed after the element(s) concerned	probability of occurrence of temporary fluctuations	

Table A5-3. Template for GAMET (Reserved)

Table A5-4. Ranges and resolutions for the numerical elements included in TAF

Element as specified in Chapter 6		Range	Resolution
Vind direction:	° true	000 – 360	10
Wind speed:	MPS KT	00 – 99*	1
•		00 – 199*	1
/isibility:	M	0000 - 0750	50
	M	0800 - 4900	100
	M	5 000 – 9 000	1 000
	M	10 000 –	0 (fixed value: 9 999)
Vertical visibility:	30's M (100's FT)	000 – 020	1
Cloud: height of cloud base:	30's M (100's FT)	000 – 100	1
Air temperature (maximum and minimum):	°C	-80 - +60	1

Example A5-1: TAF

TAF for YUDO (Donlon/International)*:

TAF YUDO 151800Z 1600/1618 13005MPS 9000 BKN020 BECMG 1606/1608 SCT015CB BKN020 TEMPO 1608/1612 17006G12MPS 1000 TSRA SCT010CB BKN020 FM161230 15004MPS 9999 BKN020

Meaning of the forecast:

TAF for Donlon/International* issued on the 15th of the month at 1800 UTC valid from 0000 UTC to 1800 UTC on the 16th of the month; surface wind direction 130 degrees; wind speed 5 metres per second; visibility 9 kilometres, broken cloud at 600 metres; becoming between 0600 UTC and 0800 UTC on the 16th of the month, scattered cumulonimbus cloud at 450 metres and broken cloud at 600 metres; temporarily between 0800 UTC and 1200 UTC on the 16th of the month surface wind direction 170 degrees; wind speed 6 metres per second gusting to 12 metres per second; visibility 1 000 metres in a thunderstorm with moderate rain, scattered cumulonimbus cloud at 300 metres and broken cloud at 600 metres; from 1230 UTC on the 16th of the month surface wind direction 150 degrees; wind speed 4 metres per second; visibility 10 kilometres or more; and broken cloud at 600 metres.

Fictitious location

Note.— In this example, the primary units "metre per second" and "metre" were used for wind speed and height of cloud base, respectively. However, in accordance with Annex 5, the corresponding non-SI alternative units "knot" and "foot" may be used instead.

Example A5-2: Cancellation of TAF

Cancellation of TAF for YUDO (Donlon/International)*:

TAF AMD YUDO 161500Z 1600/1618 CNL

Meaning of the forecast:

Amended TAF for Donlon/International* issued on the 16th of the month at 1500 UTC cancelling the previously issued TAF valid from 0000 UTC to 1800 UTC on the 16th of the month.

* Fictitious location

Example A5-3: GAMET area forecast

(Reserved)

Appendix:6

Technical Specifications Related to SIGMET and AIRMET Information, Aerodrome Warnings and Wind Shear Warnings and Alerts

(See Chapter 7 of MOS-MET(IAN) Volume II.)

Note.— Data type designators to be used in abbreviated headings for SIGMET, AIRMET, tropical cyclone and volcanic ash advisory messages are given in WMO Publication No. 386, Manual on the Global Telecommunication System.

1 SPECIFICATIONS RELATED TO SIGMET INFORMATION

1.1 Format of SIGMET messages

— thunderstorm

- 1.1.1 The content and order of elements in a SIGMET message shall be in accordance with the template shown in Table A6-1A.
- 1.1.2 Messages containing SIGMET information shall be identified as: "SIGMET".
- 1.1.3 The sequence number referred to in the template in Table A6-1A shall correspond with the number of SIGMET messages issued for the flight information region since 0001 UTC on the day concerned.
- 1.1.4 In accordance with the template in Table A6-1A, only one of the following phenomena shall be included in a SIGMET message, using the abbreviations as indicated below:

At cruising levels (irrespective of altitude):

OBSC TS
EMBD TS
FRQ TS
SQL TS
OBSC TSGR
EMBD TSGR
FRQ TSGR
EMBD TS
TC (+ cyclone name)
SEV TURB

icing

— severe icing SEV ICE

mountain wave

— severe mountain wave SEV MTW

duststorm

— heavy duststorm HVY DS

volcanic ash

— volcanic ash VA (+ volcano name, if known)

radioactive cloud RDOACT CLD

- 1.1.5 SIGMET information shall not contain unnecessary descriptive material. In describing the weather phenomena for which the SIGMET is issued, no descriptive material additional to that given in 1.1.4 shall be included. SIGMET information concerning thunderstorms or a tropical cyclone shall not include references to associated turbulence and icing.
- 1.1.6 Meteorological watch office shall issue SIGMET information in digital form, in addition to the issuance of this SIGMET information in abbreviated plain language in accordance with 1.1.1.
- 1.1.7 SIGMET in digital form shall be formatted in accordance with a globally interoperable information exchange model and shall use extensible markup language (XML)/geography markup language (GML).
- 1.1.8 SIGMET in digital form shall be accompanied by the appropriate metadata.
- 1.1.9 SIGMET, when issued in graphical format, should be as specified in Appendix 1, including the use of applicable symbols and/or abbreviations.

1.2 Dissemination of SIGMET messages

- 1.2.1 SIGMET messages shall be disseminated to meteorological watch offices, WAFCs and to other meteorological offices in accordance with regional air navigation agreement. SIGMET messages for volcanic ash shall also be disseminated to VAACs.
- 1.2.2 SIGMET messages shall be disseminated to international OPMET databanks and the centres designated by regional air navigation agreement for the operation of aeronautical fixed service Internet-based services, in accordance with regional air navigation agreement.

2 SPECIFICATIONS RELATED TO AIRMET INFORMATION

2.1 Format of AIRMET messages

2.1.1 (Reserved)

2.2 Dissemination of AIRMET messages

2.2.1 (Reserved)

3 SPECIFICATIONS RELATED TO SPECIAL AIR-REPORTS

Note.— This appendix deals with the uplink of special air-reports. The general specifications related to special air-reports are in Appendix 4.

- 3.1 Reserved
- 3.2 Reserved.

4 DETAILED CRITERIA RELATED TO SIGMET AND SPECIAL AIR-REPORTS (UPLINK)

4.1 Identification of the flight information region

In cases where the airspace is divided into a flight information region (FIR) and an upper flight information region (UIR), the SIGMET shall be identified by the location indicator of the air traffic services unit serving the FIR.

Note.— The SIGMET message applies to the whole airspace within the lateral limits of the FIR, i.e. to the FIR and to the UIR. The particular areas and/or flight levels affected by the meteorological phenomena causing the issuance of the SIGMET are given in the text of the message.

4.2 Criteria related to phenomena included in SIGMET and special air-reports (uplink)

- 4.2.1 An area of thunderstorms and cumulonimbus clouds shall be considered:
 - a) obscured (OBSC) if it is obscured by haze or smoke or cannot be readily seen due to darkness; and
 - b) embedded (EMBD) if it is embedded within cloud layers and cannot be readily recognized.
 - c) isolated (ISOL) if it consists of individual features which affect, or are forecast to affect, an area with a maximum spatial coverage less than 50 per cent of the area concerned (at a fixed time or during the period of validity); and
 - d) occasional (OCNL) if it consists of well-separated features which affect, or are forecast to affect, an area with a maximum spatial coverage between 50 and 75 per cent of the area concerned (at a fixed time or during the period of validity).
- 4.2.2 An area of thunderstorms shall be considered frequent (FRQ) if within that area there is little or no separation between adjacent thunderstorms with a maximum spatial coverage greater than 75 per cent of the area affected, or forecast to be affected, by the phenomenon (at a fixed time or during the period of validity).

- 4.2.3 Squall line (SQL) shall indicate a thunderstorm along a line with little or no space between individual clouds.
- 4.2.4 Hail (GR) shall be used as a further description of the thunderstorm, as necessary.
- 4.2.5 Severe and moderate turbulence (TURB) should refer only to: low-level turbulence associated with strong surface winds; rotor streaming; or turbulence whether in cloud or not in cloud (CAT). Turbulence should not be used in connection with convective clouds.
- 4.2.6 Turbulence shall be considered:
 - a) severe whenever the peak value of the cube root of EDR exceeds 0.7; and
 - b) moderate whenever the peak value of the cube root of EDR is above 0.4 and below or equal to 0.7.
- 4.2.7 Severe and moderate icing (ICE) shall refer to icing in other than convective clouds.
- 4.2.8 A mountain wave (MTW) shall be considered:
 - a) severe whenever an accompanying downdraft of 3.0 m/s (600 ft/min) or more and/or severe turbulence is observed or forecast; and
 - b) moderate whenever an accompanying downdraft of 1.75–3.0 m/s (350–600 ft/min) and/or moderate turbulence is observed or forecast.
- 4.2.9 Sandstorm/duststorm shall be considered:
 - a) heavy whenever the visibility is below 200 m and the sky is obscured; and
 - b) moderate whenever the visibility is:
 - 1) below 200 m and the sky is not obscured; or
 - 2) between 200 m and 600 m.

5 SPECIFICATIONS RELATED TO AERODROME WARNINGS

- 5.1 Format and dissemination of aerodrome warnings
- 5.1.1 The aerodrome warnings shall be issued in accordance with the template in Table A6-2 where required by operators or aerodrome services, and shall be disseminated in accordance with local arrangements to those concerned.
- 5.1.2 The sequence number referred to in the template in Table A6-2 shall correspond with the number of aerodrome warnings issued for the aerodrome since 0001 UTC on the day concerned.
- 5.1.3 In accordance with the template in Table A6-2, aerodrome warnings shall relate to the occurrence or expected occurrence of one or more of the following phenomena:
 - —tropical cyclone (to be included if the 10-minute mean surface wind speed at the aerodrome is expected to be 17 m/s (34 kt) or more)
 - —thunderstorm

- —hail
- —freezing precipitation
- —duststorm
- -rising sand or dust
- —strong surface wind and gusts
- —squall
- -volcanic ash
- —tsunami
- —volcanic ash deposition
- —toxic chemicals
- —other phenomena as agreed locally.

Note: Aerodrome warnings related to the occurrence or expected occurrence of tsunami are not required where a national public safety plan for tsunami is integrated with the "at risk" aerodrome concerned.

5.1.4 The use of text additional to the abbreviations listed in the template in Table A6-2 shall be kept to a minimum. The additional text shall be prepared in abbreviated plain language using approved ICAO abbreviations and numerical values. If no ICAO approved abbreviations are available, English plain language text shall be used.

5.2 Quantitative criteria for aerodrome warnings

When quantitative criteria are necessary for the issue of aerodrome warnings covering, for example, the expected maximum wind speed or the expected total snowfall, the criteria used shall be as agreed between the aerodrome meteorological office and the users concerned.

6 SPECIFICATIONS RELATED TO WIND SHEAR WARNINGS

6.1 **Detection of wind shear**

- 6.1.1 Evidence of the existence of wind shear shall be derived from:
 - a) ground-based, wind shear remote-sensing equipment, for example, Doppler radar;
 - b) ground-based, wind shear detection equipment, for example, a system of surface wind and/or pressure sensors located in an array monitoring a specific runway or runways and associated approach and departure paths;
 - c) aircraft observations during the climb-out or approach phases of flight to be made in accordance with Chapter 5; or
 - d) other meteorological information, for example, from appropriate sensors located on existing masts or towers in the vicinity of the aerodrome or nearby areas of high ground.
 - e) Note.— Wind shear conditions are normally associated with the following phenomena:
 - —thunderstorms, microbursts, funnel cloud (tornado or waterspout), and gust fronts
 - —strong surface winds coupled with local topography

- —sea breeze fronts
- —mountain waves (including low-level rotors in the terminal area)
- —low-level temperature inversions.

6.2 Format and dissemination of wind shear warnings and alerts

Note.— Information on wind shear is also to be included as supplementary information in local routine, local special reports, METAR and SPECI in accordance with the templates in Tables A3-1 and A3-2.

- 6.2.1 The wind shear warnings shall be issued in accordance with the template in Table A6-3 and shall be disseminated in accordance with local arrangements to those concerned.
- 6.2.2 The sequence number referred to in the template in Table A6-3 shall correspond with the number of wind shear warnings issued for the aerodrome since 0001 UTC on the day concerned.
- 6.2.3 The use of text additional to the abbreviations listed in the template in Table A6-3 shall be kept to a minimum. The additional text shall be prepared in abbreviated plain language using approved ICAO abbreviations and numerical values. If no ICAO approved abbreviations are available, English plain language text shall be used.
- 6.2.4 When an aircraft report is used to prepare a wind shear warning, or to confirm a warning previously issued, the corresponding aircraft report, including the aircraft type, shall be disseminated unchanged in accordance with local arrangements to those concerned.
 - Note 1.— Following reported encounters by both arriving and departing aircraft, two different wind shear warnings may exist: one for arriving aircraft and one for departing aircraft.
 - Note 2.— Specifications for reporting the intensity of wind shear are still undergoing development. It is recognized, however, that pilots, when reporting wind shear, may use the qualifying terms "moderate", "strong" or "severe", based to a large extent on their subjective assessment of the intensity of the wind shear encountered.
- 6.2.5 The wind shear alerts shall be disseminated from automated, ground-based, wind shear remote-sensing or detection equipment in accordance with local arrangements to those concerned.
- 6.2.6 Where microbursts are observed, reported by pilots or detected by ground-based, wind shear detection or remote-sensing equipment, the wind shear warning and wind shear alert shall include a specific reference to microburst.
- 6.2.7 Where information from ground-based, wind shear detection or remote-sensing equipment is used to prepare a wind shear alert, the alert shall, if practicable, relate to specific sections of the runway and distances along the approach path or take-off path as agreed between the meteorological authority, the appropriate ATS authority and the operators concerned.

Table A6-1A. Template for SIGMET messages

Key: M = inclusion mandatory, part of every message;

C = inclusion conditional, included whenever applicable;

= = a double line indicates that the text following it should be placed on the subsequent line.

Note 1.— The ranges and resolutions for the numerical elements included in SIGMET messages are shown in Table A6-4 of this appendix.

Note 2.— In accordance with 1.1.5 and 2.1.5, severe or moderate icing and severe or moderate turbulence (SEV ICE, MOD ICE, SEV TURB, MOD TURB) associated with thunderstorms, cumulonimbus clouds or tropical cyclones should be included.

Element	Detailed content	SIGMET template	(Reserved)	SIGMET messages examples
Location indicator of FIR/CTA (M) ¹	ICAO location indicator of the ATS unit serving the FIR or CTA to which the SIGMET/AIRMET refers	nnnn		YUCC ² YUDD ²
Identification (M)	Message identification and sequence number ³	SIGMET [n][n]n		SIGMET 1 SIGMET 01 SIGMET A01
Validity period (M)	Day-time groups indicating the period of validity in UTC	VALID nnnnnn/nnnnnn		VALID 010000/010400 VALID 221215/221600 VALID 101520/101800 VALID 251600/252200 VALID 152000/160000 VALID 192300/200300
Location indicator of MWO (M)	Location indicator of MWO originating the message with a separating hyphen	nnnn-		YUDO- ² YUSO- ²
Name of the FIR/CTA	Location indicator and name of the FIR/CTA ⁴ for which the SIGMET is issued	nnnn nnnnnnnnn FIR or UIR or FIR/UIR or nnnn nnnnnnnnn CTA		YUCC AMSWELL FIR ² YUDD SHANLON FIR/UIR ² YUDD SHANLON CTA ²
IF THE SIGMET MESSA	AGE IS TO BE CANCELLED, SEE DETA	AILS AT THE END OF THE	TEMPLATE	1
STATUS indicator (C) ⁵	Indicator of test or exercise	TEST or EXER		TEST EXER
	I	1	1	_1

Phenomenon (M) ⁶	Description of phenomenon causing	OBSC ⁷ TS[GR ⁸]	OBSC TS
rnenomenon (IVI)	the issuance of SIGMET		OBSC TS OBSC TSGR
	the issuance of Significa	EMBD ⁹ TS[GR ⁸]	EMBD TS
		FRQ ¹⁰ TS[GR ⁸]	EMBD TSGR
		SQL ¹¹ TS[GR ⁸]	FRO TS
		SQE IS[GR]	FRQ TSGR
		TC nnnnnnnnn PSN	SQL TS
			SQL TS SQL TSGR
		Nnn[nn] or Snn[nn]	SQL ISOK
		Wnnn[nn] or Ennn[nn] CB	TC GLORIA PSN N10
		or TC NN ¹² PSN Nnn[nn]	W060 CB
		or Snn[nn] Wnnn[nn] or	
		Ennn[nn] CB	TC NN PSN S2030
		10	E06030 CB
		SEV TURB ¹³	CEV TUDD
		SEV ICE ¹⁴	SEV TURB
		SEV ICE (FZRA) ¹⁴	SEV ICE
			SEV ICE(FZRA)
		SEV MTW ¹⁵	SEV MTW
		TH TY DO	*****
		HVY DS	HVY DS
		HVY SS	HVY SS
		[VA ERUPTION]	VA ERUPTION MT
		[MT] [nnnnnnnnn]	ASHVAL ² PSN S15 E073
		[PSN Nnn[nn] or Snn[nn]	VA CLD
		Ennn[nn] or Wnnn[nn]] VA	
		CLD	RDOACT CLD
		RDOACT CLD	
Observed or forecast	Indication whether the information is	OBS [AT nnnnZ]	OBS
ohenomenon (M)	observed and expected to continue, or		OBS AT 1210Z
	forecast	FCST [AT nnnnZ]	FCST
	201000	i con [iii miniz]	FCST AT 1815Z
			. 551 111 10152

	MOS-ME1(1)	AN) Volume II	
Location (C) ²⁰	Location (referring to latitude and longitude (in degrees and minutes)	Nnn[nn] Wnnn[nn] or Nnn[nn] Ennn[nn] or Snn[nn] Wnnn[nn] or Snn[nn] Ennn[nn] or	N48 E010 N2020 W07005 S60 W160
		N OF Nnn[nn] or S OF Nnn[nn] or N OF Snn[nn] or S OF Snn[nn] or [AND]	S0530 E16530
		W OF Wnnn[nn] or	N OF N50
		E OF Wnnn[nn] or W OF Ennn[nn] or E OF Ennn[nn]	S OF N5430 N OF S10
		Emmini	S OF S4530
		or	W OF W155
		N OF Nnn[nn] or N OF Snn[nn] AND S OF	W OF E15540
		Nnn[nn] or S OF Snn[nn] or E OF Ennn[nn]	E OF W45 E OF E09015
		or	N OF N1515 AND W OF E13530
		W OF Wnnn[nn] or W OF Ennn[nn] AND E OF Wnnn[nn]	S OF N45 AND N OF N40 N OF LINE S2520 W11510 – S2520 W12010
		or N OF LINE ²¹ or NE OF LINE ²¹ or E OF	SW OF LINE N50 W005 – N60 W020
		LINE ²¹	SW OF LINE N50 W020 – N45
		or SE OF LINE ²¹ or S OF LINE ²¹ or SW OF LINE ²¹ or W	E010 AND NE OF LINE N45 W020 – N40 E010
		OF LINE ²¹ or NW OF LINE ²¹ Nnn[nn] or Snn[nn] Wannanal or Enna[nn] Nnn[nn] or Snn[nn]	WI N6030 E02550 – N6055 E02500
		Wnnn[nn] or Ennn[nn] – Nnn[nn] or Snn[nn] Wnnn[nn] or Ennn[nn] [– Nnn[nn] or Snn[nn] Wnnn[nn] or	N6050 E02630 – N6030 E02550
		Ennn[nn]] [- Nnn[nn] or Snn[nn] Wnnn[nn] or Ennn[nn]]	APRX 50KM WID LINE BTN N64 W017 – N60 W010 –
		[AND N OF LINE ²¹ or NE OF LINE ²¹ or E OF LINE ²¹ or	N57 E010
		SE OF LINE ²¹ or S OF LINE ²¹ or SW OF LINE ²¹ or W OF	ENTIRE FIR
		LINE ²¹ or NW OF LINE ²¹ Nnn[nn] or Snn[nn] Wnnn[nn] or	
		Ennn[nn] – Nnn[nn] or Snn[nn] Wnnn[nn] or Ennn[nn] [– Nnn[nn] or Snn[nn] Wnnn[nn] or Ennn[nn]] [–	
		Nnn[nn] or Snn[nn] white [nn] or Ennn[nn]]]	WI 250NM OF TC CENTRE
		or	
		$W^{21,22}$ $Nnn[nn]$ or $Snn[nn]$ $Wnnn[nn]$ or $Ennn[nn] - Nnn[nn]$ or $Snn[nn]$ $Wnnn[nn]$ or $Ennn[nn] - Nnn[nn]$ or $Snn[nn]$ $Wnnn[nn]$ or $Ennn[nn] - [Nnn[nn]$ or $Snn[nn]$ $Wnnn[nn]$ or $Ennn[nn] - Nnn[nn]$ or $Snn[nn]$ $Wnnn[nn]$ or	
		Ennn[nn]]	
		or APRX nnKM WID LINE ²¹ BTN (or nnNM	
		WID LINE ²¹ BTN) Nnn[nn] or Snn[nn] Wnnn[nn] or Ennn[nn]	
		- Nnn[nn] or Snn[nn] Wnnn[nn] or Ennn[nn] [- Nnn[nn] or Snn[nn] Wnnn[nn] or	
		Ennn[nn]] [– Nnn[nn] or Snn[nn] Wnnn[nn] or Ennn[nn]]	
		or ENTIRE UIR	
		or ENTIRE FIR or	
		ENTIRE FIR/UIR or	
		ENTIRE CTA	
		Or ²³	
		WI nnKM 9or nnNM) OF Nnn[nn] or Snn[nn] Wnnn[nn] or Ennn[nn]	

		AN) volume II	I
Level (C) ²⁰ ,29	Flight level or altitude	[SFC/]FLnnn or [SFC/][n]nnnnM(or [SFC/]nnnnFT) or FLnnn/nnn or TOP FLnnn or [TOP] ABV FLnnn or [TOP]ABV[n]nnnnFT) [nnnn/]nnnnM (or [[n]nnnn/][n]nnnnFT) or [nnnnM/]FLnnn (or [[n]nnnnFT/]FLnnn) or ²³ TOP [ABV or BLW] FLnnn	FL180 SFC/FL070 SFC/3000M SFC/10000FT FL050/080 TOP FL390 ABV FL250 TOP ABV FL100 ABV 7000FT TOP ABV 9000FT TOP ABV 10000FT 3000M 2000/3000M 8000FT 6000/12000FT 2000M/FL150 10000FT/FL250 TOP FL500 TOP ABV FL500 TOP ABV FL500 TOP BLW FL450
Movement <i>or</i> expected movement (C)20,24	(direction and speed) with reference to one of the sixteen points of compass, or stationary	MOV N [nnKMH] or MOV NNE [nnKMH] or MOV NE [nnKMH] or MOV ENE [nnKMH] or MOV ESE [nnKMH] or MOV ESE [nnKMH] or MOV SSE [nnKMH] or MOV SSE [nnKMH] or MOV SSW [nnKMH] or MOV SSW [nnKMH] or MOV SW [nnKMH] or MOV WSW [nnKMH] or MOV WSW [nnKMH] or MOV WSW [nnKMH] or MOV WSW [nnKMH] or MOV NW [nnKMH] or MOV NNE [nnKMH] or MOV NNE [nnKMH] or MOV NNE [nnKT] or MOV NSE [nnKT] or MOV SEE [nnKT] or MOV SW [nnKT] or MOV WSW [nnKT] or MOV WSW [nnKT] or MOV WSW [nnKT] or MOV WSW [nnKT] or MOV NW [nnKT] or MOV NNW [nnKT] or STNIP	MOV SE MOV NNW MOV E 40KMH (MOV E 20KT) MOV WSW 20KT STNR
Changes in intensity (C) ²⁰	Expected changes in intensity	INTSF or WKN or NC	INSTF WKN NC
Forecast time (C) ²⁴	Indication of the forecast time of phenomenon	FCST AT nnnnZ	FCST AT 2200Z
TC forecast position (C) ²³	Forecast position of TC centre at the end of the validity period of the SIGMET message	TC CNETRE PSN Nnn[nn] Or Snn[nn] Wnnn[nn] or Ennn[nn]	TC CENTRE PSN N1030 E1600015

Forecast position	Forecast position of phenomenon at		– N30 W170
C) ^{20,24,25}	the end of the validity period of the SIGMET message	Nnn[nn] <i>or</i> Snn[nn] Wnnn[nn] <i>or</i> Ennn[nn]	N OF N30
		or FCST nnnnZ VA CLD	S OF S50 AND W OF
		APRX [nnKM WID LINE25 BTN	E170
		[nnNM WID LINE BTN)]	S OF N46 AND N OF N39
		Nnn[nn] <i>or</i> Snn[nn] Wnnn[nn] <i>or</i> Ennn[nn]	NE OF LINE N35 W020 –
		- Nnn[nn] or Snn[nn] Wnnn[nn] or Ennn[nn]	N45 W040
		[-Nnn[nn] or Snn[nn]	SW OF LINE N48 W020 –
		Wnnn[nn] or Ennn[nn]] [– Nnn[nn] or Snn[nn]	N43 E010 AND NE OF LINE N43 W020 – N38
		Wnnn[nn] or Ennn[nn]] [AND]26	E010
		or	WI N20 W090 – N05 W090
		FCST nnnnZ ENTIRE FIR24	– N10 W100 – N20 W100 – N20 W090
		or FCST nnnnZ	APRX 50KM WID LINE
		ENTIRE CTA24	BTN N64 W017 – N57
		or FCST nnnnZ NO VA EXP	W005 – N55 E010 – N55 E030
		Wnnn[nn] or	ENTIRE FIR
		Nnn[nn] Ennn[nn] or	ENTIRE UIR
		Snn[nn] Wnnn[nn] <i>or</i> Snn[nn] Ennn[nn]	ENTIRE FIR/UIR
		or N OF Nnn[nn] or	ENTIRE CTA
		S OF Nnn[nn] or	NO VA EVD
		N OF Snn[nn] <i>or</i> S OF Snn[nn]	NO VA EXP
		[AND] W OF Wnnn[nn] or	WI 30KM OF N6030 E02550
		E OF Wnnn[nn] or	
		W OF Ennn[nn] <i>or</i> E OF Ennn[nn]	
		or N OF Nnn[nn] or N OF	
		Snn[nn] AND S OF Nnn[nn] or S OF Snn[nn]	
		or W OF Wnnn[nn] or W OF	
		Ennn[nn] AND E OF Wnnn[nn] or E OF	
		Ennn[nn]	
		or	
		N OF LINE ²¹ or NE OF LINE ²¹ or E OF LINE ²¹ or	
		SE OF LINE ²¹ or S OF LINE ²¹ or SW OF LINE ²¹ or	
		W OF LINE ²¹ or NW OF LINE ²¹ Nnn[nn] <i>or</i> Snn[nn]	
		Wnnn[nn] or Ennn[nn] –	
		N[nn] or Snn[nn] Wnnn[nn] or Ennn[nn]	
ersion 4.3: 1 A	11011st 2018 A.D	PP 6-11	
181011 4.3: 1 A	ugust 2010 AF	1 0-11	

	MOS-MET	(IAN) Volume II	
	MOS-MET	or W127 Nnn[nn] or Snn[nn] Wnnn[nn] or Ennn[nn]] [AND N OF LINE21 or NE OF LINE21 or SO OF LINE21 or SE OF LINE21 or SW OF LINE21 or W OF LINE21 or SNn[nn] Wnnn[nn] or Snn[nn]	
Repetition of elements (C) ²⁷	Repetition of elements included in a SIGMET message for volcanic ash cloud or tropical cyclone	[AND] ²⁴	AND
OR			

OR

Cancellation of	Cancellation of	CNL SIGMET [n][n]n		CNL SIGMET 2
SIGMET $(C)^{28}$	SIGMET referring to	nnnnnn/nnnnnn		101200/101600
. ,	its identification			
		Or^{22}		CNL SIGMET A13
		CNL SIGMET		251030/251430 VA
		[n][n]n nnnnnn/nnnnnn [VA MOV TO nnnn FIR]		MOV TO YUDO FIR ²

- 1. See 4.1.
- 2. Fictitious location.
- 3. In accordance with 1.1.3 and 2.1.2.
- 4. See 2.1.3.
- 5. Used only when the message issued to indicate that a test or an exercise is taking place. When the word "TEST" or the abbreviation "EXER" is included, the message may contain information that should not be used operationally or will otherwise end immediately after the word "TEST".
- 6. In accordance with 1.1.4 and 2.1.4.
- 7. In accordance with 4.2.1 a).
- 8. In accordance with 4.2.4.
- 9. In accordance with 4.2.1 b).
- 10. In accordance with 4.2.2.
- 11. In accordance with 4.2.3.
- 12. Used for unnamed tropical cyclones.
- 13. In accordance with 4.2.5 and 4.2.6.
- 14. In accordance with 4.2.7.
- 15. In accordance with 4.2.8.
- 16. In accordance with 2.1.4.
- 17. In accordance with 4.2.1 c).
- 18 In accordance with 4.2.1 d).
- 19. The use of cumulonimbus (CB), and towering cumulus (TCU), is restricted to AIRMETs in accordance with 2.1.4.
- 20. In the case of the volcanic ash cloud or cumulonimbus clouds associated with a tropical cyclone covering more than one area within the FIR, these elements can be repeated, as necessary.
- 21. A straight line is to be used between two points drawn on a map in the Mercator projection or between two points which crosses lines of longitude at a constant angle.
- 22. The number of coordinates should be kept to a minimum and should not normally exceed seven.
- 23. Only for SIGMET messages for tropical cyclones.
- 24. The elements 'Forecast Time' and 'Forecast Position' are not to be used in conjunction with the element 'Movement or Expected Movement'.
- 25. The levels of the phenomena remain fixed throughout the forecast period.
- 26. Only for SIGMET messages for volcanic ash.
- 27. To be used for two volcanic ash clouds or two centres of tropical cyclones simultaneously affecting the FIR concerned.
- 28. End of the message (as the SIGMET/AIRMET message is being cancelled).
- 29. Only for SIGMET messages for radioactive cloud. When detailed information on the release is not available, a radius of up to 30 km (or 16 nautical miles) from the source may be applied; and a vertical extent from surface (SFC) to the upper limit of the flight information region/upper flight information region (FIR/UIR) or control area (CTA) is to be applied.

Table A6-1B. Template for special air-reports (uplink)

Key: M = inclusion mandatory, part of every message;

C = inclusion conditional, included whenever applicable;

= = a double line indicates that the text following it should be placed on the subsequent line.

Note.— The ranges and resolutions for the numerical elements included in special air-reports are shown in Table A6-4 of this appendix.

Element Detailed Content		Template ^{1,2}	Examples
Identification (M)	Message identification	ARS	ARS
Aircraft identification (M)	Aircraft radiotelephony call sign	nnnnn	VA812 ³
Phenomenon (M)	Description of observed phenomenon causing the issuance of the special air-report ⁴	TS TSGR SEV TURB SEV ICE SEV MTW HVY SS VA CLD VA [MT nnnnnnnnn]	TS TSGR SEV TURB SEV ICE SEV MTW HVY SS VA CLD VA VA MT ASHVAL5
		MOD ICE	MOD TURB MOD ICE
Observation time (M)	Time of observation of observed phenomenon	OBS AT nnnnZ	OBS AT 1210Z
Location (C)	Location (referring to latitude and longitude (in degrees and minutes)) of observed phenomenon	NnnnnWnnnnn or NnnnnEnnnnn or SnnnnWnnnnn or SnnnnEnnnnn	N2020W07005 S4812E01036
Level (C)	Flight level or altitude of observed phenomenon	FLnnn or FLnnn/nnn or nnnnM (or [n]nnnnFT)	FL390 FL180/210 3000M 12000FT

- 1. No wind and temperature to be uplinked to other aircraft in flight in accordance with 3.2.
- 2. See 3.1.
- 3. Fictitious call sign.
- 4. In the case of special air-report for volcanic ash cloud, the vertical extent (if observed) and name of the volcano (if known) can be used.
- 5. Fictitious location.

Table A6-2. Template for aerodrome warnings

Key: M = inclusion mandatory, part of every message;

C = inclusion conditional, included whenever applicable.

Note 1.— The ranges and resolutions for the numerical elements included in aerodrome warnings are shown in Table A6-4 of this appendix.

Note 2.— The explanations for the abbreviations can be found in the Procedures for Air Navigation Services — ICAO Abbreviations and Codes (*PANS-ABC*, *Doc 8400*).

Element	Detailed content	Template(s)	Examples
Location indicator of the aerodrome (M)	Location indicator of the aerodrome	nnnn	YUCC ¹
Identification of the type of message (M)	Type of message and sequence number	AD WRNG [n]n	AD WRNG 2
Validity period (M)	Day and time of validity period in UTC	VALID nnnnnn/nnnnnn	VALID 211230/211530
IF THE AERODROME WARNIN	IG IS TO BE CANCELLED, SEE DETAILS		
Phenomenon (M) ²	Description of phenomenon causing the issuance of the aerodrome warning	TC³ nnnnnnnnn or [HVY] TS or GR or [HVY] DS or SA or DU or SFC WSPD nn[n]MPS MAX nn[n] (SFC WSPD nn[n]KT MAX nn[n]) or SFC WIND nnn/nn[n]MPS MAX nn[n] (SFC WIND nnn/nn[n]KT MAX nn[n]) or SFC WIND nnn/nn[n]KT MAX nn[n]) or SQ or TSUNAMI or VA [DEPO] or TOX CHEM or Free text up to 32 characters 5	TC ANDREW HVY SN 25CM SFC WSPD 20MPS MAX 30 VA TSUNAMI
Observed or forecast phenomenon (M)	Indication whether the information is observed and expected to continue, or forecast	OBS [AT nnnnZ] <i>or</i> FCST	OBS AT 1200Z OBS
Changes in intensity (C)	Expected changes in intensity	INTSF or WKN or NC	WKN
OR	•		
Cancellation of aerodrome warning ⁶	Cancellation of aerodrome warning referring to its identification	CNL AD WRNG [n]n nnnnnn/nnnnnn	CNL AD WRNG 2 211230/211530 ⁶

^{1.} Fictitious location.

^{2.} One phenomenon or a combination thereof, in accordance with 5.1.3.

- 3. In accordance with 5.1.3.
- 4. 5. 6.
- (Reserved)
 In accordance with 5.1.4.
 End of the message (as the aerodrome warning is being cancelled).

Table A6-3. Template for wind shear warnings

Key: M = inclusion mandatory, part of every message;

C = inclusion conditional, included whenever applicable.

Note 1.— The ranges and resolutions for the numerical elements included in wind shear warnings are shown in Table A6-4 of this appendix.

Note 2.— The explanations for the abbreviations can be found in the Procedures for Air Navigation Services — ICAO Abbreviations and Codes (*PANS-ABC*, *Doc 8400*).

Element	Detailed content	Template(s)	Examples
Location indicator of the	Location indicator of the aerodrome	nnnn	YUCC ¹
aerodrome (M)	Economic maleuror of the acroarome		
Identification of the type of	Type of message and sequence	WS WRNG [n]n	WS WRNG 1
message (M)	number		
Time of origin and validity period (M)	Day and time of issue and, where	nnnnnn [VALID TL nnnnnn] <i>or</i>	211230 VALID TL 211330
\$ 71 ()	applicable, validity period in UTC	[VALID nnnnnn/nnnnnn]	
		,	221200 VALID 221215/221315
IF THE WIND SHEAR WARNIN	IG IS TO BE CANCELLED, SEE DI	ETAILS AT THE END OF THE TEMPLATE.	•
Phenomenon (M)	Identification of the phenomenon and	[MOD] or [SEV] WS IN APCH or	WS APCH RWY12
	its location	[MOD] or [SEV] WS [APCH] RWYnnn	MOD WS RWY34
		or	
		[MOD] or [SEV] WS IN CLIMB-OUT	WS IN CLIMB-OUT
		or	
		[MOD] or [SEV] WS CLIMB-OUT RWYnnn or	
		MBST IN APCH or	MBST APCH RWY26
		MBST [APCH] RWYnnn	
		or	
		MBST IN CLIMB-OUT or	
		MBST CLIMB-OUT RWYnnn	MBST IN CLIMB-OUT
Observed, reported or forecast	Identification whether the	REP AT nnnn nnnnnnnn or	REP AT 1510 B747
phenomenon (M)	phenomenon is observed or reported	OBS [AT nnnn] or	OBS AT 1205
	and expected to continue or forecast	FCST	FCST
Details of the phenomenon (C) ²	Description of phenomenon causing	SFC WIND: nnn/nnMPS (or nnn/nnKT) nnnM	SFC WIND: 320/5MPS
	the issuance of the wind shear	(nnnFT)-WIND: nnn/nnMPS (or nnn/nnKT)	60M-WIND: 360/13MPS
	warning		(SFC WIND: 320/10KT
		or	200FT-WIND: 360/26KT)
		nnKMH (or nnKT) LOSS nnKM (or nnNM)	60KMH LOSS 4KM
		FNA RWYnn	FNA RWY13
			(30KT LOSS 2NM
		or	FNA RWY13)
		nnKMH (or nnKT) GAIN nnKM (or nnNM)	
		FNA RWYnn	
OR	1	paracett a min	1
			CNL WS WRNG
Cancellation of wind shear warning ³	Cancellation of wind shear warning	CNL WS WRNG [n]n nnnnnn/nnnnn	1211230/211330 ³

- Fictitious location.
 Additional provisions in 6.2.3.
 End of the message (as the wind shear warning is being cancelled).

Table A6-4. Ranges and resolutions for the numerical elements included in volcanic ash and tropical cyclone advisory messages, SIGMET messages and aerodrome and wind shear warnings)

Element as specified in Appe	Range	Range		Resolution	
Summit elevation:	M FT	000 – 8 100 000 – 27 000		1	
Advisory number:	for VA (index)* for TC (index)*	000 – 2 000 00	- 99	1	
Maximum surface wind:	MPS KT	00 – 99 00 – 199		1 1	
Central pressure:	hPa	850 – 1 050		1	
Surface wind speed:	MPS KT	15 – 49 30	- 99	1	
Surface visibility:	M M	0000 0800 – 5 000	- 0750	50 100	
Cloud: height of base:	M FT	000 000 – 1 000	- 300	30 100	
Cloud: height of top:	M M FT FT	000 - 2 970 3 000 - 20 000 000 - 9 900 10 000	- 60 000	30 300 100 1 000	
Latitudes:	° (degrees) ′ (minutes)	00	- 90 - 60	1	
Longitudes:	° (degrees) ′ (minutes)	000 00	- 180 - 60	1	
Flight levels:	· · · · · ·	000	- 650	10	
Movement:	KMH KT	0 – 300 0 – 150		10 5	

Example A6-1: SIGMET message and the corresponding cancellations

SIGMET

Cancellation of SIGMET

YUDD SIGMET 2 VALID 101200/101600 YUSO – YUDD SHANLON FIR/UIR OBSC TS FCST S OF N54 AND E OF W012 TOP FL390 MOV E 20KT WKN YUDD SIGMET 3 VALID 101345/101600 YUSO – YUDD SHANLON FIR/UIR CNL SIGMET 2 101200/101600

Example A6-2: SIGMET message for tropical cyclone

YUCC SIGMET 3 VALID 251600/252200 YUDO -

YUCC AMSWELL FIR TC GLORIA PSN N2706 W07306 CB OBS AT 1600Z N2706 W07306 CB TOP FL500 NC FCST AT 2200Z TC CENTRE PSN N2740 W07345

Meaning:

The third SIGMET message issued for the AMSWELL* flight information region (identified by YUCC Amswell area control centre) by the Donlon/International* meteorological watch office (YUDO) since 0001 UTC; the message is valid from 1600 UTC to 2200 UTC on the 25th of the month; tropical cyclone Gloria at 27 degrees 6 minutes north and 73 degrees 6 minutes west; cumulonimbus was observed at 1600 UTC within 250 nautical miles of the centre of the tropical cyclone with top at flight level 500; no changes in intensity are expected; at 2200 UTC the centre of the tropical cyclone is forecaste to be located at 27 degrees 40 minutes north and 73 degrees 45 minutes west.

* Fictitious locations

Example A6-3: SIGMET message for volcanic ash

YUDD SIGMET 2 VALID 211100/211700 YUSO –

YUDD SHANLON FIR/UIR VA ERUPTION MT ASHVAL PSN S1500 E07348 VA CLD OBS AT 1100Z APRX 50KM WID LINE BTN S1500 E07348 - S1530 E07642 FL310/450 INSTF FCST AT 1700Z APRX 50KM WID LINE BTN S1506 E07500 - S1518 E08112 - S1712 E08330

Meaning:

The second SIGMET message issued for the SHANLON* flight information region (identified by YUDD Shanlon area control centre/upper flight information region) by the Shanlon/International* meteorological watch office (YUSO) since 0001 UTC; the message is valid from 1100 UTC to 1700 UTC on the 21st of the month; volcanic ash eruption of Mount Ashval* located at 15 degrees south and 73 degrees 48 minutes east; volcanic ash cloud observed at 1100 UTC in an approximate 50km wide line between 15 degrees south and 73 degrees 48 minutes east, and 15 degrees 30 minutes south and 76 degrees 42 minutes east; between flight levels 310 and 450, intensifying at 1700 UTC the volcanic ash cloud is forecast to be located in an approximately 50km wide line between 15 degrees 6 minutes south and 75 degrees east, 15 degrees 18 minutes south and 81 degrees 12 minutes east and 17 degrees 12 minutes south and 83 degrees 30 minutes east.

* Fictitious locations

Example A6-4: SIGMET message for radioactive cloud

YUCC SIGMET 2 VALID 201200/201600 YUDO -

YUCC AMSWELL FIR RDOACT CLD OBS AT 1155Z WI S5000 W14000 – S5000 W13800 – S5200 W13800 – S5200 W14000 – S5000 W14000 SFC/FL100 WKN FCST AT 1600Z WI S5200 W14000 -S5200 W13800 – S5300 W13800 – S5300 W14000 – S5200 W14000

Meaning

The second SIGMET message issued for the AMSWELL* flight information region (identified by YUCC Amswell area control centre) by the Donlon/International* meteorological watch office (YUDO) since 0001 UTC; the message is valid from 1200 UTC to 1600 UTC on the 20th of the month; radioactive cloud was observed at 1155 UTC within an area bounded by 50 degrees 0 minutes south 140 degrees 0 minutes west to 52 degrees 0 minutes south 138 degrees 0 minutes west to 52 degrees 0 minutes south 140 degrees 0 minutes west to 50 degrees 0 minutes south 140 degrees 0 minutes west and between the surface and flight level 100; the radioactive cloud is expected to remain stationary and to weaken in intensity; at 1600 UTC the radioactive cloud is forecast to be located within an area bounded by 52 degrees 0 minutes south 140 degrees 0 minutes west to 52 degrees 0 minutes south 138 degrees 0 minutes west to 53 degrees 0 minutes south 140 degree 0 minutes west to 53 degrees 0 minutes south 140 degree 0 minutes west to 53 degrees 0 minutes south 140 degree 0 minutes west to 53 degrees 0 minutes south 140 degree 0 minutes west to 53 degrees 0 minutes south 140 degree 0 minutes west to 53 degrees 0 minutes south 140 degree 0 minutes west to 53 degrees 0 minutes south 140 degree 0 minutes west to 53 degrees 0 minutes south 140 degrees 0 minutes west to 53 degrees 0 minutes south 140 degrees 0 minutes west to 53 degrees 0 minutes south 140 degrees 0 minutes west to 53 degrees 0 minutes south 140 degrees 0 minutes west to 53 degrees 0 minutes south 140 degrees 0 minutes west to 53 degrees 0 minutes south 140 degrees 0 minutes west to 53 degrees 0 minutes south 140 degrees 0 minutes west to 53 degrees 0 minutes south 140 degrees 0 minutes west to 53 degrees 0 minutes south 140 degrees 0 minutes west to 53 degrees 0 minutes west to 54 degrees 0 minutes west to 55 degrees 0 minutes west to 56 degrees 0 minutes west to 57 degrees 0 minutes west to 58 degrees 0 minutes west to 58 degrees 0 minutes west to 59 degrees 0 minutes west to 59 degre

* Fictitious location

Example A6-5: SIGMET message for severe turbulence

YUCC SIGMET 5 VALID 221215/221600 YUDO -

YUCC AMSWELL FIR SEV TURB OBS AT 1210Z N2020 W07005 FL250 INTSF FCST AT 1600Z S OF N2020 AND E OF W06950

Meaning:

The fifth SIGMET message issued for the AMSWELL* flight information region (identified by YUCC Amswell area control centre) by the Donlon/International* meteorological watch office (YUDO) since 0001 UTC; the message is valid from 1215 UTC to 1600 UTC on the 22nd of the month; severe turbulence was observed at 1210 UTC over 20 degrees 20 minutes north and 70 degrees 5 minutes west at flight level 250; the turbulence is expected to strength in intensity; at 1600 UTC the severe turbulence is forecast to be located south of 20 degrees 20 minutes north and east of 69 degrees 50 minutes west.

* Fictitious locations

Example A6-6: AIRMET message for moderate mountain wave

(Reserved)

Appendix:7 Technical Specifications Related to Aeronautical Climatological Information

(See Chapter 8 of Vol II of MOS-MET(IAN).)

1 PROCESSING OF AERONAUTICAL CLIMATOLOGICAL INFORMATION

1.1.1 Meteorological observations for regular and alternate aerodromes shall be collected, processed and stored in a form suitable for the preparation of aerodrome climatological information.

2 EXCHANGE OF AERONAUTICAL CLIMATOLOGICAL INFORMATION

2.1.1 The MET Service Provider shall provide standard aeronautical climatological information to meteorological authorities, operators and other aeronautical users requesting for it.

3 CONTENT OF AERONAUTICAL CLIMATOLOGICAL INFORMATION

3.1 Aerodrome climatological tables

- 3.1.1 An aerodrome climatological table shall give as applicable:
 - a) mean values and variations therefrom, including maximum and minimum values, of meteorological elements (for example, of air temperature); and/or
 - b) the frequency of occurrence of present weather phenomena affecting flight operations at the aerodrome (for example, of sandstorms); and/or
 - c) the frequency of occurrence of specified values of one, or of a combination of two or more, elements (for example, of a combination of low visibility and low cloud).
- 3.1.2 Aerodrome climatological tables shall include information required for the preparation of aerodrome climatological summaries in accordance with 3.2.

3.2 Aerodrome climatological summaries

- 3.2.1 Aerodrome climatological summaries shall cover:
 - a) frequencies of the occurrence of runway visual range/visibility and/or height of the base of the lowest cloud layer of BKN or OVC extent below specified values at specified times;
 - b) frequencies of visibility below specified values at specified times;

- c) frequencies of the height of the base of the lowest cloud layer of BKN or OVC extent below specified values at specified times;
- d) frequencies of occurrence of concurrent wind direction and speed within specified ranges;
- e) frequencies of surface temperature in specified ranges of 5°C at specified times; and
- f) mean values and variations there from, including maximum and minimum values of meteorological elements required for operational planning purposes, including take-off performance calculations.

Note.— Models of climatological summaries related to a) to e) are given in WMO Publication No. 49, Technical Regulations, Volume II, C.3.2

Appendix:8 Technical Specifications Related to Service for Operators and Flight Crew Members

(See Chapter 9 of MOS-MET(IAN) Volume II.)

Note.— Specifications related to flight documentation (including the model charts and forms) are given in Appendix 1.

1 MEANS OF SUPPLY AND FORMAT OF METEOROLOGICAL INFORMATION

- 1.1 Meteorological information shall be supplied to operators and flight crew members by means of an automated pre-flight information system (e.g. secured internet system) providing self-briefing and flight documentation facilities while retaining access by operators and aircrew members to consultation, as necessary, with the aerodrome meteorological office, in accordance with 5.1. For operators opting not to use the pre-flight information system, the following means (not implying priorities) of supplying meteorological information shall remain
 - a) written or printed material, including specified charts and forms;
 - b) data in digital form;
 - c) briefing;
 - d) consultation; or
 - e) display
- 1.2 For information already present in the established pre-flight information system, the MET Service Provider in consultation with the operator, shall determine:
 - a) the type and format of meteorological information to be supplied; and
 - b) methods and means of supplying that information.

- 1.3 On request by the operator, the meteorological information supplied for flight planning shall include data for the determination of the lowest usable flight level.
- 1.4 The MET Service Provider shall determine the content of the pre-flight information system in consultation with the operator.

2 SPECIFICATIONS RELATED TO INFORMATION FOR PRE-FLIGHT PLANNING AND IN-FLIGHT RE-PLANNING

- 2.1 (Reserved)
- 2.2 (Reserved)
- 2.3 (Reserved)

3 SPECIFICATIONS RELATED TO BRIEFING AND CONSULTATION

- 3.1 Information required to be displayed
- 3.1.1 The material displayed shall be readily accessible to the flight crew members or other flight operations personnel concerned.

4 SPECIFICATIONS RELATED TO FLIGHT DOCUMENTATION

4.1 Presentation of information

4.1.1 The flight documentation related to forecasts of upper wind and upper-air temperature and SIGWX phenomena shall be presented in the form of charts.

Note.— Models of charts and forms for use in the preparation of flight documentation are given in Appendix 1. These models and methods for their completion are developed by the World Meteorological Organization on the basis of relevant operational requirements stated by the International Civil Aviation Organization.

4.1.2 The flight documentation related to concatenated route-specific upper wind and upper-air temperature forecasts should be provided as agreed between the meteorological authority and the operator concerned.

Note.—Guidance on the design, formulation and use of concatenated charts is given in the Manual of Aeronautical Meteorological Practice (Doc 8896).

- 4.1.3 METAR and SPECI (including trend forecasts as issued in accordance with regional air navigation agreement), TAF, SIGMET, and volcanic ash, tropical cyclone and space weather advisory information shall be presented in accordance with the templates in Appendices 1, 2, 3, 5 and 6. Such meteorological information received from other meteorological offices shall be included in flight documentation without change.
 - Note.— Examples of the form of presentation of METAR/SPECI and TAF are given in Appendix 1.
- 4.1.4 The location indicators and the abbreviations used shall be explained in the flight documentation.
- 4.1.5 The forms and the legend of charts included in flight documentation shall be printed in English. Where appropriate, approved abbreviations should be used. The units employed for each element should be indicated; they should be in accordance with Annex 5.

4.2 Charts in flight documentation

- 4.2.1 Characteristics of charts
- 4.2.1.1 Charts included in flight documentation shall have a high standard of clarity and legibility and should have the following physical characteristics:
 - a) for convenience, the largest size of charts should be about 42 × 30 cm (standard size A3) and the smallest size should be about 21 × 30 cm (standard size A4). The choice between these sizes should depend on the route lengths and the amount of detail that needs to be given in the charts as agreed between the meteorological Service Provider and the users concerned;
 - b) major geographical features, such as coastlines, major rivers and lakes should be depicted in a way that makes them easily recognizable;
 - c) for charts prepared by computer, meteorological data should take preference over basic chart information, the former cancelling the latter wherever they overlap;
 - d) major aerodromes should be shown as a dot and identified by the first letter of the name of the city the aerodrome serves as given in Table AOP of the relevant regional air navigation plan;
 - e) a geographical grid should be shown with meridians and parallels represented by dotted lines at each 10° latitude and longitude; dots should be spaced one degree apart;
 - f) latitude and longitude values should be indicated at various points throughout the charts (i.e. not only at the edges); and
 - g) labels on the charts for flight documentation should be clear and simple and should present the name of the world area forecast centre or, for non-WAFS products, the originating centre, the type of chart, date and valid time and, if necessary, the types of units used in an unambiguous way.
- 4.2.1.2 Meteorological information included in flight documentation shall be represented as follows:

- a) winds on charts shall be depicted by arrows with feathers and shaded pennants on a sufficiently dense grid;
- b) temperatures shall be depicted by figures on a sufficiently dense grid;
- c) wind and temperature data selected from the data sets received from a world area forecast centre shall be depicted in a sufficiently dense latitude/longitude grid; and
- d) wind arrows shall take precedence over temperatures and either shall take precedence over chart background.
- 4.2.1.3 For short-haul flights, charts shall be prepared covering limited areas at a scale of $1:15 \times 106$ as required.
- 4.2.2 Set of charts to be provided
- 4.2.2.1 The minimum number of charts for flights between flight level 250 and flight level 630 shall include a high-level SIGWX chart (flight level 250 to flight level 630) and a forecast 250 hPa wind and temperature chart. The actual charts provided for preflight and in-flight planning and for flight documentation shall be as agreed between the MET Service Provider and users concerned.
- 4.2.2.2 The set of charts to be provided under the world area forecast system for flights below flight level 250 shall be as agreed between meteorological Service Provider and other users.
- 4.2.3 Set Height indications

In flight documentation, height indications shall be given as follows:

- a) all references to en-route meteorological conditions, such as height indications of upper winds, turbulence or bases and tops of clouds, shall preferably be expressed in flight levels; they may also be expressed in pressure, altitude or, for low-level flights, height above ground level; and
- b) all references to aerodrome meteorological conditions, such as height indications of the bases of clouds, shall be expressed in height above the aerodrome elevation.
- 4.3 Specifications related to low-level flights
- 4.3.1 In chart form
- 4.3.1.3 (Reserved)
- 4.3.2 In abbreviated plain language
- 4.3.2.4 (Reserved)

5 SPECIFICATIONS RELATED TO AUTOMATED PRE-FLIGHT INFORMATION SYSTEMS FOR BRIEFING, CONSULTATION, FLIGHT PLANNING AND FLIGHT DOCUMENTATION

5.1 Access to the systems

Automated pre-flight information systems providing self-briefing facilities shall provide for access by operators and flight crew members to consultation, as necessary, with an aerodrome meteorological office by telephone or other suitable telecommunications means.

5.2 Detailed specifications of the systems

Automated pre-flight information systems for the supply of meteorological information for self-briefing, pre-flight planning and flight documentation shall:

- a) provide for the continuous and timely updating of the system database and monitoring of the validity and integrity of the meteorological information stored:
- b) permit access to the system by operators and flight crew members and also by other aeronautical users concerned through suitable telecommunications means;
- c) use access and interrogation procedures based on abbreviated plain language and, as appropriate, ICAO location indicators, and aeronautical meteorological code data-type designators prescribed by the WMO, or based on a menu-driven user interface, or other appropriate mechanisms as agreed between the meteorological authority and the operators concerned; and
- d) provide for rapid response to a user request for information.

Note.—ICAO abbreviations and codes and location indicators are given respectively in the Procedures for Air Navigation Services — ICAO Abbreviations and Codes (*PANS-ABC*, *Doc 8400*) and Location Indicators (*Doc 7910*). Aeronautical meteorological code data-type designators are given in the WMO Publication No. 386, Manual on the Global Telecommunication System.

6 SPECIFICATIONS RELATED TO INFORMATION FOR AIRCRAFT IN FLIGHT

6.1 Supply of information requested by an aircraft in flight

If an aircraft in flight requests meteorological information, the aerodrome meteorological office which receives the request shall arrange to supply the information with the assistance, if necessary, of another aerodrome meteorological office or meteorological watch office.

6.2 Information for in-flight planning by the operator

Meteorological information for planning by the operator for aircraft in flight shall be supplied during the period of the flight and shall normally consist of any or all of the following:

- a) METAR and SPECI (including trend forecasts as issued in accordance with regional air navigation agreement;
- b) TAF and amended TAF;
- c) SIGMET and special air-reports relevant to the flight, unless the latter have been the subject of a SIGMET message;
- d) upper wind and upper-air temperature information;
- e) volcanic ash and tropical cyclone advisory information relevant to the flight; and
- f) other meteorological information in alphanumeric or graphical form as agreed between the meteorological authority and the operator concerned. The Service Provider shall forward requests by operators for new types/formats of meteorological information to the meteorological authority for consideration and arrangement.

Note.— Guidance on the display of graphical information in the cockpit is provided in the Manual of Aeronautical Practice (Doc 8896).

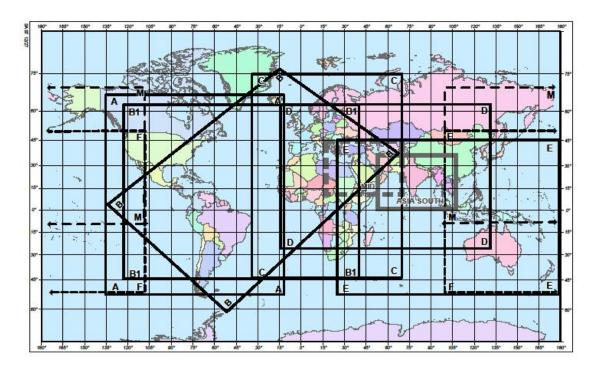


CHART	LATITUDE	LONGITUDE	CHART	LATITUDE	LONGITUDE
A	N6700	W13724	D	N6300	W01500
A	N6700	W01236	D	N6300	E13200
A	S5400	W01236	D	S2700	E13200
A	S5400	W13724	D	S2700	W01500
ASIA	N3600	E05300	E	N4455	E02446
ASIA	N3600	E10800	E	N4455	E18000
ASIA	0000	E10800	E	S5355	E18000
ASIA	0000	E05300	E	S5355	E02446
В	N0304	W13557	F	N5000	E10000
В	N7644	W01545	F	N5000	W11000
В	N3707	E06732	F	S5242	W11000
В	S6217	W05240	F	S5242	E10000
B1	N6242	W12500	M	N7000	E10000
B1	N6242	E04000	M	N7000	W11000
B1	S4530	E04000	M	S1000	W11000
B1	S4530	W12500	M	S1000	E10000
C	N7500	W03500	MID	N4400	E01700
C	N7500	E07000	MID	N4400	E07000
C	S4500	E07000	MID	N1000	E07000
C	S4500	W03500	MID	N1000	E01700

 $\label{eq:second-equation} \textbf{Figure A8-1. Fixed areas of coverage of WAFS forecasts in chart form -- Mercator projection}$

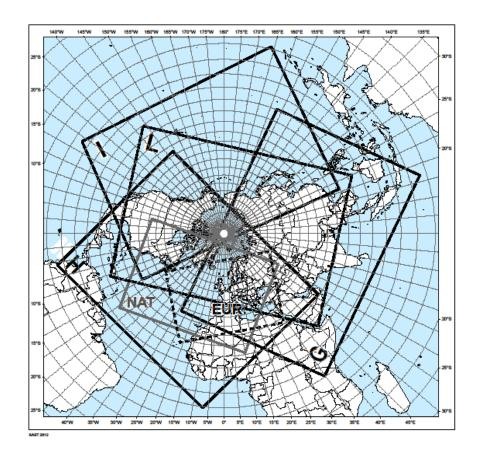
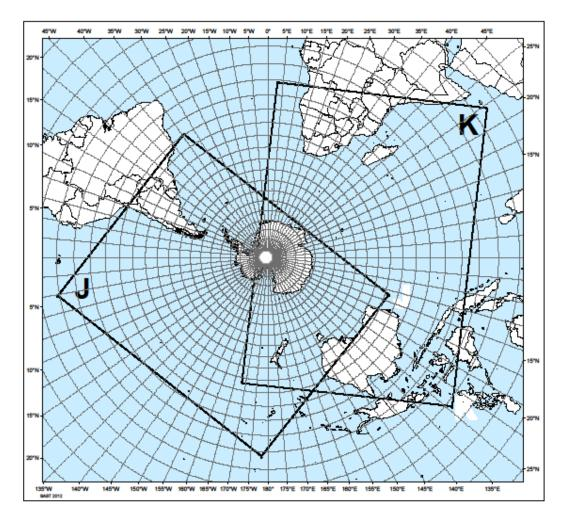


CHART	LATITUDE	LONGITUDE	CHART	LATITUDE	LONGITUDE
EUR	N4633	W05634	I	N1912	E11130
EUR	N5842	E06824	I	N3330	W06012
EUR	N2621	E03325	I	N0126	W12327
EUR	N2123	W02136	I	S0647	E16601
G	N3552	W02822	L	N1205	E11449
G	N1341	E15711	L	N1518	E04500
G	S0916	E10651	L	N2020	W06900
G	S0048	E03447	L	N1413	W14338
Н	N3127	W14836	NAT	N4439	W10143
Н	N2411	E05645	NAT	N5042	E06017
Н	S0127	W00651	NAT	N1938	E00957
Н	N0133	W07902	NAT	N1711	W05406

Figure A8-2. Fixed areas of coverage of WAFS forecasts in chart form — Polar stereographic projection (northern hemisphere)



LATITUDE	LONGITUDE
S0318	W17812
N0037	W10032
S2000	W03400
S2806	E10717
N1255	E05549
N0642	E12905
S2744	W16841
S1105	E00317
	S0318 N0037 S2000 S2806 N1255 N0642 S2744

Figure A8-3. Fixed areas of coverage of WAFS forecasts in chart form — Polar stereographic projection (southern hemisphere)

Appendix:9

Technical Specifications Related to Information for Air Traffic Services, Search and Rescue Services and Aeronautical Information Services

(See Chapter 10 of MOS-MET(IAN) Volume II)

1 INFORMATION TO BE PROVIDED FOR AIR TRAFFIC SERVICES UNITS

1.1 List of information for the aerodrome control tower

The following meteorological information shall be supplied, as necessary, to an aerodrome control tower by its associated aerodrome meteorological office:

- a) local routine reports and local special reports, METAR, SPECI, TAF, trend forecasts and amendments thereto, for the aerodrome concerned;
- b) SIGMET information, wind shear warnings and alerts and aerodrome warnings;
- c) any additional meteorological information agreed upon locally, such as forecasts of surface wind for the determination of possible runway changes;
- d) information received on volcanic ash cloud, for which a SIGMET has not already been issued; and
- e) information received on pre-eruption volcanic activity and/or a volcanic eruption.

1.2 List of information for the approach control unit

The following meteorological information shall be supplied, as necessary, to an approach control unit by its associated aerodrome meteorological office:

- a) local routine reports and local special reports, METAR, SPECI, TAF, trend forecasts and amendments thereto, for the aerodrome(s) with which the approach control unit is concerned;
- b) SIGMET information, wind shear warnings and alerts and appropriate special air-reports for the airspace with which the approach control unit is concerned and aerodrome warnings;
- c) any additional meteorological information agreed upon locally;
- d) information received on volcanic ash cloud, for which a SIGMET has not already been issued; and
- e) information received on pre-eruption volcanic activity and/or a volcanic eruption.

1.3 List of information for the area control centre and flight information centre

The following meteorological information shall be supplied, as necessary, to an area control centre or a flight information centre by its associated meteorological watch office:

- METAR and SPECI, including current pressure data for aerodromes and other locations, TAF and trend forecasts and amendments thereto, covering the flight information region or the control area and, if required by the flight information centre or area control centre, covering aerodromes in neighbouring flight information regions, as determined by regional air navigation agreement;
- b) forecasts of upper winds, upper-air temperatures and significant en-route weather phenomena and amendments thereto, particularly those which are likely to make operation under visual flight rules impracticable, SIGMET information and appropriate special air-reports for the flight information region or control area and, if determined by regional air navigation agreement and required by the flight information centre or area control centre, for neighbouring flight information regions;
- c) any other meteorological information required by the flight information centre or area control centre to meet requests from aircraft in flight; if the information requested is not available in the associated meteorological watch office, that office shall request the assistance of another meteorological office in supplying it;
- d) information received on volcanic ash cloud, for which a SIGMET has not already been issued;
- e) information received concerning the release of radioactive materials into the atmosphere;
- f) tropical cyclone advisory information issued by a TCAC in its area of responsibility;
- g) volcanic ash advisory information issued by a VAAC in its area of responsibility; and
- h) information received on pre-eruption volcanic activity and/or a volcanic eruption.

1.4 Supply of information to aeronautical telecommunications stations

Where necessary for flight information purposes, current meteorological reports and forecasts shall be supplied to designated aeronautical telecommunication stations. A copy of such information shall be forwarded, if required, to the flight information centre or the area control centre.

1.5 Format of information

- 1.5.1 Local routine reports and local special reports, METAR, SPECI, TAF, trend forecasts, SIGMET information, upper wind and upper-air temperature forecasts and amendments thereto shall be supplied to air traffic services units in the form in which they are prepared, disseminated to other aerodrome meteorological offices or meteorological watch offices received from other aerodrome meteorological offices or meteorological watch offices unless otherwise agreed locally.
- 1.5.2 When computer-processed upper-air data for grid points are made available to air traffic services units in digital form for use by air traffic services computers, the contents, format and transmission arrangements shall be as agreed between the meteorological authority and the appropriate ATS authority concerned. The data shall be supplied as soon as is practicable after the processing of the forecasts has been completed.

2 INFORMATION TO BE PROVIDED FOR SEARCH AND RESCUE SERVICES UNITS

2.1 List of information

Information to be supplied to rescue coordination centres shall include the meteorological conditions that existed in the last known position of a missing aircraft and along the intended route of that aircraft with particular reference to:

- a) significant en-route weather phenomena;
- b) cloud amount and type, particularly cumulonimbus; height indications of bases and tops;
- c) visibility and phenomena reducing visibility;
- d) surface wind and upper wind;
- e) state of ground, in particular, any flooding;
- f) sea-surface temperature, state of the sea and ocean currents, if relevant to the search area; and
- g) sea-level pressure data.

2.2 Information to be provided on request

- 2.2.1 On request from the rescue coordination centre, the Meteorological Watch Office shall arrange to obtain details of the flight documentation which was supplied to the missing aircraft, together with any amendments to the forecast which were transmitted to the aircraft in flight.
- 2.2.2 To facilitate search and rescue operations, the Meteorological Watch Office shall, on request, supply:
 - a) complete and detailed information on the current and forecast meteorological conditions in the search area; and

- b) current and forecast conditions en route, covering flights by search aircraft from and returning to the aerodrome from which the search is being conducted.
- 2.2.3 On request from the rescue coordination centre, the Meteorological Watch Office shall supply or arrange for the supply of meteorological information required by ships undertaking search and rescue operations.

3 INFORMATION TO BE PROVIDED FOR AERONAUTICAL INFORMATION SERVICES UNITS

3.1 **List of information**

The following information shall be supplied, as necessary, to an aeronautical information services unit:

- a) information on meteorological service for international air navigation, intended for inclusion in the aeronautical information publication(s) concerned:
- b) information necessary for the preparation of NOTAM or ASHTAM including, in particular, information on:
 - 1) the establishment, withdrawal and significant changes in operation of aeronautical meteorological services. This information is required to be provided to the aeronautical information services unit sufficiently in advance of the effective date to permit issuance of NOTAM;
 - 2) the occurrence of volcanic activity; and

 Note.— The specific information required is given in Chapter 3, 3.3.2 and
 Chapter 4, 4.8.
 - 3) release of radioactive materials into the atmosphere; and Note.— The specific information required is given in Chapter 3, 3.4.2 g).
- c) information necessary for the preparation of aeronautical information circulars including, in particular, information on:
 - 1) expected important changes in aeronautical meteorological procedures, services and facilities provided; and
 - 2) effect of certain weather phenomena on aircraft operations.

Appendix:10 Technical Specifications Related to Requirements For and Use of Communications

(See Chapter 11 of MOS-MET(IAN) Volume II.)

1 SPECIFIC REQUIREMENTS FOR COMMUNICATIONS

1.1 Required transit times of meteorological information

AFTN messages and bulletins containing operational meteorological information shall achieve transit times of less than 5 minutes, unless otherwise determined to be lower by regional air navigation agreement.

1.2 Grid point data for ATS and operators

- 1.2.1 When upper-air data for grid points in digital form are made available for use by air traffic services computers, the transmission arrangements shall be as agreed between the meteorological authority and the appropriate ATS authority concerned.
- 1.2.2 When upper-air data for grid points in digital form are made available to operators for flight planning by computer, the transmission arrangements shall be as agreed between the WAFC concerned, the meteorological authority and the operators concerned.

2 USE OF AERONAUTICAL FIXED SERVICE COMMUNICATIONS AND THE PUBLIC INTERNET

2.1 Meteorological bulletins in alphanumeric format

2.1.1 Composition of bulletins

Whenever possible, exchanges of operational meteorological information shall be made in consolidated bulletins of the same types of meteorological information.

2.1.2 Filing times of bulletins

Meteorological bulletins required for scheduled transmissions shall be filed regularly and at the prescribed scheduled times. METAR shall be filed for transmission not later than 5 minutes after the actual time of observation. TAF shall be filed for transmission not earlier than one hour prior to the beginning of validity period.

2.1.3 Heading of bulletins

Meteorological bulletins containing operational meteorological information to be transmitted via the aeronautical fixed service or the public Internet shall contain a heading consisting of:

- a) an identifier of four letters and two figures;
- b) the ICAO four-letter location indicator corresponding to the geographical location of the meteorological office originating or compiling the meteorological bulletin;
- c) a day-time group; and
- d) if required, a three-letter indicator.

Note 1.— Detailed specifications on format and contents of the heading are given in WMO Publication No. 386, *Manual on the Global Telecommunication System*, Volume I and are reproduced in the *Manual of Aeronautical Meteorological Practice* (Doc 8896).

Note 2.— ICAO location indicators are listed in *Location Indicators* (Doc 7910).

2.1.4 Structure of bulletins

Meteorological bulletins containing operational meteorological information to be transmitted via the AFTN shall be encapsulated in the text part of the AFTN message format.

2.2 World area forecast system products

2.2.1 Telecommunications for the supply of WAFS products

The telecommunications facilities used for the supply of world area forecast system products shall be the aeronautical fixed service or the public Internet.

2.2.2 Quality requirements for charts

Where world area forecast system products are disseminated in chart form, the quality of the charts received shall be such as to permit reproduction in a sufficiently legible form for flight planning and documentation. Charts received shall be legible over 95 per cent of their area.

2.2.3 Quality requirements for transmissions

Transmissions should be such as to ensure that their interruption shall not exceed 10 minutes during any period of 6 hours.

2.2.4 Heading of bulletins containing WAFS products

Meteorological bulletins containing WAFS products in digital form to be transmitted via aeronautical fixed service or the public Internet shall contain a heading as given in 2.1.3.

3 USE OF AERONAUTICAL MOBILE SERVICE COMMUNICATIONS

3.1 Content and format of meteorological messages

3.1.1 The content and format of reports, forecasts and SIGMET information transmitted to aircraft shall be consistent with the provisions of Chapters 4, 6 and 7 of this Annex.

3.1.2 The content and format of air-reports transmitted by aircraft shall be consistent with the provisions of Chapter 5 of this Annex and the *Procedures for Air Navigation Services*—Air Traffic Management (PANS-ATM, Doc 4444), Appendix 1.

3.2 Content and format of meteorological bulletins

The substance of a meteorological bulletin transmitted via the aeronautical mobile service shall remain unchanged from that contained in the bulletin as originated.

4 USE OF AERONAUTICAL DATA LINK SERVICE — D-VOLMET

- 4.1 Detailed content of meteorological information available for D-VOLMET
- 4.1.1 The aerodromes for which METAR, SPECI and TAF are to be available for uplink to aircraft in flight shall be determined by regional air navigation agreement.
- 4.1.2 The flight information regions for which SIGMET messages are to be available for uplink to aircraft in flight shall be determined by regional air navigation agreement.
- 4.2 Criteria related to information to be available for D-VOLMET
- 4.2.1 The latest available METAR, SPECI and TAF, and valid SIGMET shall be used for uplink to aircraft in flight.
- 4.2.2 TAF included in the D-VOLMET shall be amended as necessary to ensure that a forecast, when made available for uplink to aircraft in flight, reflects the latest opinion of the aerodrome meteorological office.
- 4.2.3 If no SIGMET message is valid for a flight information region, an indication of "NIL SIGMET" shall be included in the D-VOLMET.

4.3 Format of information to be available for D-VOLMET

The content and format of reports, forecasts and SIGMET information included in D-VOLMET shall be consistent with the provisions of Chapters 4, 6 and 7 of this Annex.

5 USE OF AERONAUTICAL BROADCASTING SERVICE — VOLMET BROADCASTS

- 5.1 Detailed content of meteorological information to be included in VOLMET broadcasts
- 5.1.1 The aerodromes for which METAR, SPECI and TAF are to be included in VOLMET broadcasts, the sequence in which they are to be transmitted and the broadcast time shall be determined by regional air navigation agreement.

5.1.2 The flight information regions for which SIGMET messages are to be included in scheduled VOLMET broadcasts shall be determined by regional air navigation agreement. Where this is done, the SIGMET message shall be transmitted at the beginning of the broadcast or of a five-minute time block.

5.2 Criteria related to information to be included in VOLMET broadcasts

- 5.2.1 When a report has not arrived from an aerodrome in time for a broadcast, the latest available report shall be included in the broadcast, together with the time of observation.
- 5.2.2 TAF included in scheduled VOLMET broadcasts shall be amended as necessary to ensure that a forecast, when transmitted, reflects the latest opinion of the aerodrome meteorological office.
- 5.2.3 Where SIGMET messages are included in scheduled VOLMET broadcasts, an indication of "NIL SIGMET" shall be transmitted if no SIGMET message is valid for the flight information regions concerned.

5.3 Format of information to be included in VOLMET broadcasts

- 5.3.1 The content and format of reports, forecasts and SIGMET information included in VOLMET broadcasts shall be consistent with the provisions of Chapters 4, 6 and 7 of this document.
- 5.3.2 VOLMET broadcasts shall use standard radiotelephony phraseologies.

Note.— Guidance on the standard radiotelephony phraseologies to be used in VOLMET broadcasts is given in the Manual on Coordination between Air Traffic Services, Aeronautical Information Services and Aeronautical Meteorological Services (Doc 9377), Appendix 1.

ATTACHMENTS:

ATTACHMENT A: Operationally Desirable Accuracy of Measurement or Observation

Note.— The guidance contained in this table relates to Chapter 2 – Supply, use quality management and interpretation of meteorological information, in particular to 2.2.7, and Chapter 4 — Meteorological observations and reports.

	Operationally desirable accuracy						
Element to be observed	of measurement or observation*						
Mean surface wind	Direction: $\pm 10^{\circ}$						
	Speed: $\pm 0.5 \text{ m/s} (1 \text{ kt}) \text{ up to } 5 \text{ m/s} (10 \text{ kt})$						
	$\pm 10\%$ above 5 m/s (10 kt)						
Variations from the mean surface wind	± 1 m/s (2 kt), in terms of longitudinal						
	and lateral components						
Visibility	\pm 50 m up to 600 m						
	± 10% between 600 m and 1 500 m						
	$\pm 20\%$ above 1 500 m						
Runway visual range	\pm 10 m up to 400 m						
	\pm 25 m between 400 m and 800 m						
	\pm 10% above 800 m						
Cloud amount	± 1 okta						
Cloud height	$\pm 10 \text{ m}$ (33 ft) up to 100 m (330 ft)						
-	$\pm 10\%$ above 100 m (330 ft)						
Air temperature and dew-point temperature	±1°C						
Pressure value (QNH, QFE)	$\pm 0.5 \text{ hPa}$						
* The operationally desirable accuracy is not intended as an operational requirement; it is to be understood as							
a goal that							
has been expressed by the operators.							

Note.— Guidance on the uncertainties of measurement or observation can be found in WMO Publication No. 8 — Guide to Meteorological Instruments and Methods of Observation.

ATTACHMENT B: Operationally Desirable Accuracy of Forecasts

Note 1.— The guidance contained in this table relates to Chapter 2 – Supply, use quality management and interpretation of meteorological information, in particular to 2.2.8 and Chapter 6 — Forecast.

Note 2.— If the accuracy of the forecasts remains within the operationally desirable range shown in the second column, for the percentage of cases indicated in the third column, the effect of forecast errors is not considered serious in comparison with the effects of navigational errors and of other operational uncertainties.

Element to be forecast	Operationally desirable accuracy of forecasts	Minimum percentage of cases within range
TAF		cases within range
Wind direction	$\pm20^\circ$	80% of cases
Wind speed	$\pm 2.5 \text{ m/s} (5 \text{ kt})$	80% of cases
Visibility	$\pm 200 \text{ m up to } 800 \text{ m}$	80% of cases
•	\pm 30% between 800 m and 10 km	
Precipitation	Occurrence or non-occurrence	80% of cases
Cloud amount	One category below 450 m (1 500 ft)	70% of cases
	Occurrence or non-occurrence of BKN or OVC between	
	450 m (1 500 ft) and 3 000 m (10 000 ft)	
Cloud height	± 30 m (100 ft) up to 300 m (1 000 ft)	70% of cases
	\pm 30% between 300 m (1 000 ft) and 3 000 m (10 000 ft)	
Air temperature	± 1°C	70% of cases
TREND FORECAST		
Wind direction	$\pm20^\circ$	90% of cases
Wind speed	$\pm 2.5 \text{ m/s} (5 \text{ kt})$	90% of cases
Visibility	$\pm 200 \text{ m}$ up to 800 m	90% of cases
	\pm 30% between 800 m and 10 km	
Precipitation	Occurrence or non-occurrence	90% of cases
Cloud amount	One category below 450 m (1 500 ft)	90% of cases
	Occurrence or non-occurrence of BKN or OVC between	
	450 m (1 500 ft) and 3 000 m (10 000 ft)	
Cloud height	± 30 m (100 ft) up to 300 m (1 000 ft)	90% of cases
	± 30% between 300 m (1 000 ft) and 3 000 m (10 000 ft)	

Element to be forecast	Operationally desirable	Minimum percentage		
	accuracy of forecasts	of		
		cases within range		
FORECAST FOR TAK	E-OFF			
Wind direction	$\pm20^\circ$	90% of cases		
Wind speed	± 2.5 m/s (5 kt) up to 12.5 m/s (25 kt)	90% of cases		
Air temperature	±1°C	90% of cases		
Pressure value (QNH)	$\pm 1 \text{ hPa}$	90% of cases		
AREA, FLIGHT AND	ROUTE FORECASTS			
Upper-air temperature	± 2 °C (Mean for 900 km (500 NM)	90% of cases		
Relative humidity	$\pm20\%$	90% of cases		
Upper wind	$\pm 5 \text{ m/s} (10 \text{ kt})$	90% of cases		
	(Modulus of vector difference for 900 km (500 NM)			
Significant en-route	Occurrence or non-occurrence	80% of cases		
weather phenomena	Location: $\pm 100 \text{ km } (60 \text{ NM})$	70% of cases		
and cloud	Vertical extent: $\pm 300 \text{ m} (1\ 000 \text{ ft})$	70% of cases		
	Flight level of tropopause: ± 300 m (1 000 ft)	80% of cases		
	Max wind level: ± 300 m (1 000 ft)	80% of cases		

ATTACHMENT C: Selected Criteria Applicable to Aerodrome Reports

(The guidance in this table relates to Chapter 4 and Appendix 3.)

									Runway vi					Cloud						
		Su	rface wind			Visibility (VIS	·)	A 	B -{ (Time.	TIME,			Amo	ount		Type²	Temperature	(Q	ssure NH, FE)	Supplementary information
		ctional varia		Speed variations ³		ctional variati			Past ter			Layers	reported if	coverage		-7/				
Specifications		speed	_			Minimu	im VIS iling VIS VIS		- R 5(АВ) [- 1 R _{5(BC)}										
Specifications	< 1.5 m/s (3 kt)		≥ 180°	Exceeding the mean speed by ≥ 5 m/s (10 kt)	General rule	VIS < 1 500 m or < 0.5 × prevailing VIS	fluctuating and prevailing VIS cannot	t	: 100 m	□ 100 m		Lowest layer	Next layer >	Next higher layer >	CB ² or TCU	Identification		Parameters reported	Updated if changes > agreed magnitude	Parameter to be included
Local routine and special report	2/10 7 min VRB +2 Extreme Conditions	2/10 7 min 7 Mean +2 Extreme Conditions ⁸	2 min VRB (no Extremes) ⁸	Minimum and Maximum speed	1 min VIS along the Runway(s)	N/A	N/A	1 min		N/A ⁹	No general	Always	2/8	4/8	Always	CB TCU		QNH QFE ¹⁰	Yes	All ¹¹
	10 min	10 min mean + 2	10 min	10 min 8	10 min	Prevailing VIS and minimum			o tendency served ("N")	Upward ("U") or downward ("D")	criteria applicable to all the WX phenomena (for specific criteria, see									Recent WX of operational significance and wind
METAR/ SPECI	VRB (no extremes)	extreme directions	VRB (no extremes)	Maximum speed ⁸	Prevailing VIS	VIS + direction	Minimum VIS	No ten	ndency ble, the ncy is to be		Appendix 3, 4.4.2)	Always	2/8	4/8	Always	CB TCU	No criteria	QNH	No	shear ¹²
Relevant reporting scales for all messages	ro ne	ction in three bunded off to arest 10 deg es 1 – 4 dowr 5 – 9 up)	the rees		<i>lf</i> VIS < 800 m 800 m ≤□VIS 5 000 m ≤□V VIS ≥ 10 km	: 50 6 < 5 000 m : IS < 10 km : : No 10 co	100 m	RVR < 400 m 800 m	400 m ≤ RVR ≤ 800	Step applicable : 25 m 0 m : 50 m 000 m : 100 m ¹³	N/A	If Base ≤ 3 ((Reference elevation 14 for offshor	e level: Aei ⁴ or mean s	rodrome sea level	Step app.		Rounded off to whole degrees: up for decimal 5	rounding	le hPa ¹⁵ g down for als 1 – 9	N/A

¹. Let R $_{5(AB)}$ = 5-minute mean runway visual range value during period AB and R $_{5(BC)}$ = 5-minute mean runway visual range value during period BC. ². CB (cumulonimbus) and TCU (towering cumulus = cumulus congestus of great vertical extent) if not already indicated as one of the other layers. ANNEX 3

Notes.-

- 1. Considered for the past 10 minutes (exception: if the 10-minute period includes a marked discontinuity (i.e. runway visual range changes or passes 175, 300, 550 or 800 m, lasting ≥ 2 minutes), only data after the discontinuity to be used). A simple diagrammatic convention is used to illustrate those parts of the 10-minute period prior to the observation relevant to runway visual range criteria, i.e. AB, BC and AC.
- 2. Layer composed of CB and TCU with a common base should be reported as "CB".
- 3. Considered for the past 10 minutes (exception: if the 10-minute period includes a marked discontinuity (i.e. the direction changes ≥ 30° with a speed ≥ 5 m/s or the speed changes ≥ 5 m/s lasting ≥ 2 minutes), only data after the discontinuity to be used).
- 4. If several directions, the most operationally significant direction used.
- 5. Let R 5(AB)= 5-minute mean runway visual range value during period AB and R 5(BC) = 5-minute mean runway visual range value during period BC.
- 6. CB (cumulonimbus) and TCU (towering cumulus = cumulus congestus of great vertical extent) if not already indicated as one of the other layers.
- 7. Time averaging, for mean values and, if applicable, referring period for extreme values, indicated in the upper left-hand corner.
- 8. According to the WMO *Manual on Codes* (WMO-No. 306), Volume I.1, Part A Alphanumeric Codes, paragraph 15.5.5, "it is recommended that the wind measuring systems should be such that peak gusts should represent a three-second average".

- 9. N/A = not applicable.
- 10. QFE is to be included if required. Reference elevation for QFE should be aerodrome elevation except for precision approach runways, and non-precision approach runways with threshold ≥ 2 m (7 ft) below or above aerodrome elevation, where the reference level should be the relevant threshold elevation.
- 11. As listed in Appendix 3, 4.8.
- 12. Also sea-surface temperature, and state of the sea or the significant wave height from offshore structures in accordance with regional air navigation agreement.
- 13. Report if RVR and/or VIS < 1500 m, limits for assessments 50 and 2000 m.
- 14. For landing at aerodromes with precision approach runways and with the threshold elevation ≥ 15 m below the aerodrome elevation, the threshold elevation to be used as a reference.
- 15. Measured in 0.1 hPa.

ATTACHMENT D: Conversion of Instrumented Readings into Runway Visual Range and Visibility

(See Appendix 3, 4.3.5 of MOS-MET(IAN) Volume II.)

The conversion of instrumented readings into runway visual range and visibility is based on Koschmieder's Law or Allard's Law, depending on whether the pilot can be expected to obtain main visual guidance from the runway and its markings or from the runway lights. In the interest of standardization in runway visual range assessments, this Attachment provides guidance on the use and application of the main conversion factors to be used in these computations.

In Koschmieder's Law one of the factors to be taken into account is the pilot contrast threshold. The agreed constant to be used for this is 0.05 (dimensionless).

In Allard's Law the corresponding factor is the illumination threshold. This is not a constant, but a continuous function dependent on the background luminance. The agreed relationship to be used in instrumented systems with continuous adjustment of the illumination threshold by a background luminance sensor is shown by the curve in Figure D-1. The use of a continuous function which approximates the step function such as displayed in Figure D-1 is preferred, due to its higher accuracy, to the stepped relationship described in paragraph 4.

In instrumented systems without continuous adjustment of the illumination threshold, the use of four equally spaced illumination threshold values with agreed corresponding back-ground luminance ranges is convenient but will reduce accuracy. The four values are shown in Figure D-1 in the form of a step function; they are tabulated in Table D-1 for greater clarity.

Note 1.— Information and guidance material on the runway lights to be used for assessment of runway visual range are contained in the Manual of Runway Visual Range Observing and Reporting Practices (Doc 9328).

Note 2.— In accordance with the definition of visibility for aeronautical purposes, the intensity of lights to be used for the assessment of visibility is in the vicinity of 1 000 cd.

5.4 Table D-1. Illumination threshold steps

	Illumination threshold	Background luminance
Condition	(lx)	(cd/m^2)
Night	8×10^{-7}	≤ 50
Intermediate	10 ⁻⁵	51 – 999
Normal day	10 ⁻⁴	1000 - 12000
Bright day (sunlit fog)	10 ⁻³	> 12000

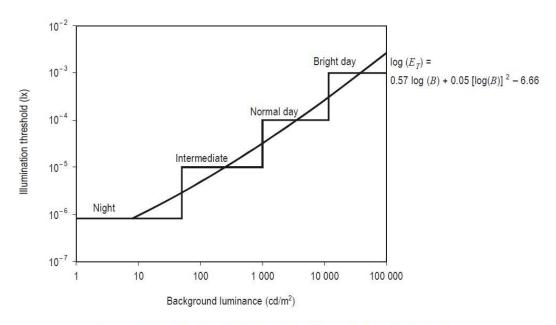


Figure D-1. Relationship between the illumination threshold $E_T({\rm lx})$ and background luminance $B({\rm cd/m}^2)$

ATTACHMENT E: Reference Documents

5.5 Table E-1. ICAO and WMO Documents

NAME	Document number
Asia Pacific Air Navigation Plan	Doc 9673
Human Factors Training Manual	Doc 9683
ICAO Abbreviations and Codes (PANS-ABC)	Doc 8400
Manual of Air Traffic Services Data Link Applications	Doc 9694
Manual of Automatic Meteorological Observing Systems at Aerodromes	Doc 9837
Manual of Runway Visual Range Observing and Reporting	Doc 9328
Practices Manual on Aeronautical Meteorological Practice	Doc 8896
Manual on Coordination between Air Traffic Services, Aeronautical Information Services and Aeronautical Meteorological Services	Doc 9377
Manual on Low-level Wind Shear	Doc 9817
Manual on the Global Telecommunication System.	WMO Publication No. 386
PANS-ATM	Doc 4444
Asia Pacific Air Navigation Plan	Doc 9673